# **The Cornerstone Project**

## 97-101 NEWBURY ST. **BACK BAY ARCHITECTURAL COMMISSION**

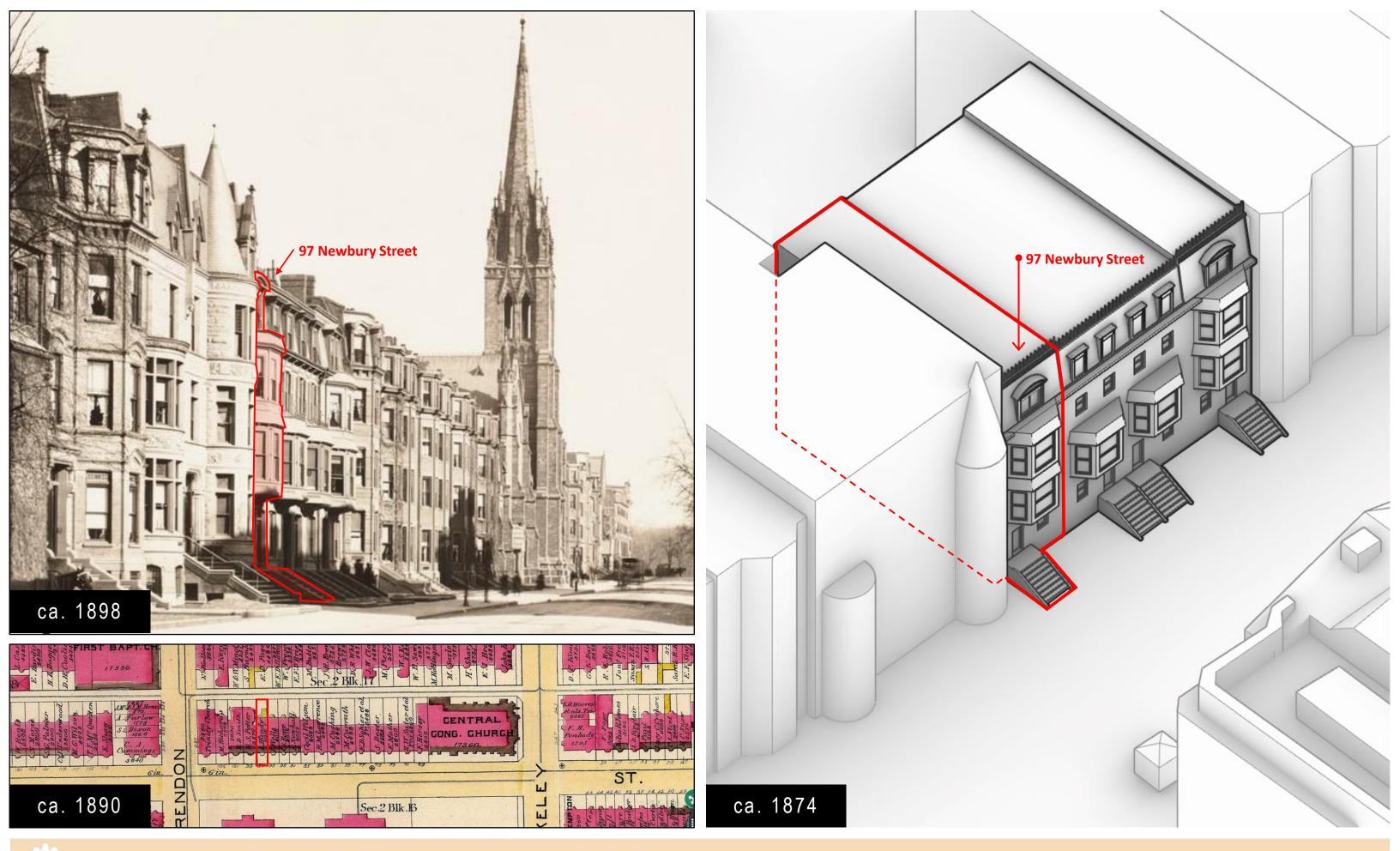


07 / 13 / 2022

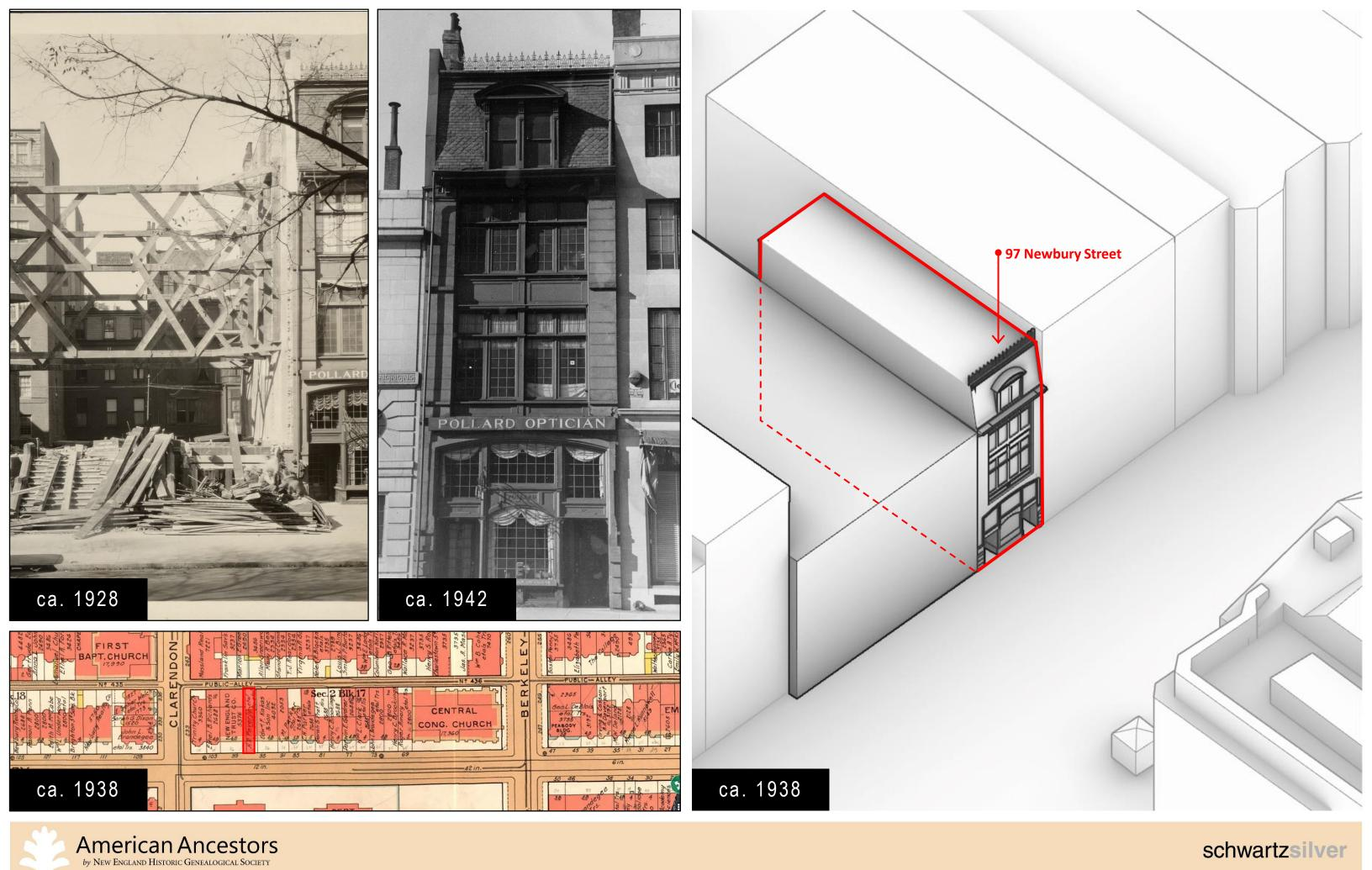


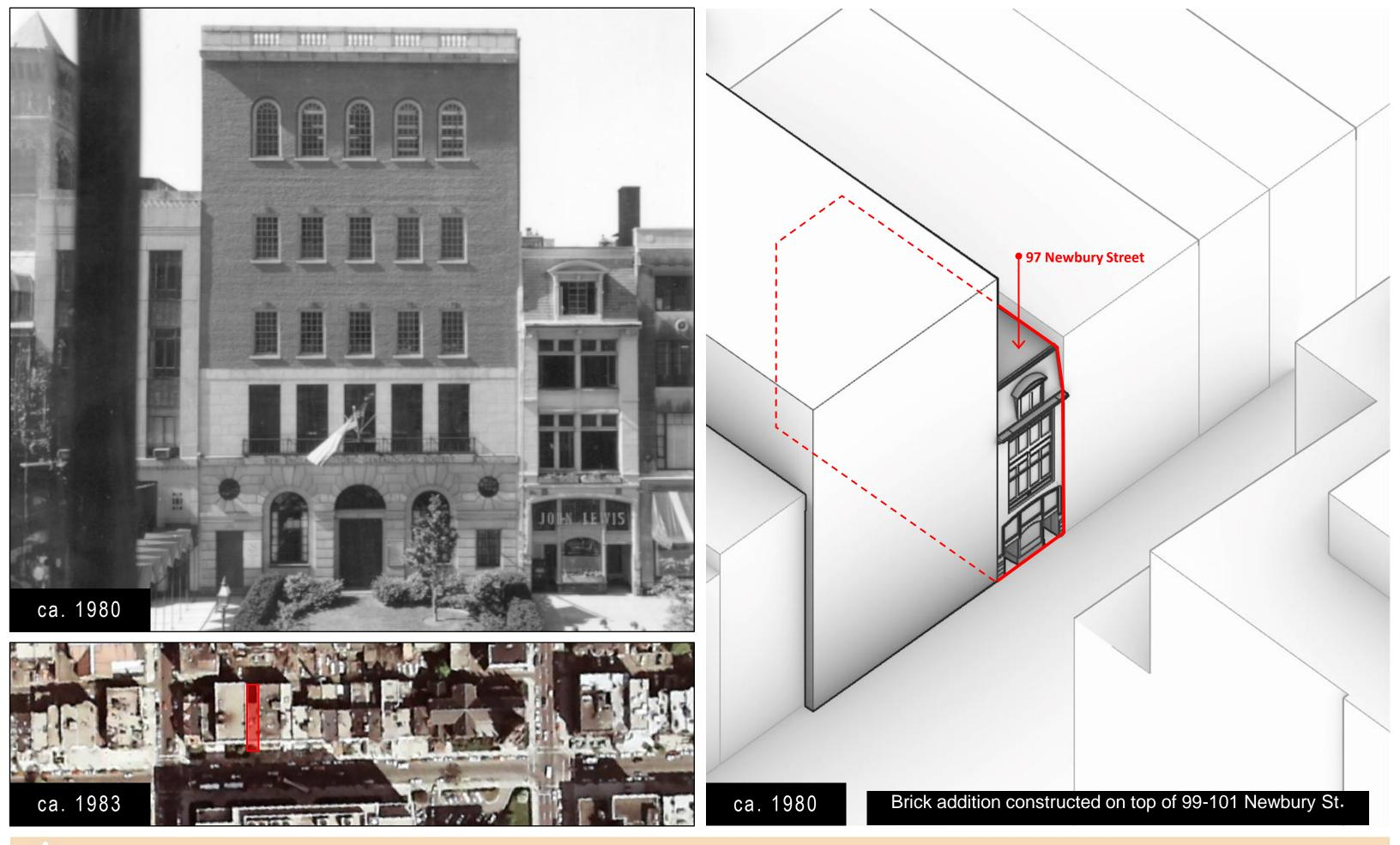


## **BUILDING HISTORY**



American Ancestors by New England Historic Genealogical Society





American Ancestors by New England Historic Genealogical Society



Elements of the original façade that presently exist









Newbury Street





Existing Condition: Rear Masonry





Existing Condition: Rear Masonry and Windows





Existing Condition: Rear Windows



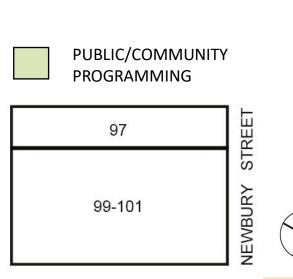


Existing Condition: Alley

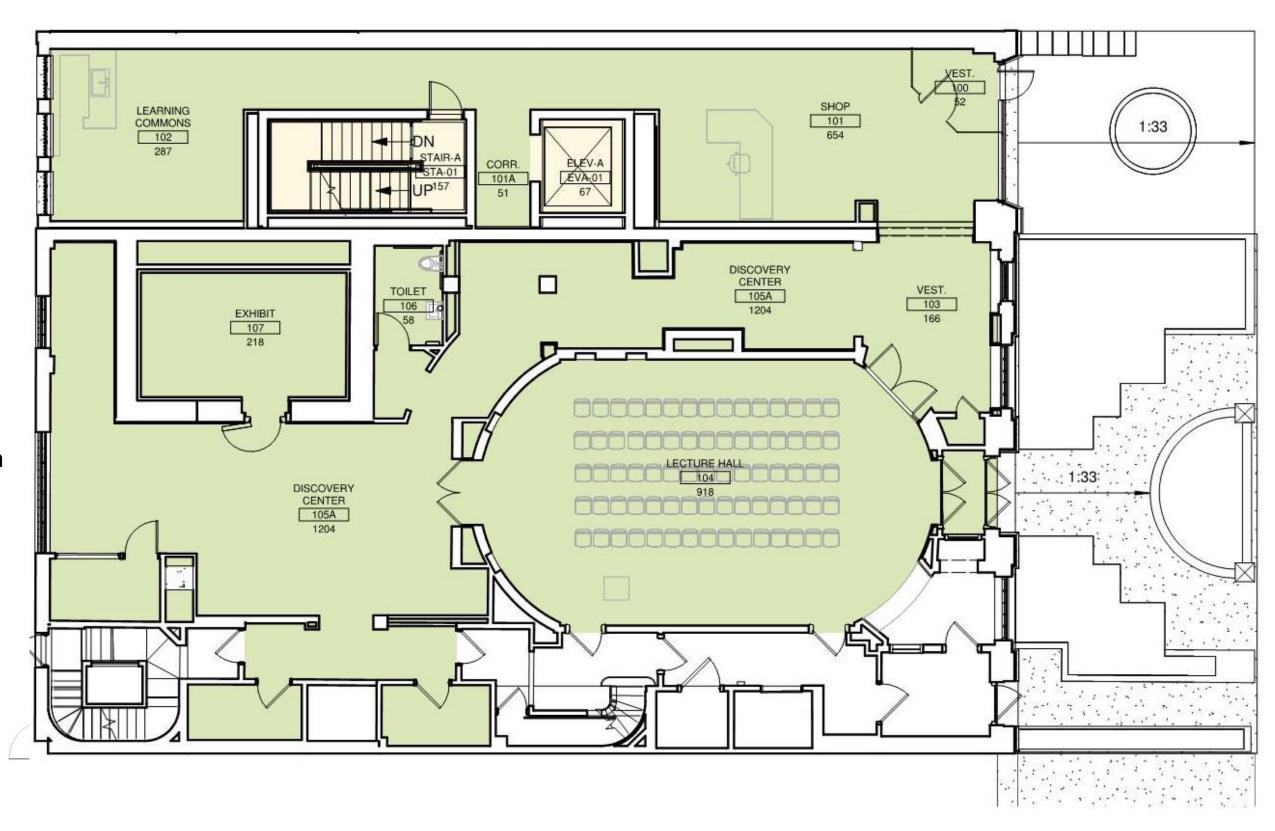




- Increase Education Programs
- Provide Accessible Elevator
- Provide New Egress Stair
- Provide New Sprinkler System



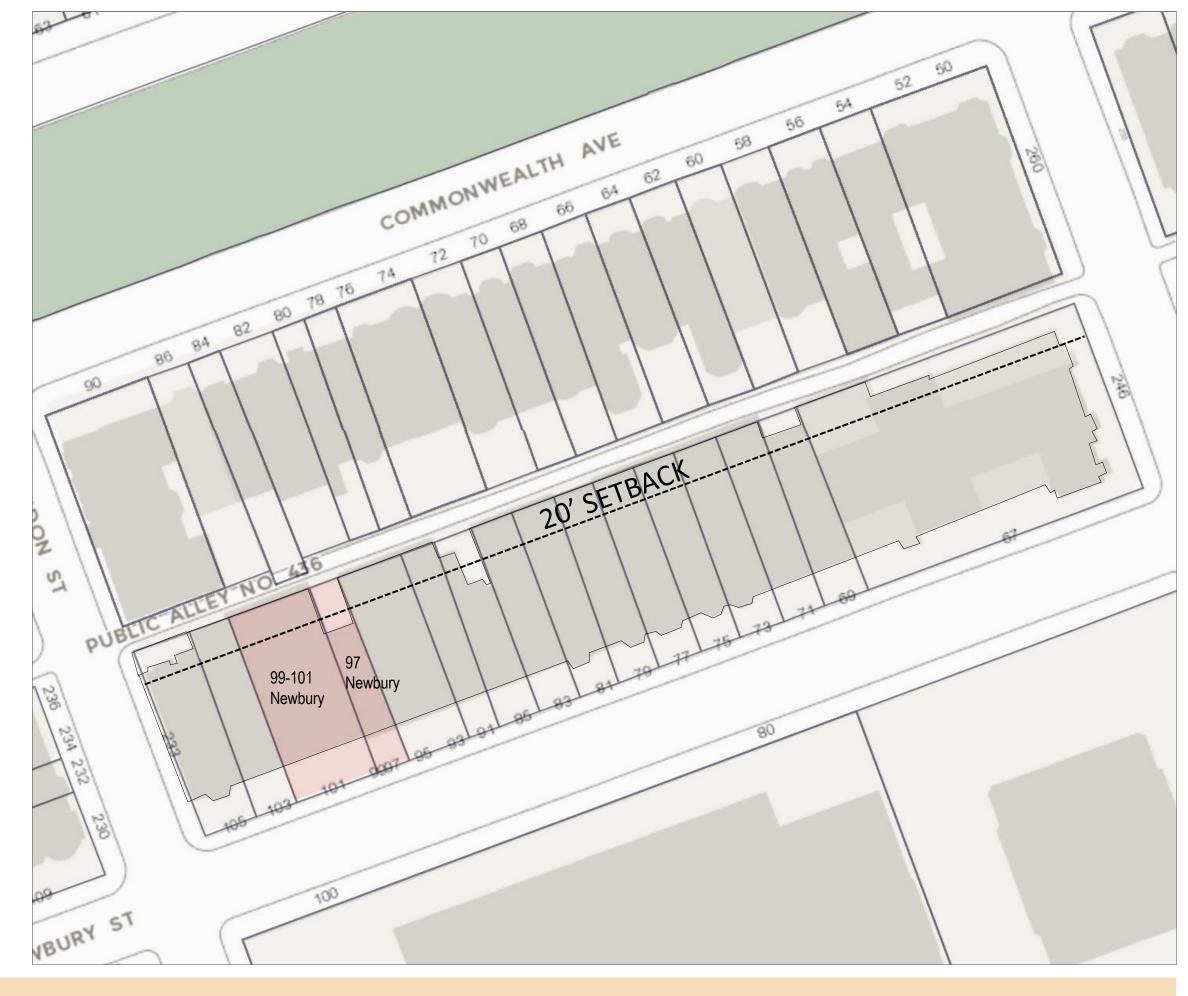




First Floor Plan

### Zoning Variances

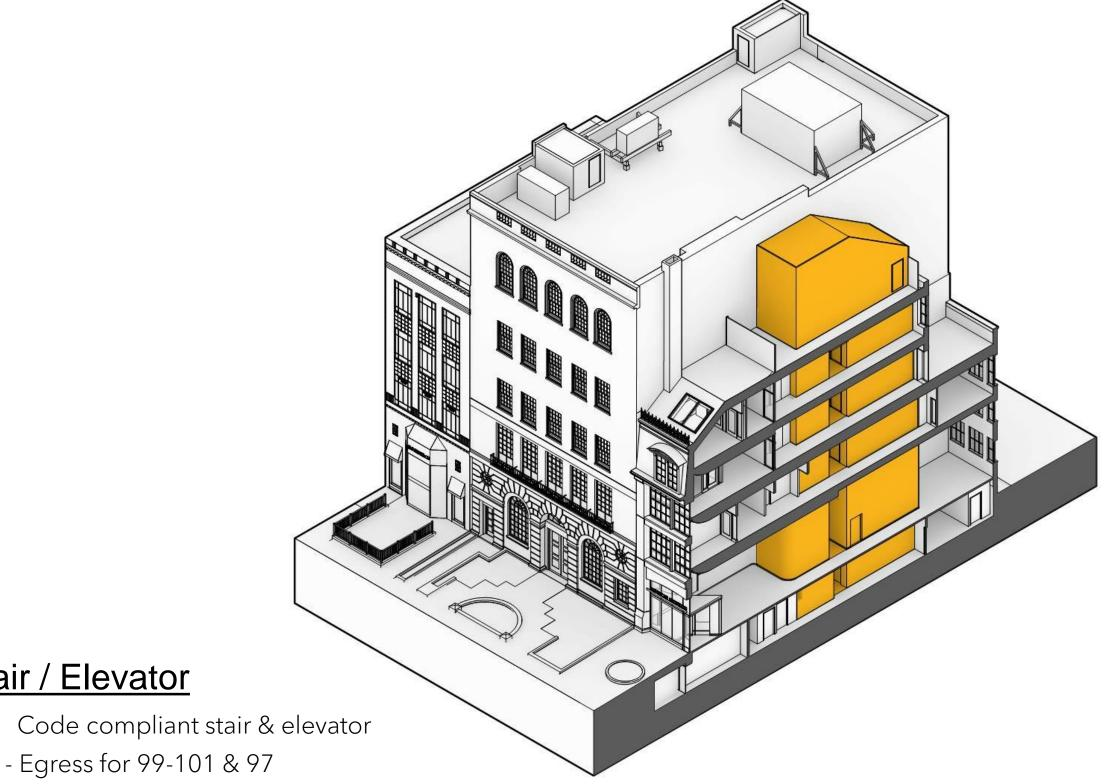
- Increase to the FAR
- Rear Yard Setback





**Zoning Variances** 

### **Code Compliant Stair and Elevator**

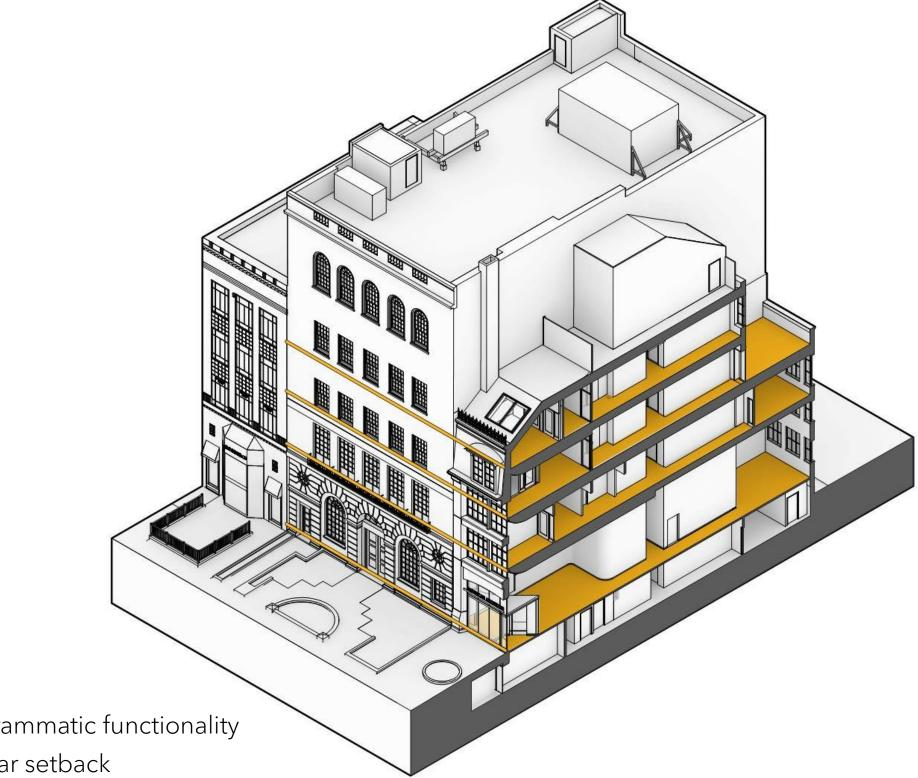


- 360 SF / floor, or total approx. 1,800 SF



Stair / Elevator

### **Code Compliant Floors and Floor Alignment**

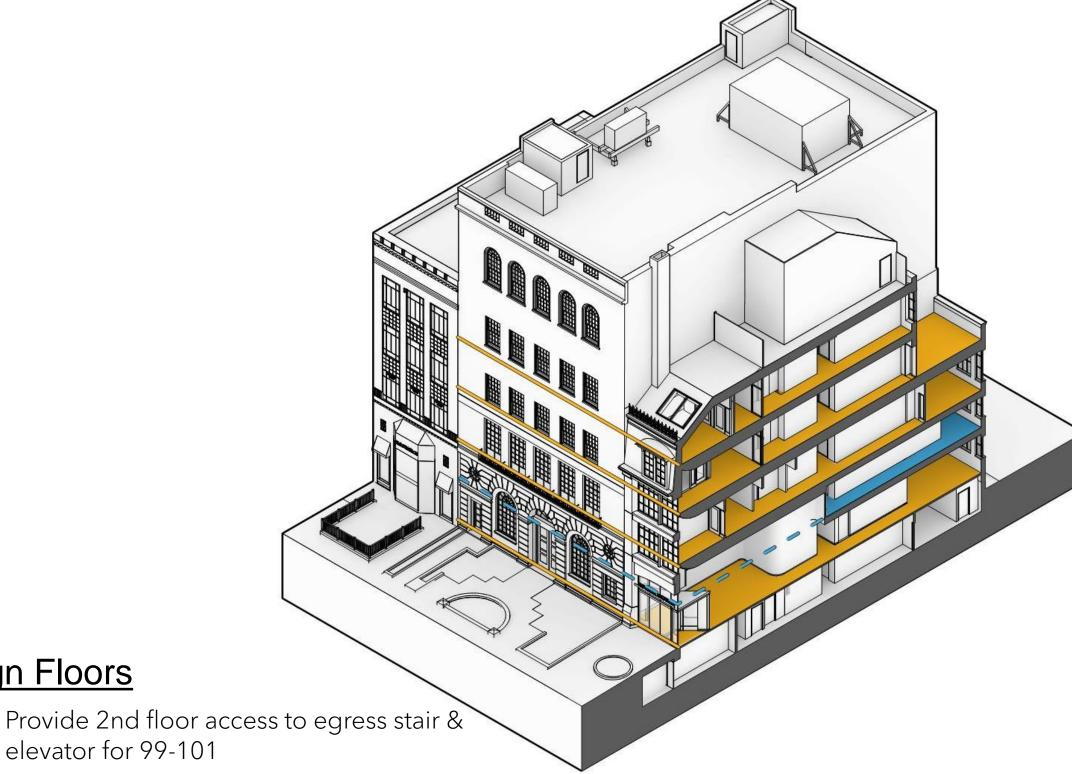


### Align Floors

- Maintain programmatic functionality
- Two-story at rear setback



### **Code Compliant Floors and Floor Alignment**



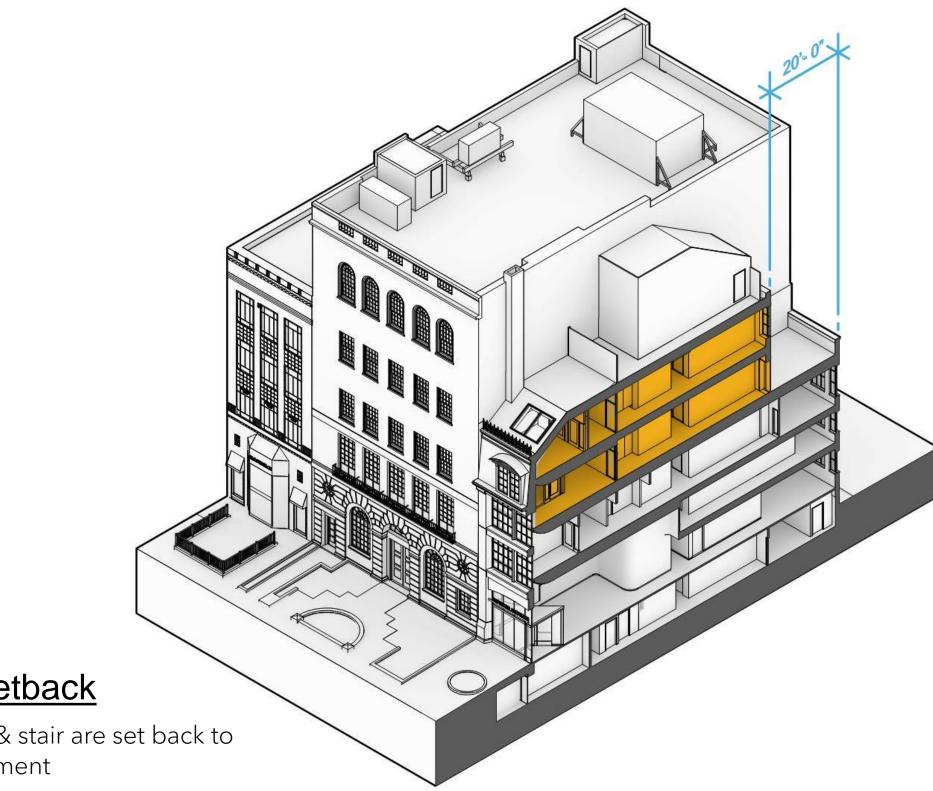
- Split first floor double-height space w/ • mezzanine at Alley
- Mezzanine = 540 SF

elevator for 99-101

**American Ancestors** by New England Historic Genealogical Society

Align Floors

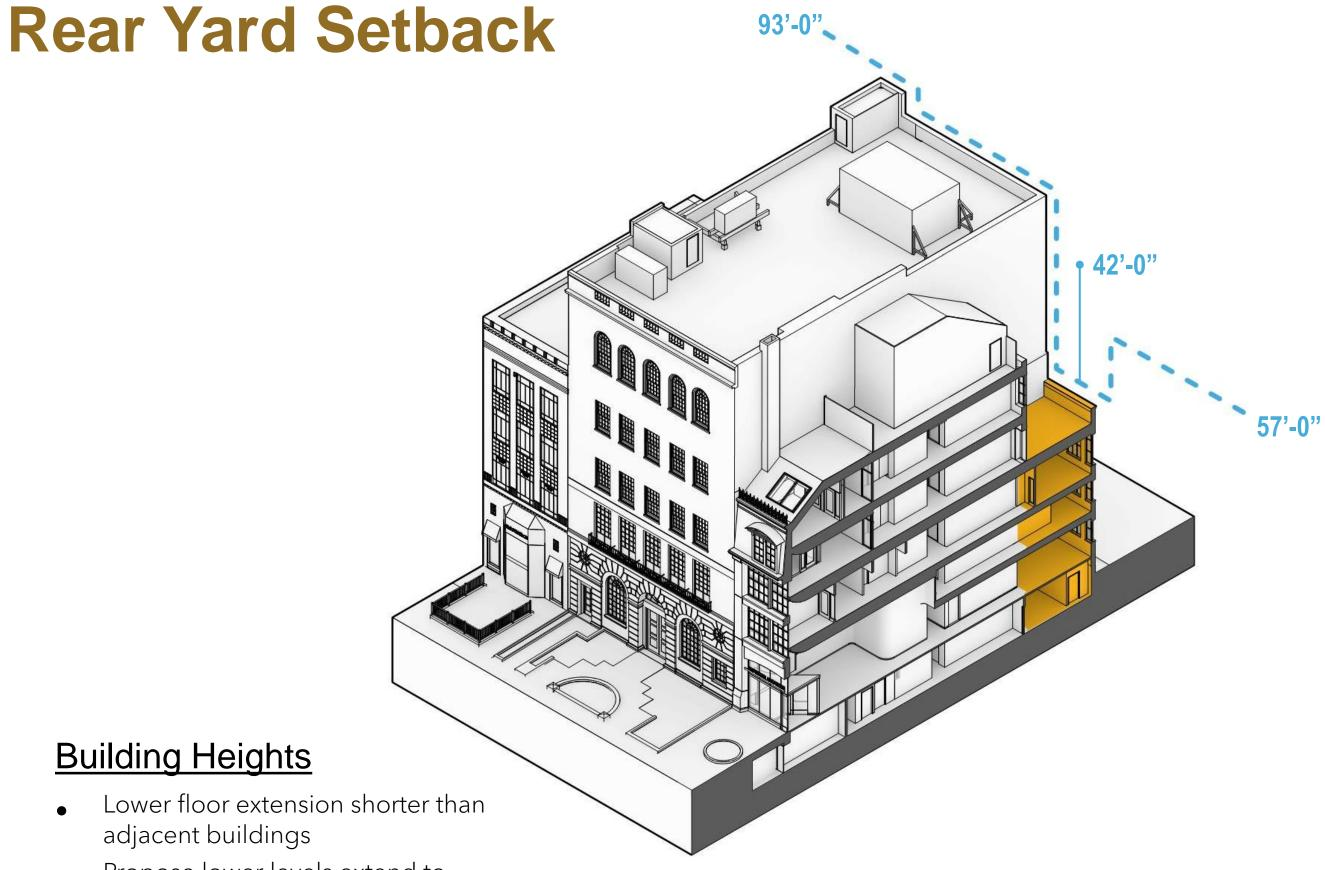
### **Rear Yard Setback**



### Rear Yard Setback

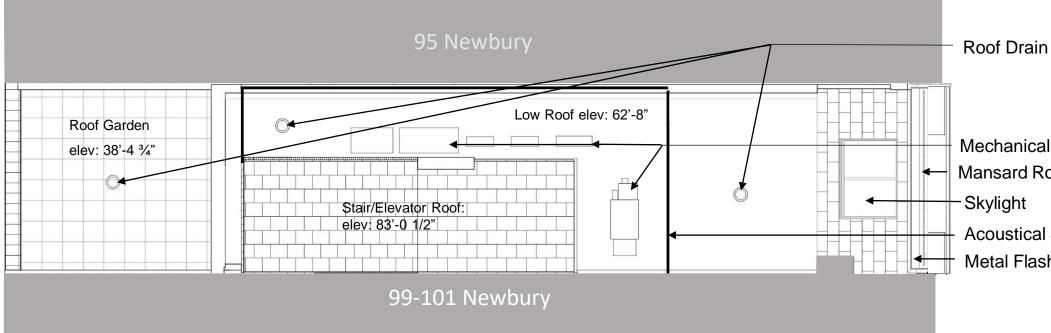
Upper floors & stair are set back to • meet requirement



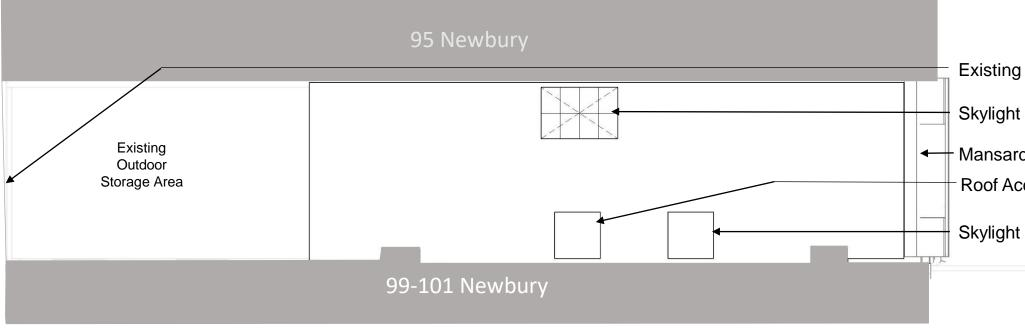


• Propose lower levels extend to Public Alley to align with adjacent structures





#### 97 Newbury St Roof Plan Proposed



#### 97 Newbury St Roof Plan Existing

#### Mechanical Equipment

Mechanical Equipment on 97 Roof ~ 6'-0" tall, • located inside 7'-0" acoustical screen




**Roof Plan** 

Mechanical Equipment Mansard Roof + Dormer **Acoustical Screen** Metal Flashed Cornice Below

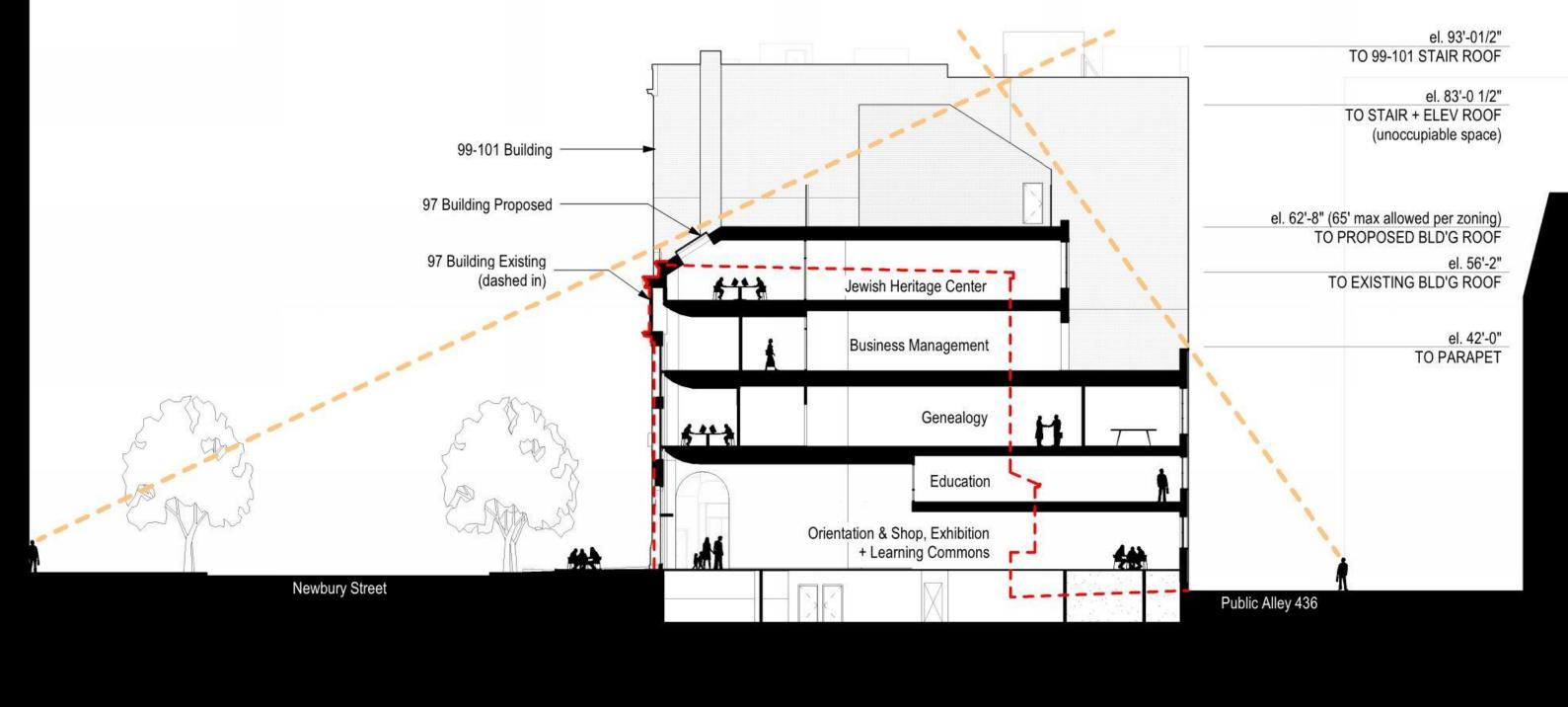
**Existing Wood Gate** 

Mansard Roof + Dormer

Roof Access Hatch



#### **Acoustical Screen**





Sightline Building Section





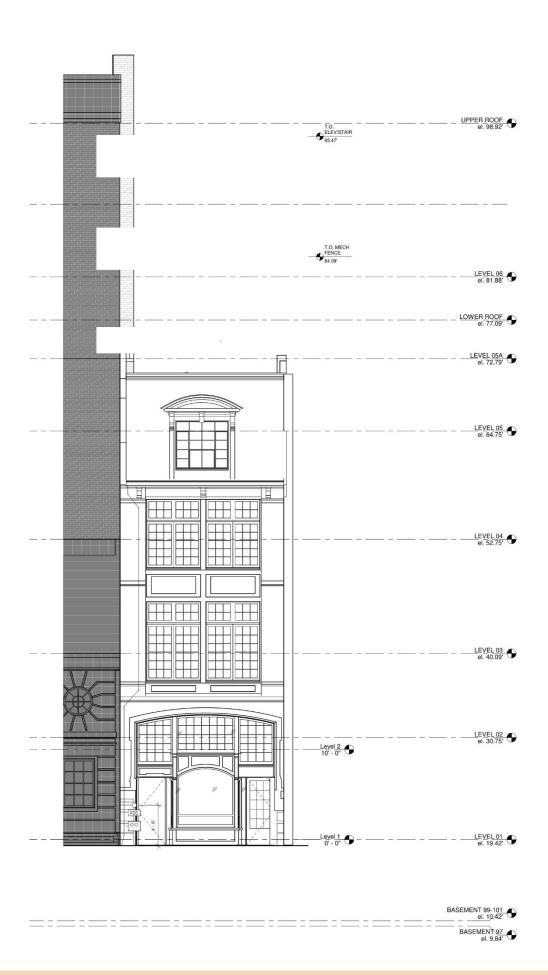
Line of Sight





Line of Site - Clarendon Street





**Proposed and Existing South Elevations** 







**Current Proposal** 



#### Newbury Street View

Previous Proposed – 08/21



**Current Proposal** 



Newbury Street View

Existing




American Ancestors by New England Historic Genealogical Society

Newbury Street View





Newbury Street View



#### American Ancestors by New England Historic Genealogical Society

#### **Newbury Street View**





Newbury Street View





Newbury Street View








Public Alley Existing Photos




#### American Ancestors by New England Historic Genealogical Society

Proposed and Existing North Elevations









Public Alley View View from alley level



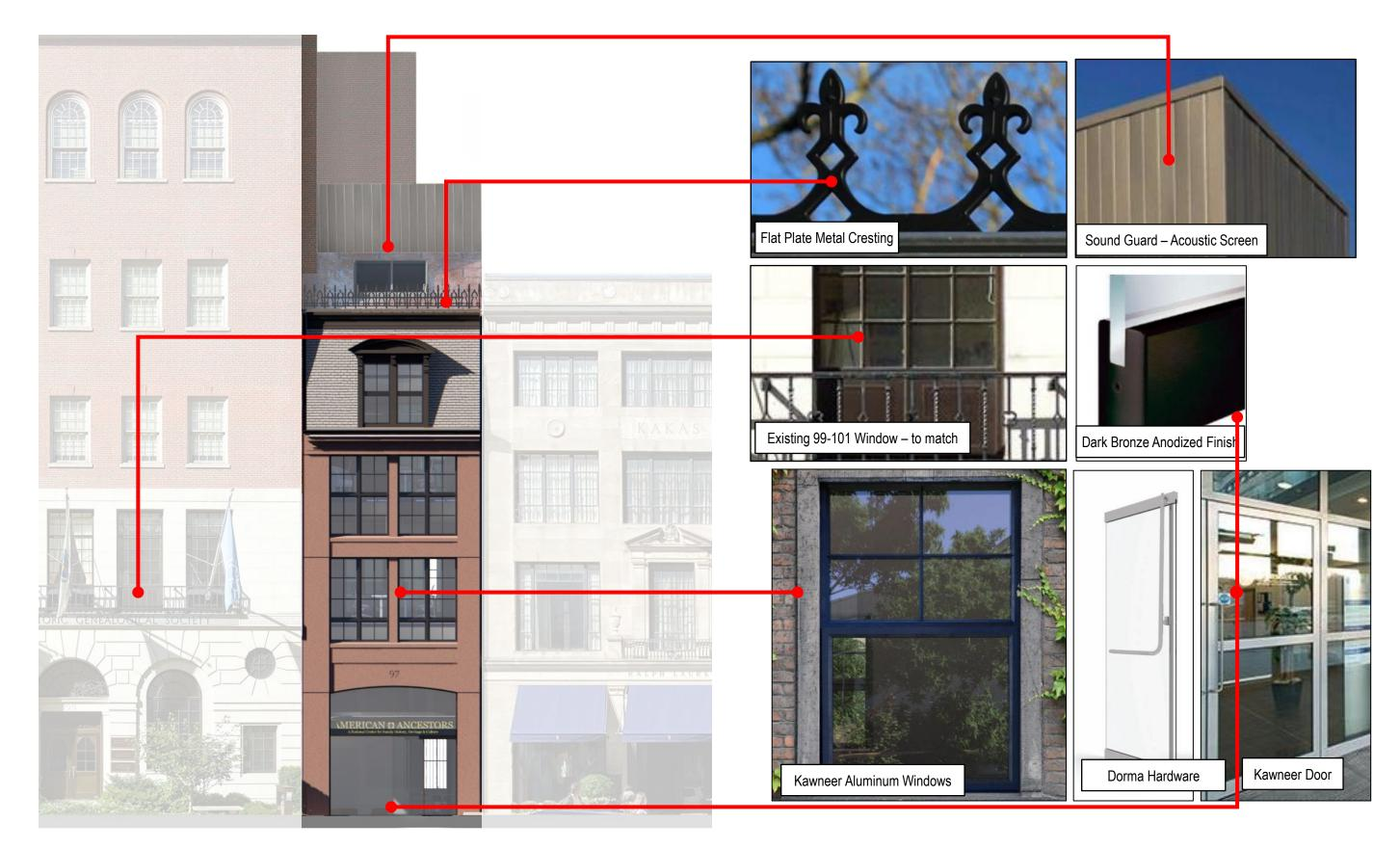


**Current Proposal** 



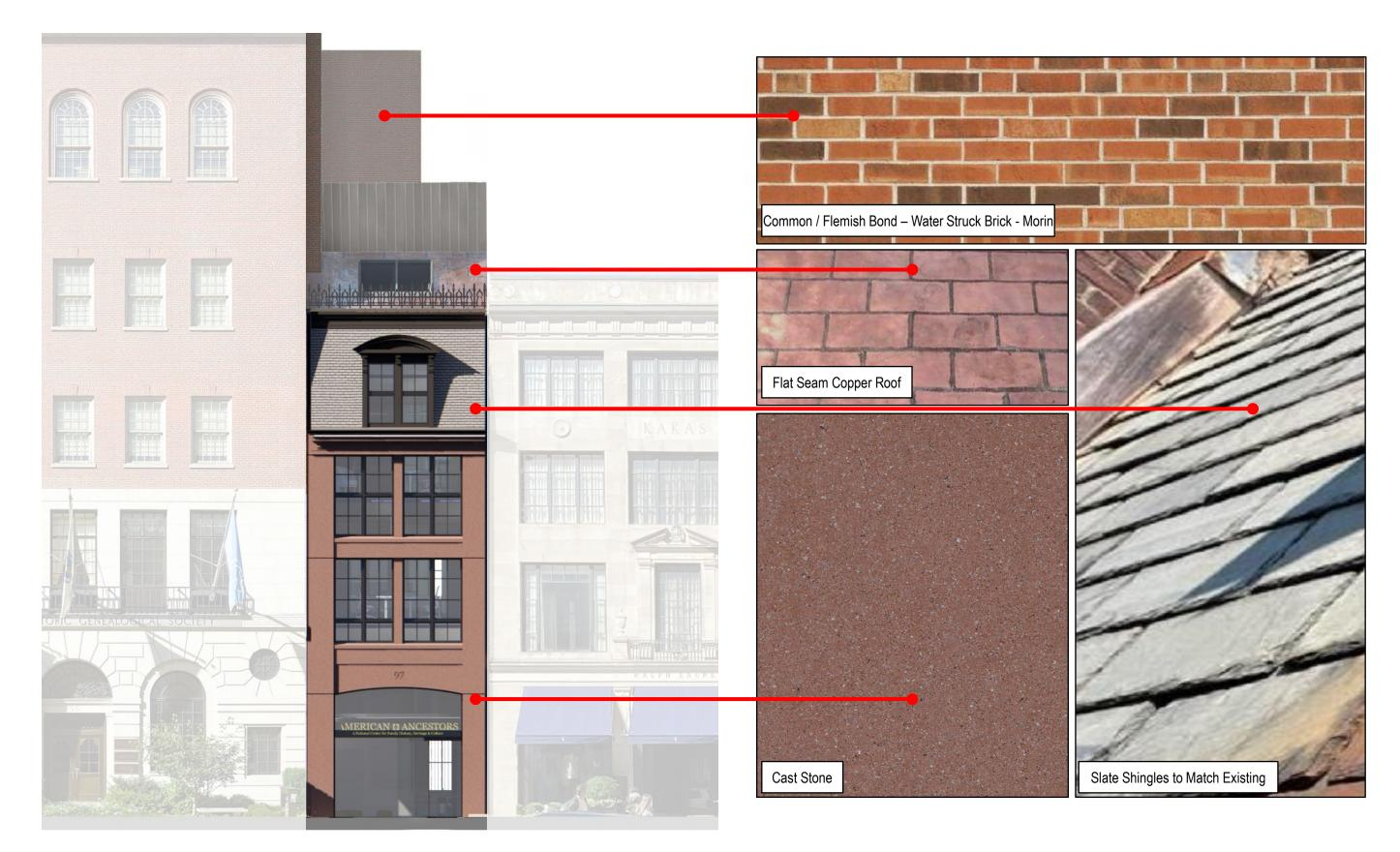






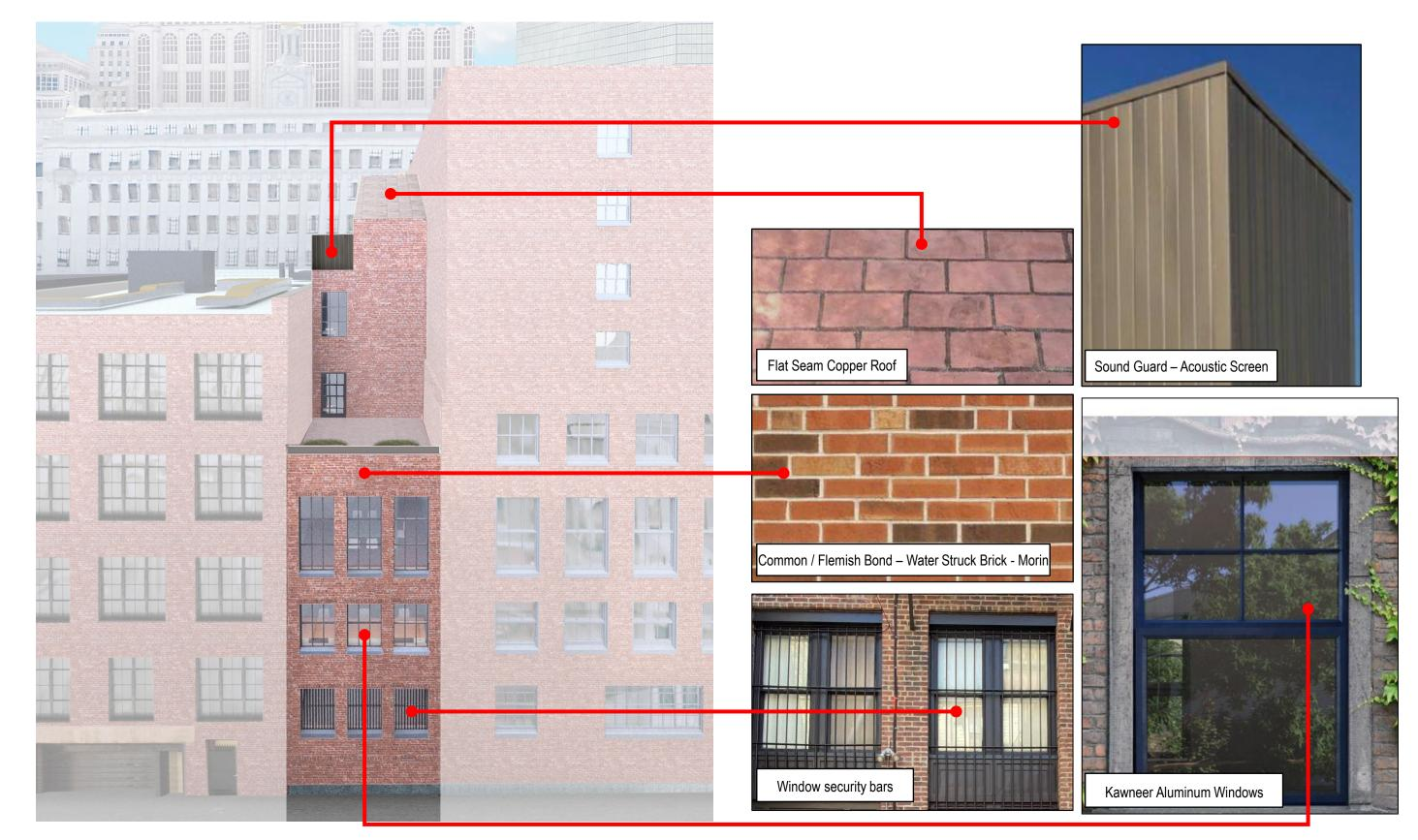
### Newbury Street Materials






### Newbury Street Materials

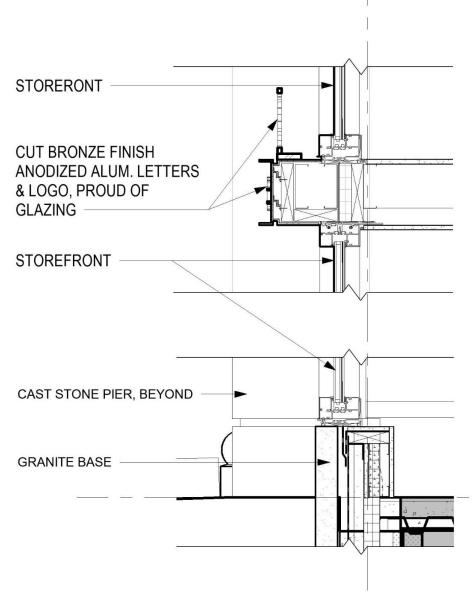




Public Alley Materials







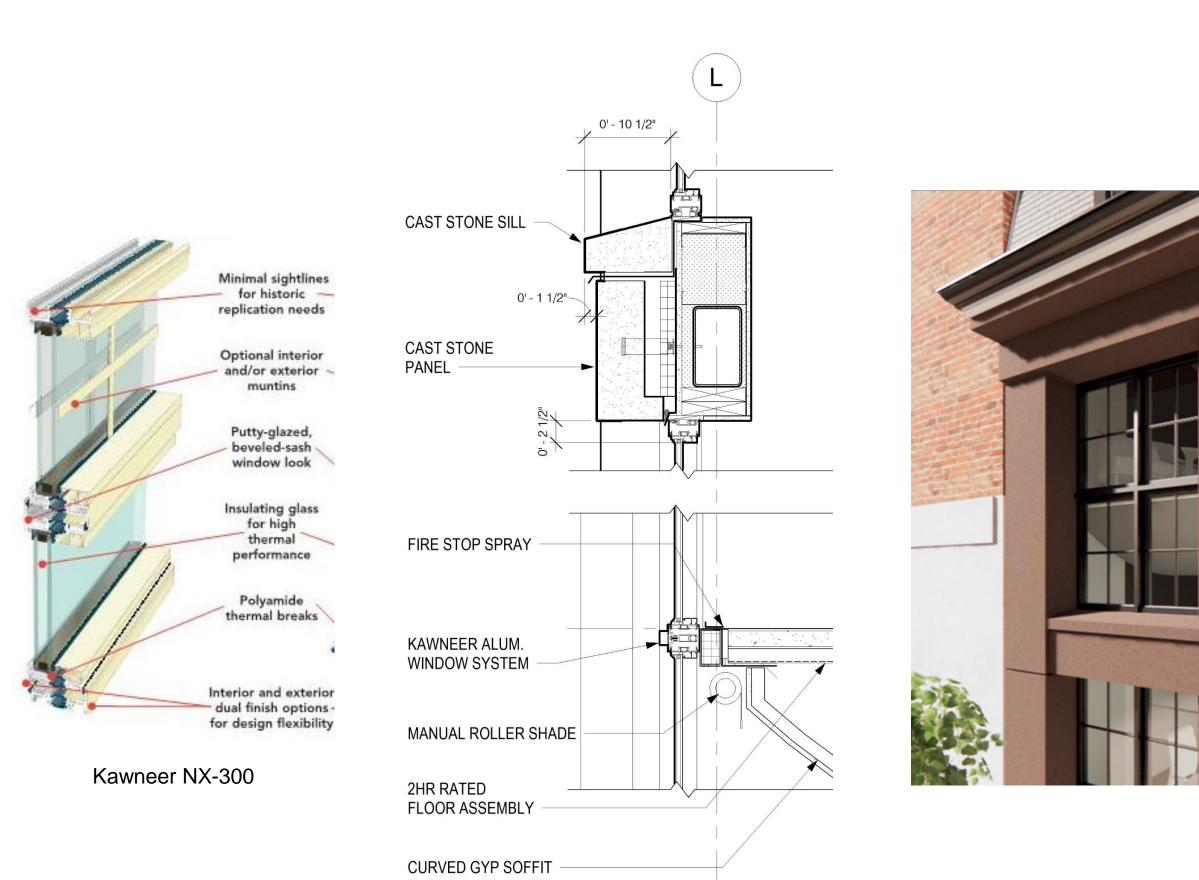
L



2 WALL SECTION - SOUTH FACADE - STOREFRONT ENTRY DETAIL 1" = 1'-0"



**Proposed Details** 



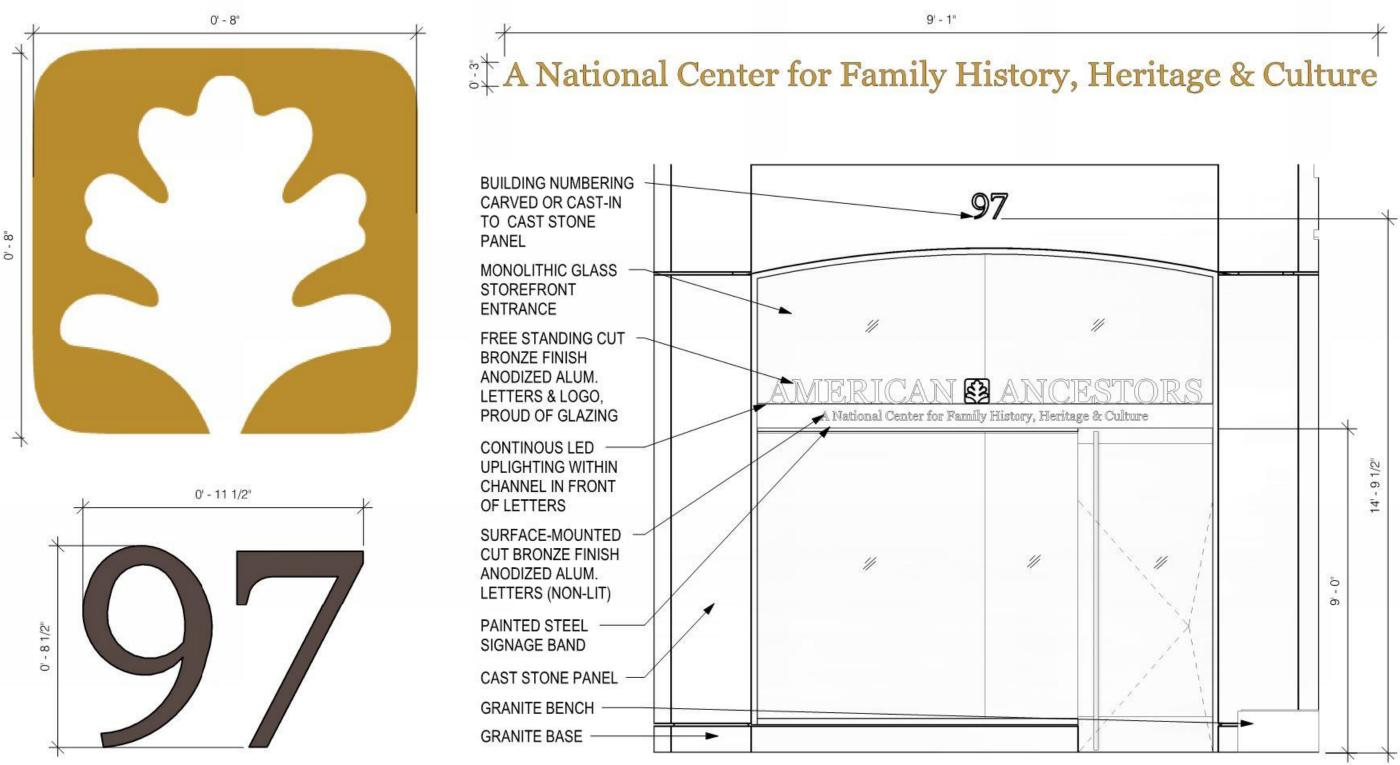
 $\bigcirc \underbrace{\text{WALL SECTION - SOUTH FACADE - UPPER WINDOW DETAIL}}_{1" = 1'-0"}$ 



### **Proposed Details**



AMERICAN EJ ANCESTORS





**Proposed Signage** 







Newbury Street View










## **APPENDIX**

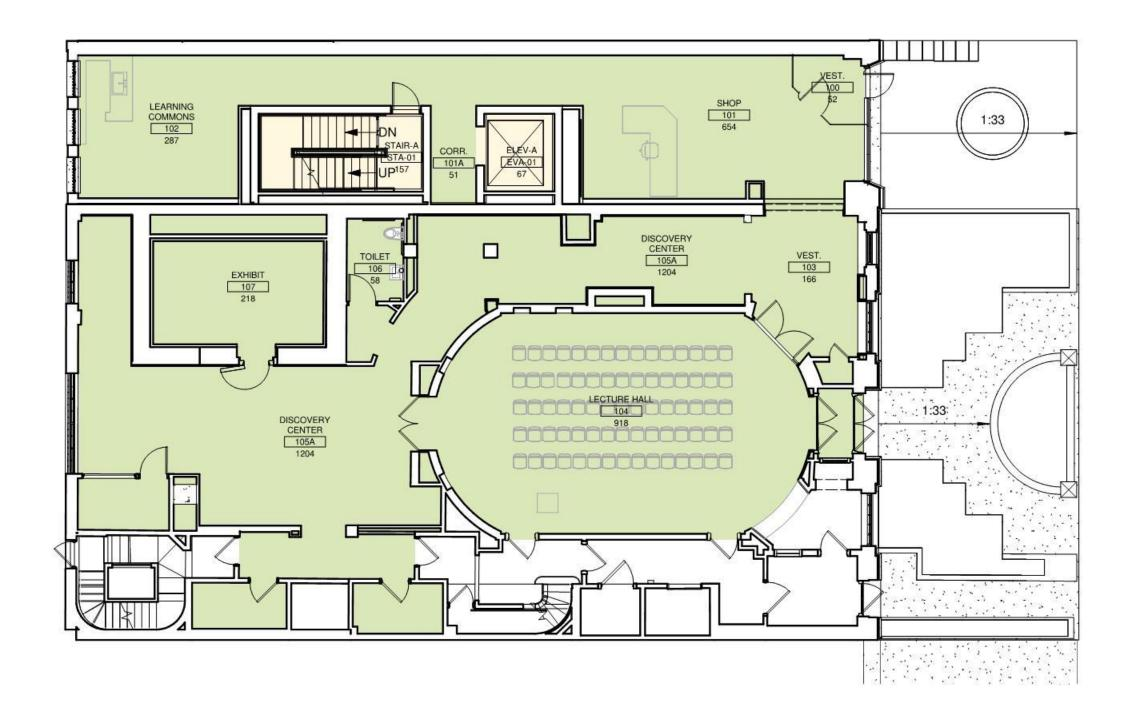




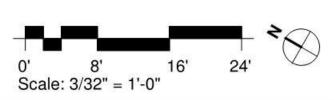
Newbury Elevation




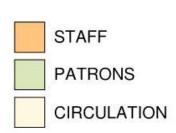
# **FLOOR PLANS**

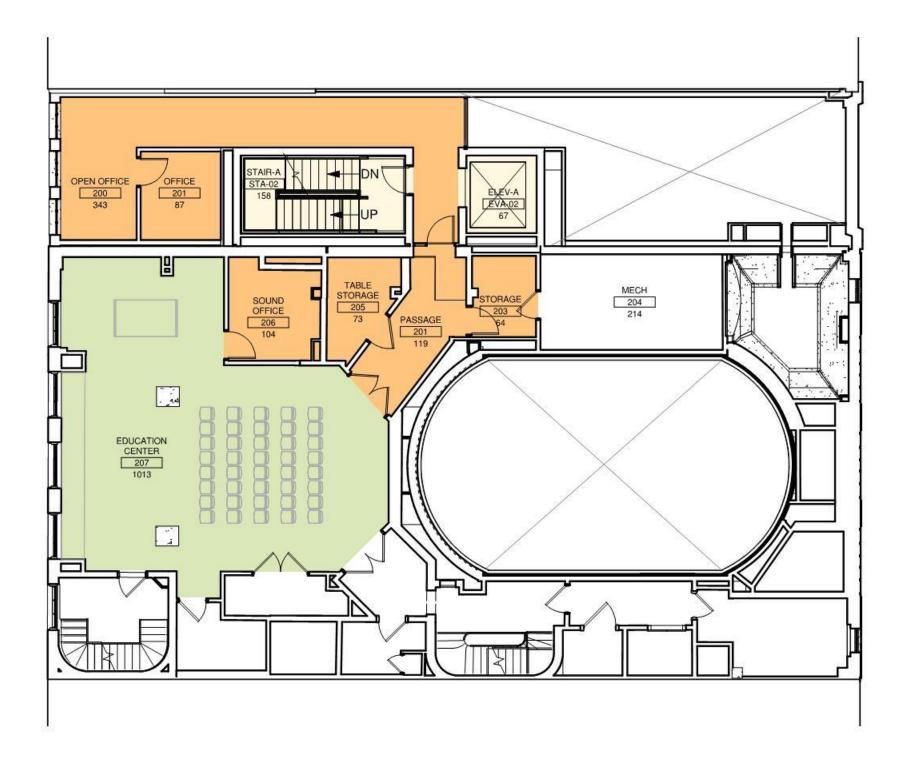




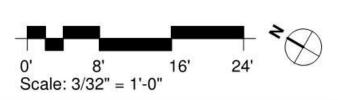





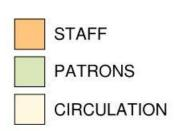


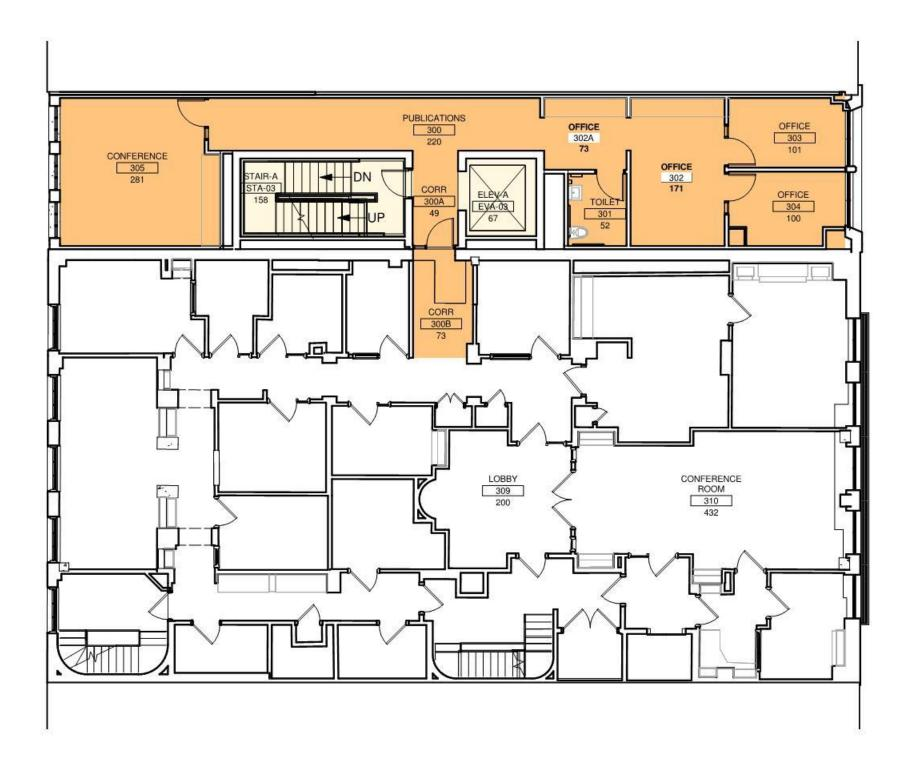




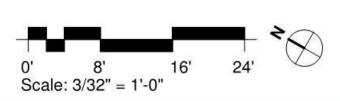





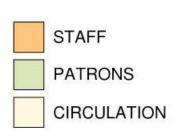


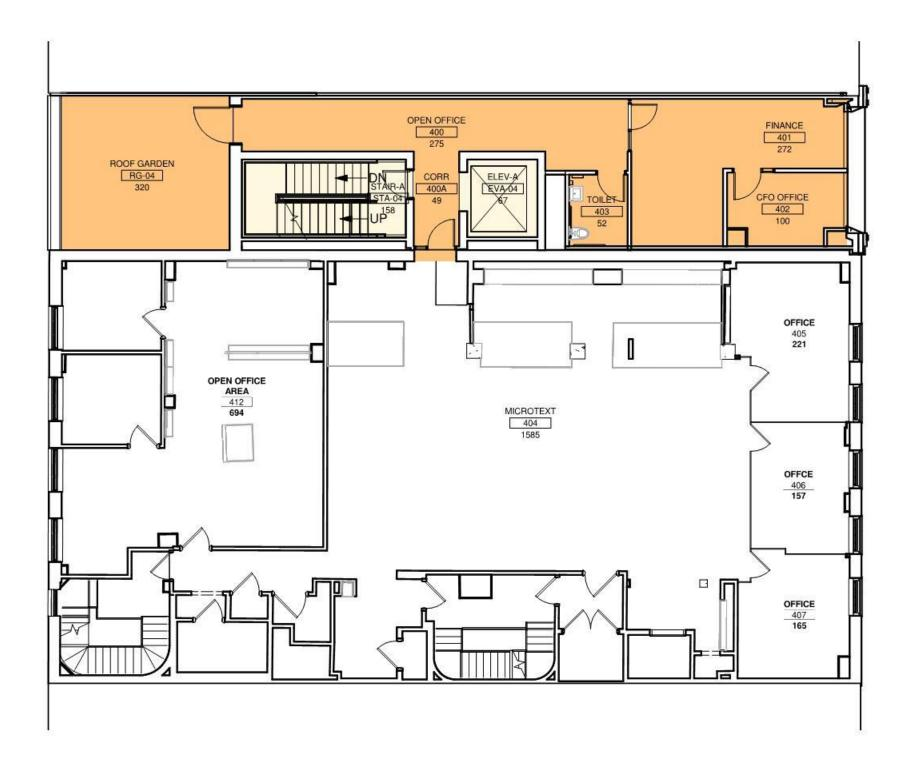




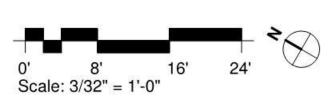





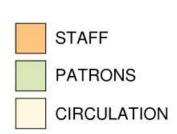


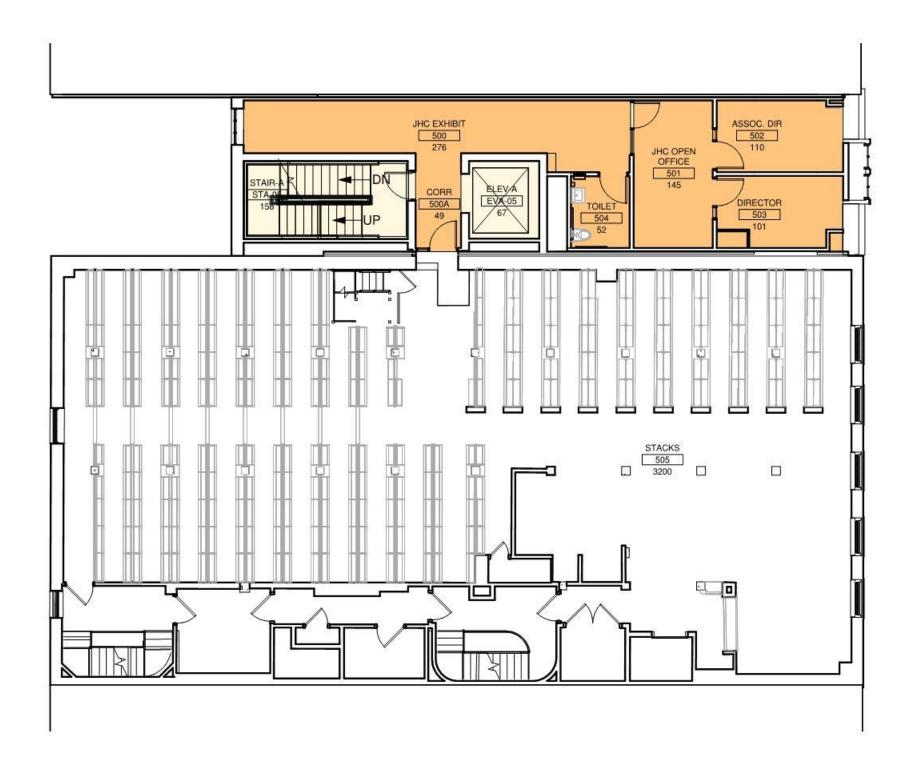




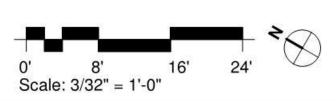





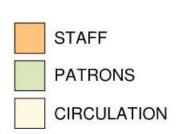


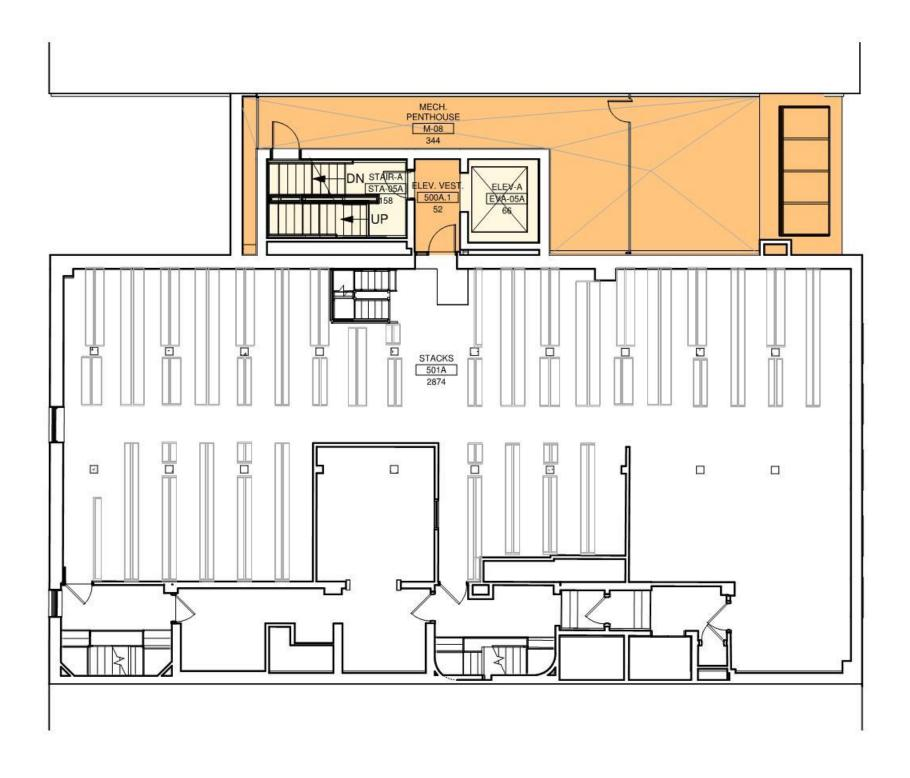




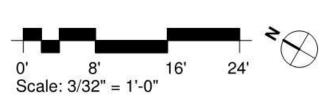





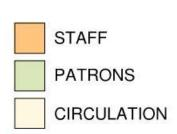


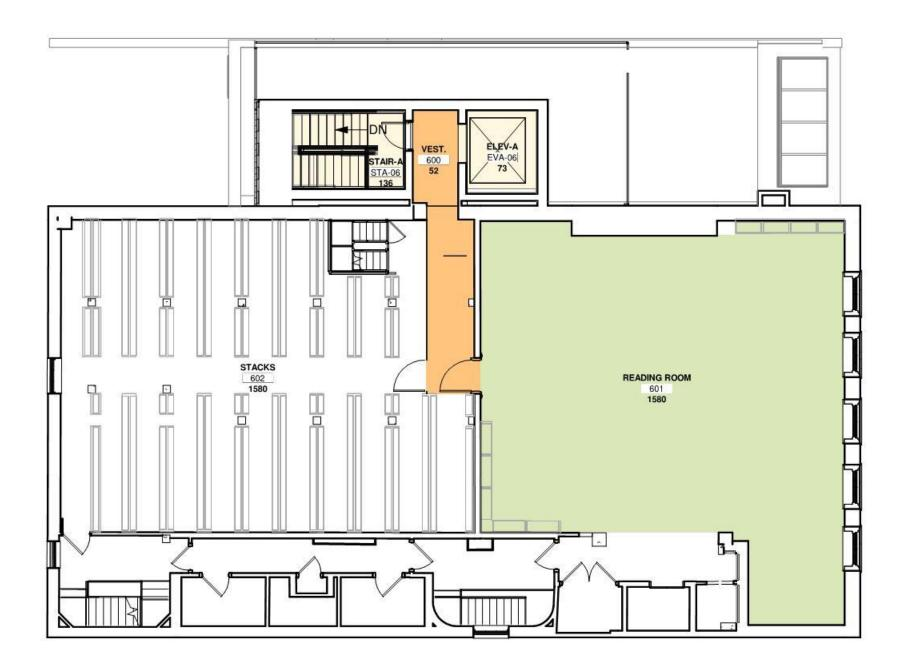




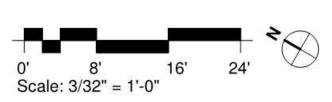





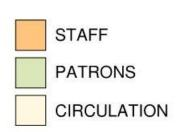


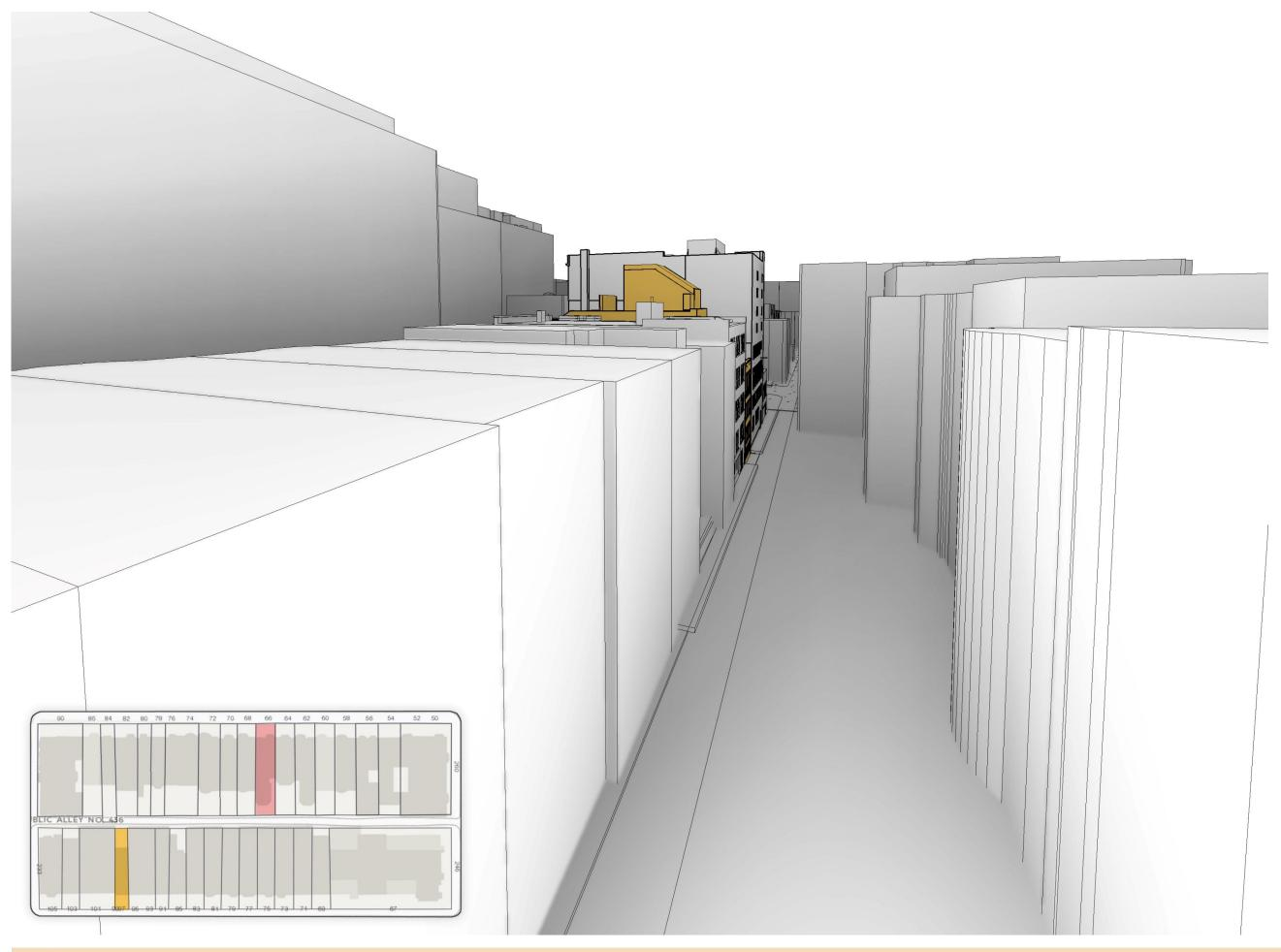




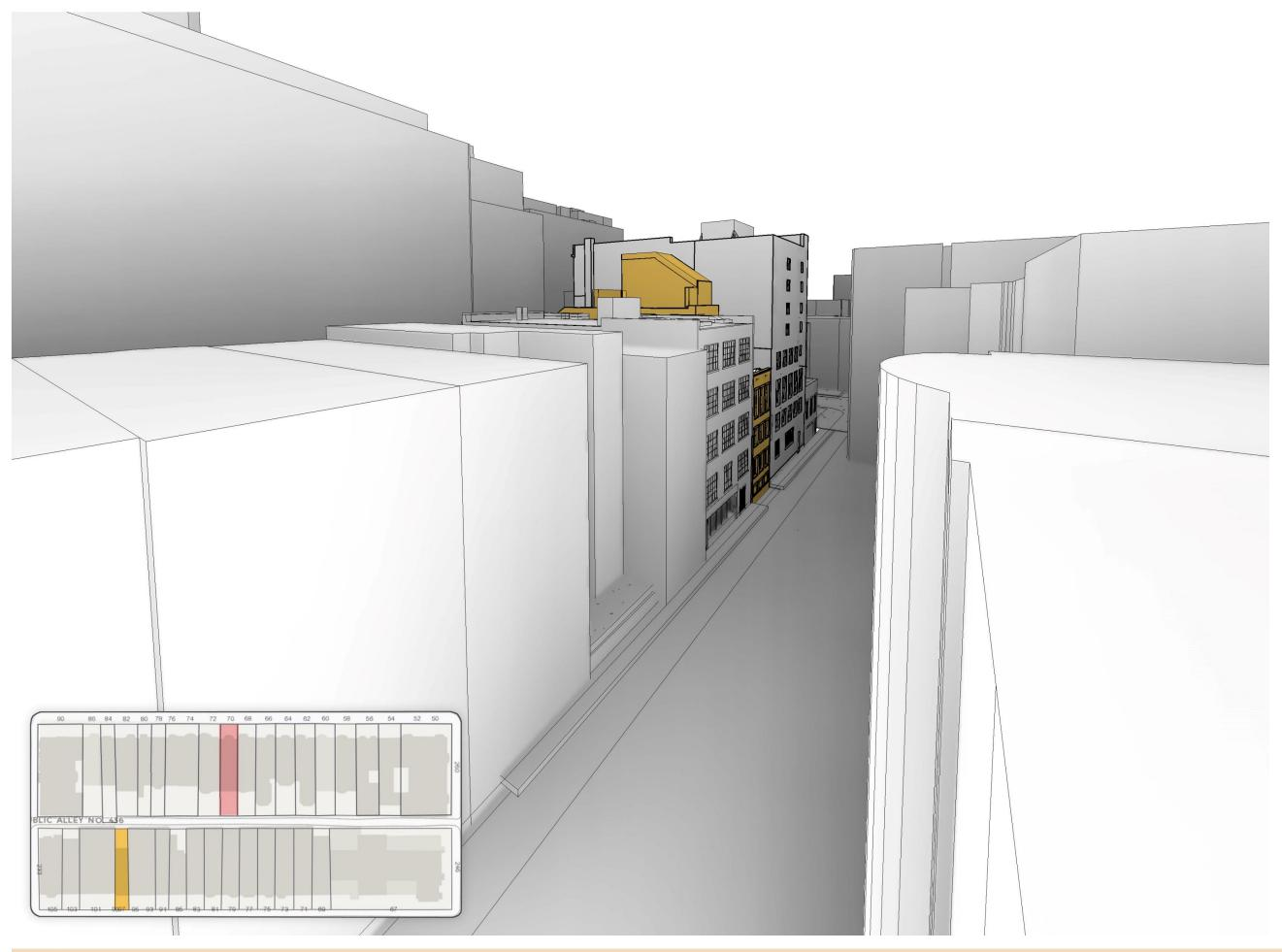






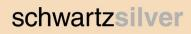


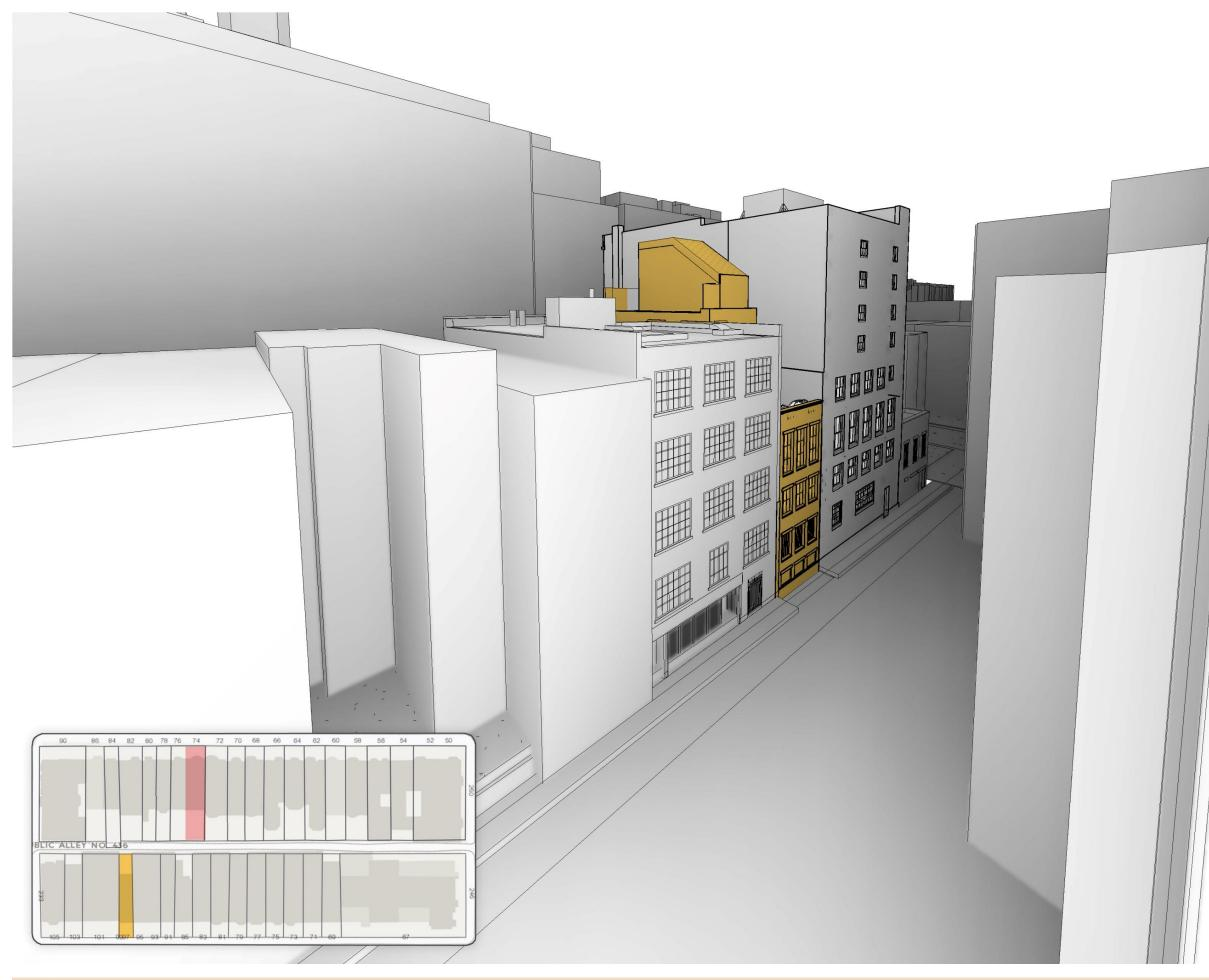






70 Commonwealth Ave

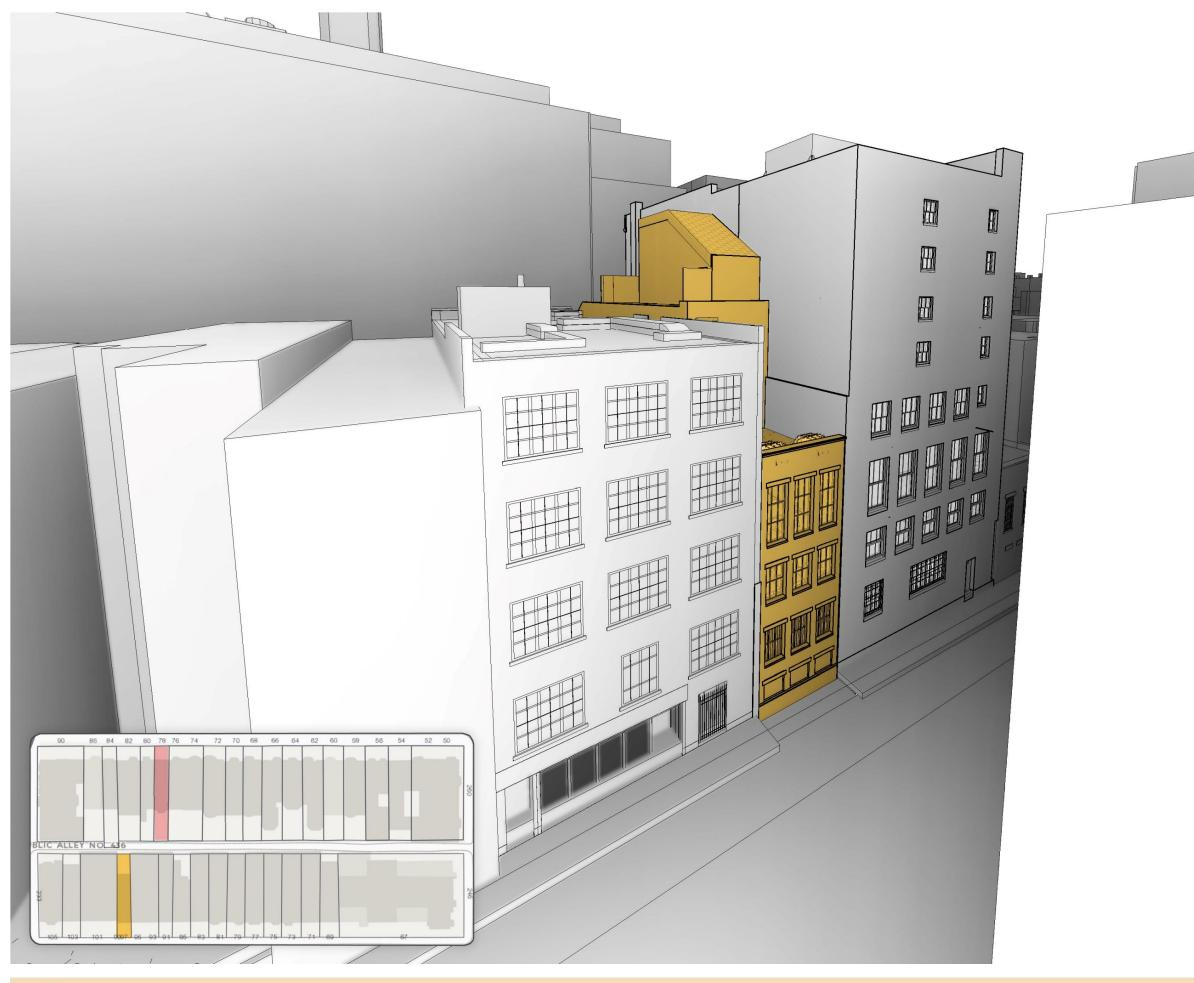






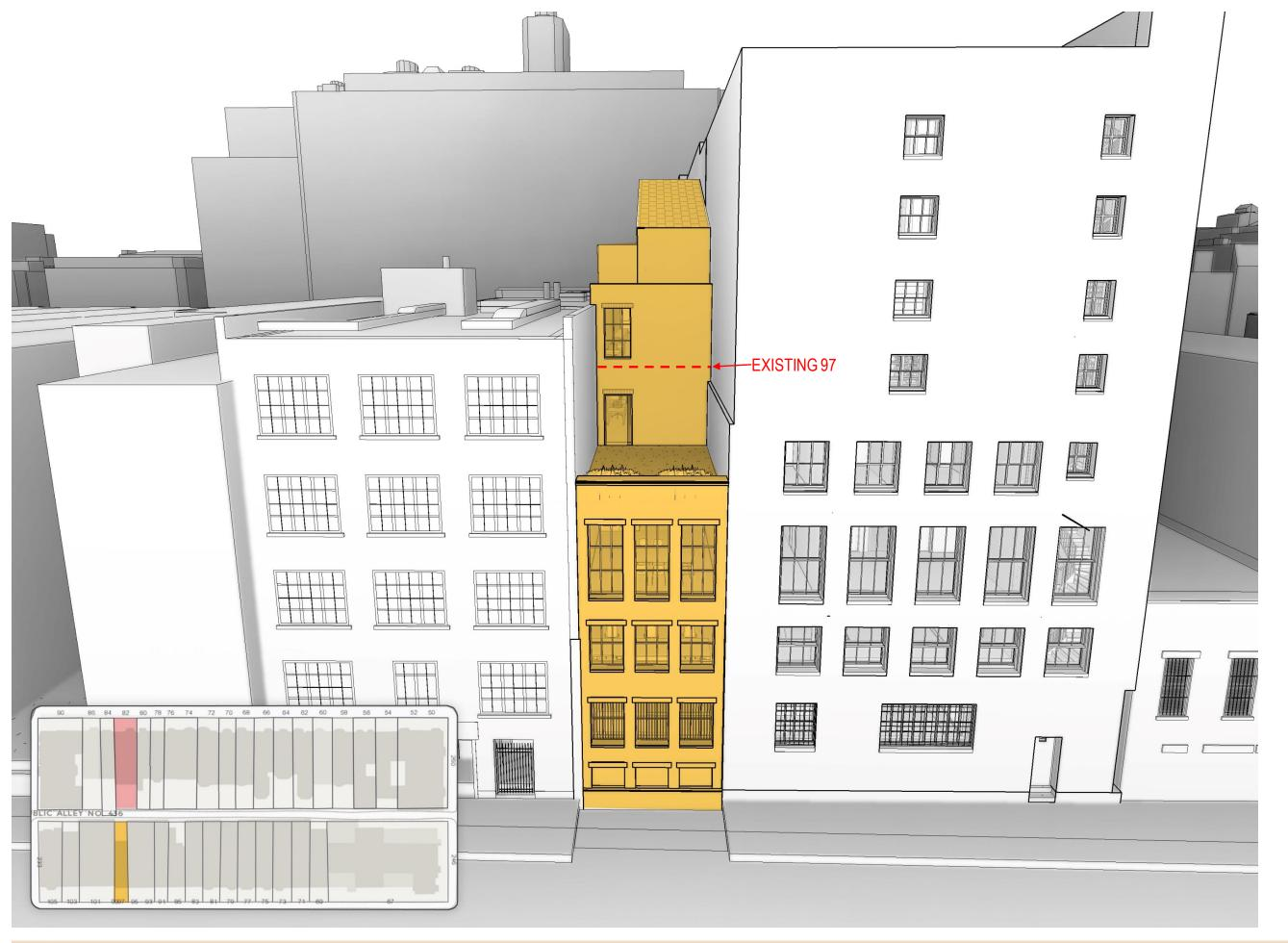
74 Commonwealth Ave














82 Commonwealth Ave

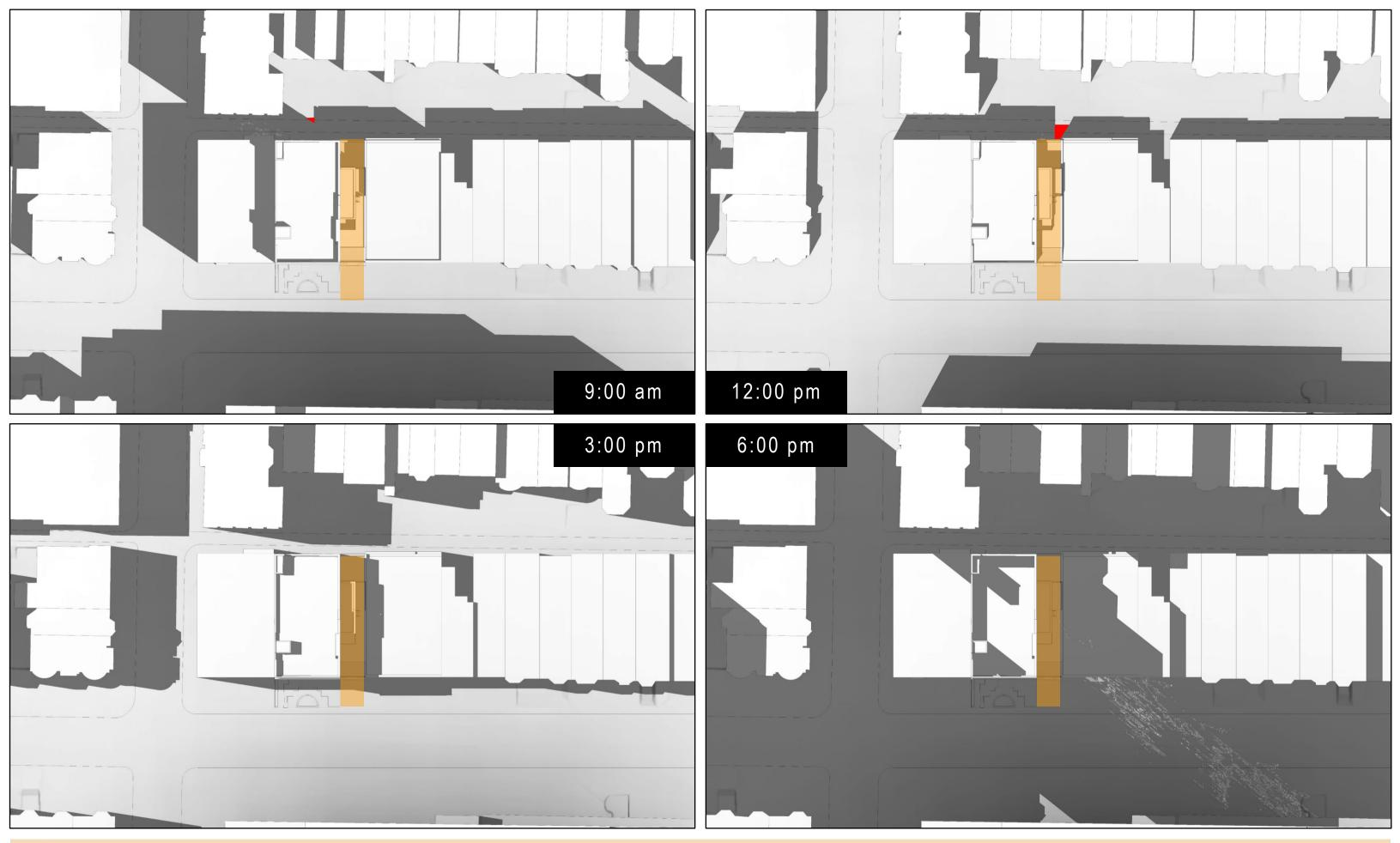




86 Commonwealth Ave

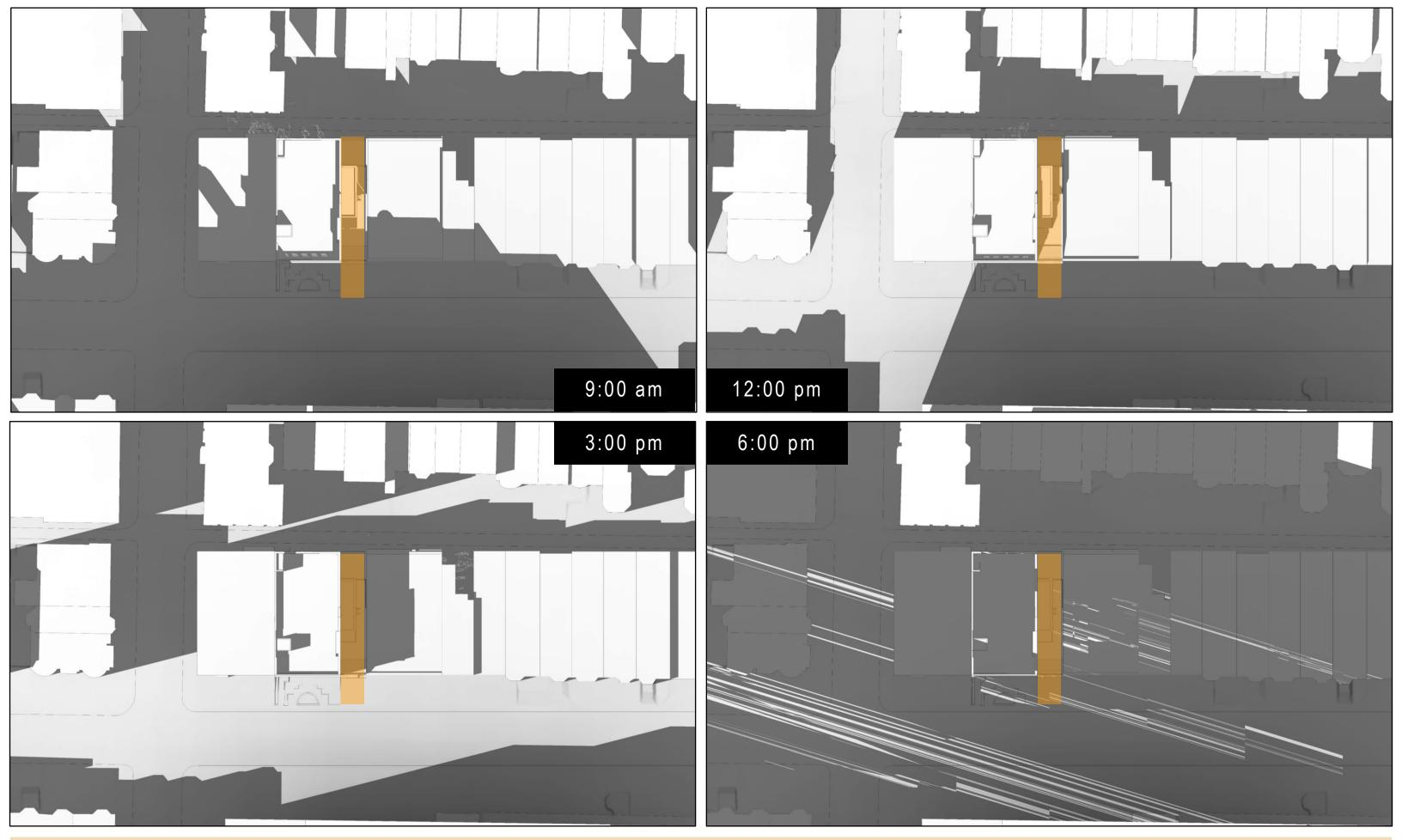


## **SHADING STUDY**



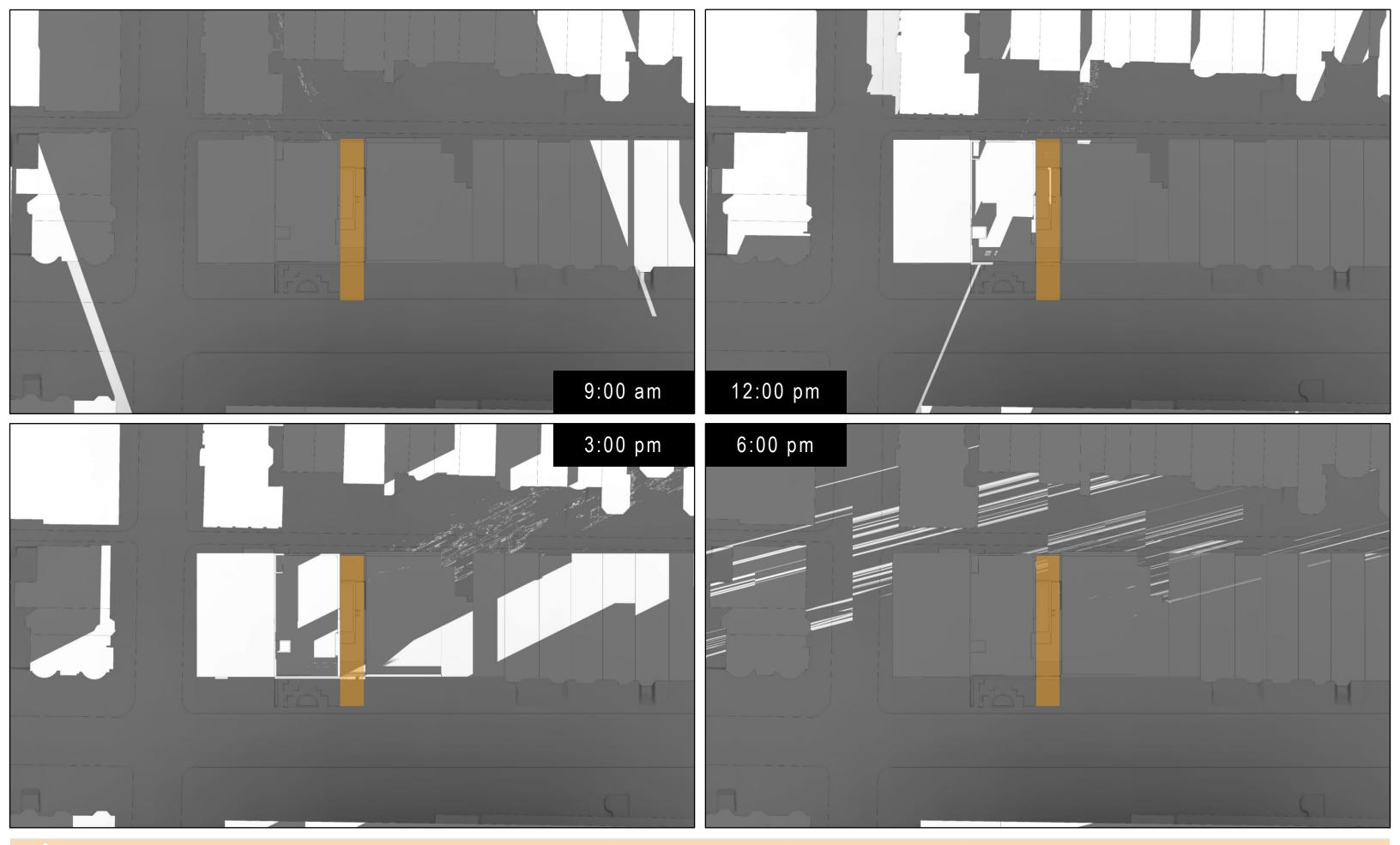
American Ancestors by New England Historic Genealogical Society

SUMMER SOLSTICE



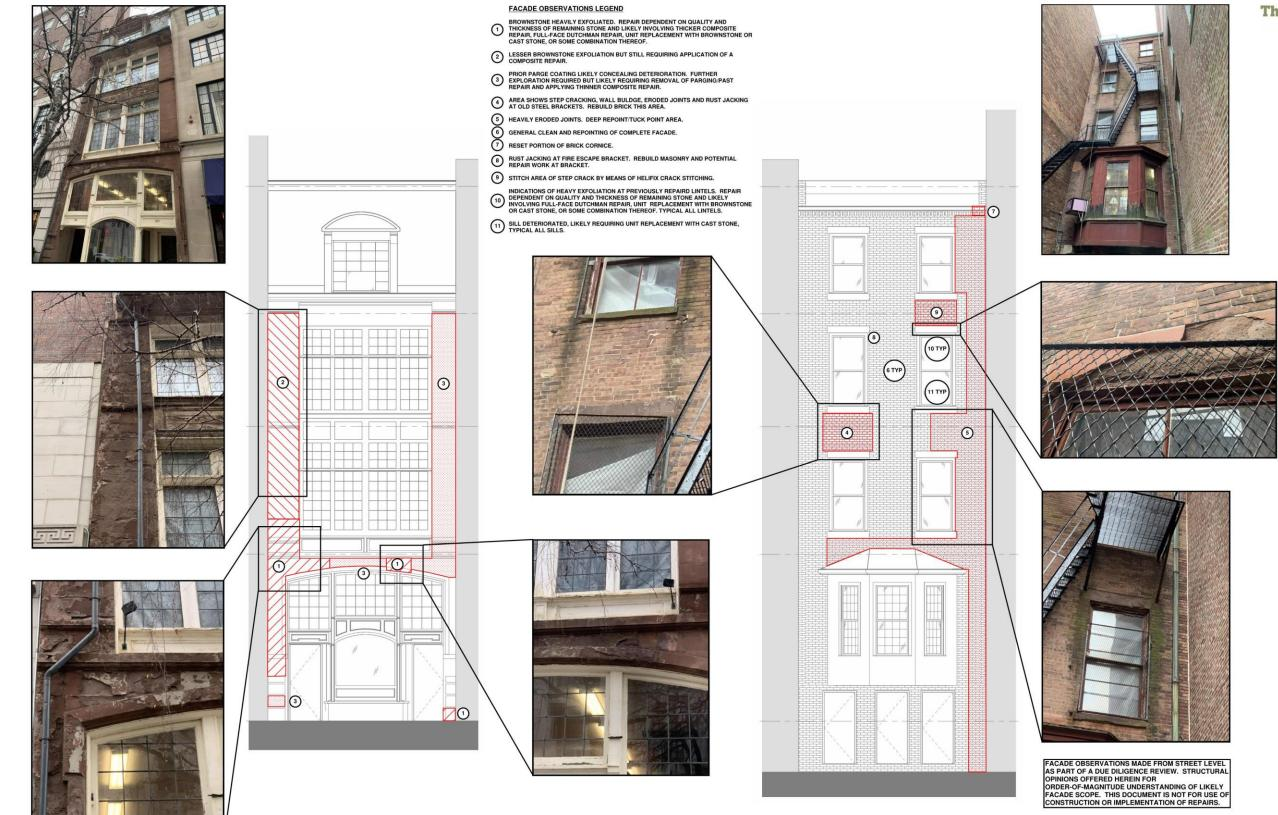


EQUINOX



American Ancestors by New England Historic Genealogical Society

WINTER SOLSTICE



FRONT ELEVATION

**REAR ELEVATION** 



#### **Thornton Tomasetti** BECKER

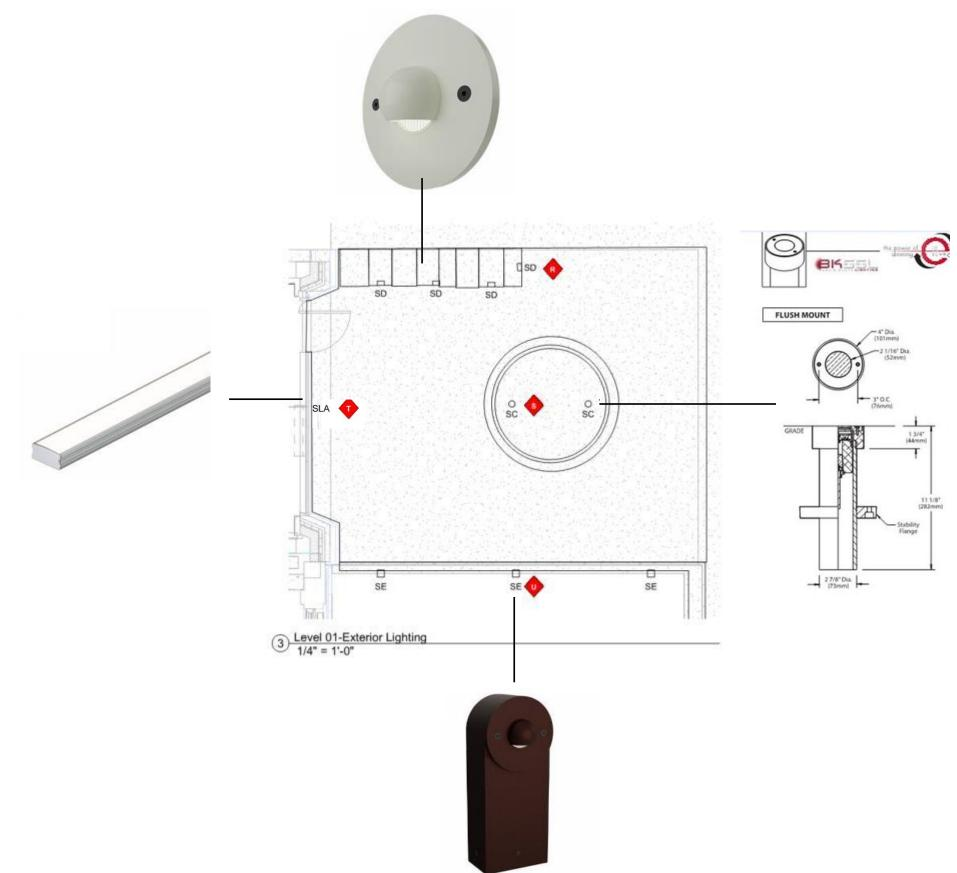
STRUCTURAL FACADE OBSERVATIONS STRUCTURAL OBSERVATIONS REPORT - 1/6/20 97 NEWBURY STREET, BOSTON, MASSACHUSETTS

### F1





Newbury Street Plan





**Exterior Lighting**