



## **DESIGN REVIEW AGENDA**

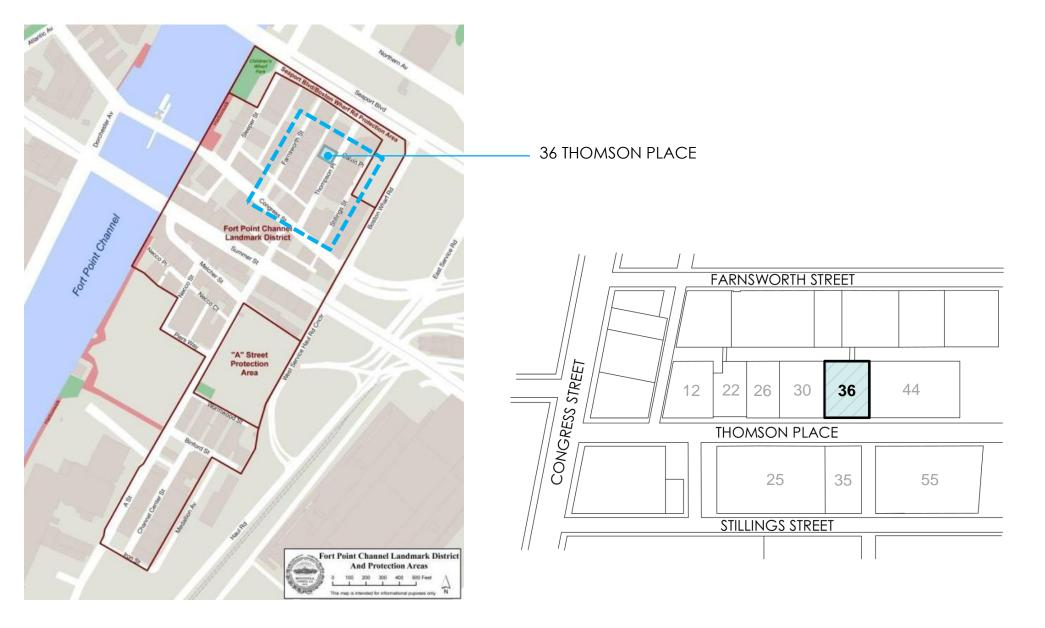
LOCATION OF BUILDING WITHIN DISTRICT

LOCATION OF BUILDING WITHIN SITE

**EXISTING PHOTOS** 

36 THOMSON PLACE

SCOPE IMAGES



## FORT POINT CHANNEL LANDMARK DISTRICT PROJECT LOCATION MAP







REAR OF BUILDING - ALLEY VIEW



FRONT OF BUILDING - THOMSON PLACE VIEW






PROPOSED DEMOLITION VIEW

PROPOSED NEW EGRESS STAIR VIEW









VIEW OF EXISTING OPENING

VIEW ACROSS ALLEY OF EXISTING CONDITIONS

## **DESIGN NOTES**

FINISH: DARK BRONZE TO MATCH EXISTING

STYLE: PROFILE TO MATCH EXISTING

OTHER: EXISTING STEEL PLATES AND DETAILING TO REMAIN





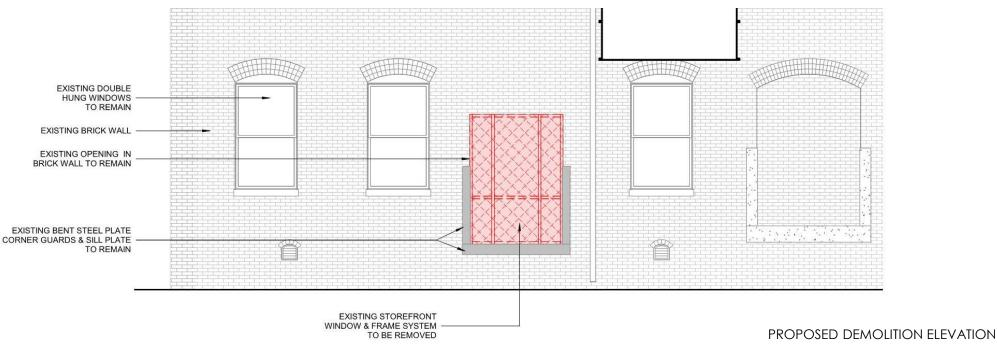




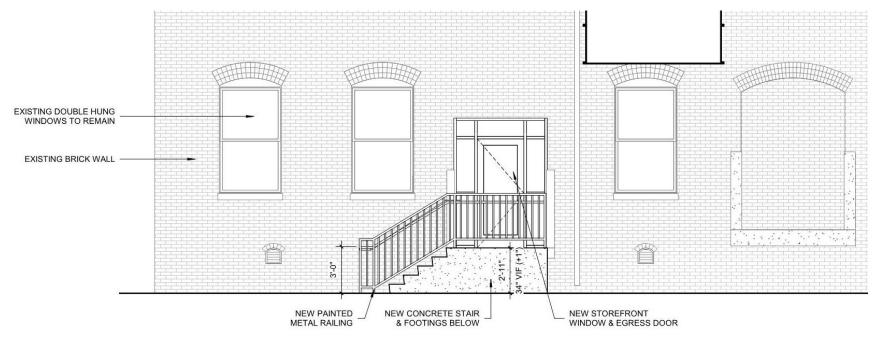
C. 1898-1907 C. 1898-1907 c. 1900-1907

These images are from the collection of glass-plate negatives given by the Boston Wharf Company to the Boston Public Library's Print Department in 1995. The negatives were taken circa 1898-1907 as a record of the buildings then owned and managed by the Boston Wharf Company in the Fort Point Channel Area of Boston.





PROPOSED DEMOLITION ELEVATION



PROPOSED CONSTRUCTION ELEVATION





