
# LONG WHARF Guide Pile Repairs Boston, Massachusetts Notice of Intent

March 2022



### Submitted to:

Boston Conservation Commission 1 City Hall Square Room 709 Boston, MA 02108

### **Applicant's Representative:**



### Applicant:

Boston Harbor Cruises 1 Long Wharf Boston, MA 02110

> 34 William Way Bellingham, MA 02019

(508) 966 9092

childseng.com

### TABLE OF CONTENTS

WPA Form 3 – Notice of Intent

NOI Wetland Fee Transmittal Form

Notice of Intent Application Form

City Fee Determination

APPENDIX A – Project Description

APPENDIX B – Project Plans

APPENDIX C – Abutters List and Notifications

APPENDIX D – Proof of Mailings



### WPA Form 3 - Notice of Intent

Massachusetts Wetlands Protection Act M.G.L. c. 131, §40

Prov	Provided by MassDEP:		
·	MassDEP File Number		
	Document Transaction Number		
	Boston		

City/Town

### Important:

When filling out forms on the computer, use only the tab key to move your cursor - do not use the return key.





Note: Before completing this form consult your local Conservation Commission regarding any municipal bylaw or ordinance.

### A. General Information

Old Atlantic Avenue	Boston	02110
a. Street Address	b. City/Town	c. Zip Code
	42.359775	-71.049607
Latitude and Longitude:	d. Latitude	e. Longitude
Ward 3	Parcel 3004	
f. Assessors Map/Plat Number	g. Parcel /Lot N	Number
Applicant:		
Robert	Lawler	
a. First Name	b. Last Nan	ne
Boston Harbor Cruises		
c. Organization		
1 Long Wharf		
d. Street Address		
Boston	MA MA	02110
e. City/Town	f. State	g. Zip Code
617-447-7343 h. Phone Number i. F	bob.lawler@city ax Number j. Email Address	experiences.com
a. First Name  Boston Planning and Deve c. Organization  22 Drydock Ave	b. Last Nan lopment Agency	ne
d. Street Address		
Boston	MA	02210
e. City/Town	f. State	g. Zip Code
617-918-6202	william.j.epperso	on@boston.gov
h. Phone Number i. F	ax Number j. Email address	
Representative (if any):		
Charlie	Roberts	
a. First Name	b. Last Nan	ne
Childs Engineering		
c. Company		
34 William Way d. Street Address		
	NAA.	02040
Bellingham e. City/Town	<u>MA</u> f. State	<u>02019</u> g. Zip Code
508-966-9092	robertsc@childs	= :
	ax Number j. Email address	beng.com
	·	
Total WPA Fee Paid (from	NOI Wetland Fee Transmittal Form):	
. 5.3	,	
\$353.50	\$59.50	\$294.00



# WPA Form 3 – Notice of Intent

Massachusetts Wetlands Protection Act M.G.L. c. 131, §40

Provided by MassDEP:			
MassDEP File Number			
Document Transaction Number			
Boston			
City/Town			

Α.	. General Information (continued)			
6. General Project Description:				
	The project involves repairing the corroded upper panchor the floating docks. The method of repair is to corroded upper portion of the piles off, welding new driving the piles back to the existing depth.	extract the guide piles as needed, cutting the		
7a.	Project Type Checklist: (Limited Project Types see	Section A. 7b.)		
	1. Single Family Home	2. Residential Subdivision		
	3.   Commercial/Industrial	4. Dock/Pier		
	5. Utilities	6. Coastal engineering Structure		
	7. Agriculture (e.g., cranberries, forestry)	8. Transportation		
	9. Dther			
7b.				
	2. Limited Project Type			
	If the proposed activity is eligible to be treated as ar CMR10.24(8), 310 CMR 10.53(4)), complete and at Project Checklist and Signed Certification.			
8.	Property recorded at the Registry of Deeds for:			
	Suffolk			
	a. County 8373	b. Certificate # (if registered land) 559		
	c. Book	d. Page Number		
В.	Buffer Zone & Resource Area Impa	acts (temporary & permanent)		
1.	Buffer Zone Only – Check if the project is locate			
2.	Vegetated Wetland, Inland Bank, or Coastal Resource Area.  Inland Resource Areas (see 310 CMR 10.54-10.58; if not applicable, go to Section B.3, Coastal Resource Areas).			

Check all that apply below. Attach narrative and any supporting documentation describing how the project will meet all performance standards for each of the resource areas altered, including standards requiring consideration of alternative project design or location.



For all projects affecting other Resource Areas, please attach a narrative explaining how the resource area was delineated.

# **Massachusetts Department of Environmental Protection**Bureau of Resource Protection - Wetlands

### WPA Form 3 – Notice of Intent

Massachusetts Wetlands Protection Act M.G.L. c. 131, §40

rovided by MassDEP:			
	MassDEP File Number		
	Document Transaction Number		
	Boston		
	City/Town		

### B. Buffer Zone & Resource Area Impacts (temporary & permanent) (cont'd)

Resource Area		Size of Proposed Alteration	Proposed Replacement (if any)	
а. 🗌	Bank	1. linear feet	2. linear feet	
b. 🗌	Bordering Vegetated Wetland	1. square feet	2. square feet	
	Land Under Waterbodies and	1. square feet	2. square feet	
	Waterways	3. cubic yards dredged		
Resour	ce Area	Size of Proposed Alteration	Proposed Replacement (if any)	
d. 🗌	Bordering Land Subject to Flooding	1. square feet	2. square feet	
		3. cubic feet of flood storage lost	4. cubic feet replaced	
е. 🗌	Isolated Land Subject to Flooding	1. square feet		
		2. cubic feet of flood storage lost	3. cubic feet replaced	
f. Riverfront Area 1. Name of Waterway (if available) - specify coast		cify coastal or inland		
2.				
	25 ft Designated Densely Developed Areas only			
	☐ 100 ft New agricultural projects only			
	200 ft All other projects			
3.	3. Total area of Riverfront Area on the site of the proposed project:			
4	Square reet			
4.	4. Proposed alteration of the Riverfront Area:			
a. total square feet b. square feet within 100 ft. c. sc		c. square feet between 100 ft. and 200 ft.		
5.	Has an alternatives analysi	s been done and is it attached to th	is NOI? Yes No	
6.	Was the lot where the activ	ity is proposed created prior to Aug	ust 1, 1996?	
M Co.	M Constal Bassiero Areas (Con 240 CMB 40 25 40 25)			

3. 🖂 Coastal Resource Areas: (See 310 CMR 10.25-10.35)

Note: for coastal riverfront areas, please complete Section B.2.f. above.



### WPA Form 3 – Notice of Intent

Massachusetts Wetlands Protection Act M.G.L. c. 131, §40

rovided by MassDEP:			
	MassDEP File Number		
	Document Transaction Number		
	Boston		
	City/Town		

### B. Buffer Zone & Resource Area Impacts (temporary & permanent) (cont'd)

Check all that apply below. Attach narrative and supporting documentation describing how the project will meet all performance standards for each of the resource areas altered, including standards requiring consideration of alternative project design or location.

Online Users:
Include your
document
transaction
number
(provided on your
receipt page)
with all
supplementary
information you
submit to the
Department.

4.

5.

Resource Area		Size of Proposed Alte	ation Propo	osed Replacement (if any)
a. Designated Port Areas		Indicate size under	and Under the Oce	ean, below
b. 🔀	Land Under the Ocean	12 SF (existing) 1. square feet 0 2. cubic yards dredged		
с. 🗌	Barrier Beach	Indicate size under C	astal Beaches and	or Coastal Dunes below
d. 🗌	Coastal Beaches	1. square feet	2. cubi	c yards beach nourishment
е. 🗌	Coastal Dunes	1. square feet	2. cubi	c yards dune nourishment
		Size of Proposed Alte	ation Propos	ed Replacement (if any)
f g	Coastal Banks Rocky Intertidal Shores	linear feet     square feet		
h.	Salt Marshes Land Under Salt Ponds	square feet     square feet	2. sq ft	restoration, rehab., creation
j. 🔲	Land Containing Shellfish	cubic yards dredged     square feet		
k. 🗌	Fish Runs			Bank, Land Under the odies and Waterways,
		1. cubic yards dredged		
I. 🗌	Land Subject to Coastal Storm Flowage	1. square feet		
Restoration/Enhancement If the project is for the purpose of restoring or enhancing a wetland resource area in addition to the square footage that has been entered in Section B.2.b or B.3.h above, please enter the additional amount here.				
a. square feet of BVW		b. so	are feet of Salt Marsh	
☐ Pr	oject Involves Stream Cros	sings		
a. numb	er of new stream crossings	b. no	mber of replacement str	eam crossings



### WPA Form 3 - Notice of Intent

Massachusetts Wetlands Protection Act M.G.L. c. 131, §40

Provided by MassDEP:		
	MassDEP File Number	
	Document Transaction Number	
	Boston	
	City/Town	

		Boston
		City/Town
C.	C. Other Applicable Standards and I	Requirements
	This is a proposal for an Ecological Restoration complete Appendix A: Ecological Restoration (310 CMR 10.11).	on Limited Project. Skip Section C and Limited Project Checklists – Required Actions
Stı	Streamlined Massachusetts Endangered Spec	cies Act/Wetlands Protection Act Review
1.	. Is any portion of the proposed project located in E the most recent Estimated Habitat Map of State-Li Natural Heritage and Endangered Species Progra Massachusetts Natural Heritage Atlas or go to	

Photographs representative of the site

buffer zone)

wpaform3.doc • rev. 6/18/2020 Page 5 of 9

<sup>\*</sup> Some projects **not** in Estimated Habitat may be located in Priority Habitat, and require NHESP review (see <a href="https://www.mass.gov/maendangered-species-act-mesa-regulatory-review">https://www.mass.gov/maendangered-species-act-mesa-regulatory-review</a>).

Priority Habitat includes habitat for state-listed plants and strictly upland species not protected by the Wetlands Protection Act.

<sup>\*\*</sup> MESA projects may not be segmented (321 CMR 10.16). The applicant must disclose full development plans even if such plans are not required as part of the Notice of Intent process.



3.

# **Massachusetts Department of Environmental Protection**Bureau of Resource Protection - Wetlands

# WPA Form 3 – Notice of Intent

Massachusetts Wetlands Protection Act M.G.L. c. 131, §40

Provided by MassDEP:			
MassDEP File Number			
Document Transaction Number			
Boston			
City/Town			

### C. Other Applicable Standards and Requirements (cont'd)

Make c	ı-project-review).	e at <a href="https://www.mass.gov/how-to/how-to-file-for-sachusetts">https://www.mass.gov/how-to/how-to-file-for-sachusetts</a> - NHESP" and <i>mail to NHESP</i> at
Projects	altering <b>10 or more acres</b> of land, also subn	nit:
(d)	Vegetation cover type map of site	
(e)	Project plans showing Priority & Estimat	ed Habitat boundaries
(f) OR	Check One of the Following	
1. 🗌	https://www.mass.gov/service-details/ex	MESA exemption applies. (See 321 CMR 10.14, emptions-from-review-for-projectsactivities-in-to NHESP if the project is within estimated 10.59.)
2.	Separate MESA review ongoing.	a. NHESP Tracking # b. Date submitted to NHESP
3.	Separate MESA review completed. Include copy of NHESP "no Take" deter Permit with approved plan.	mination or valid Conservation & Management
For coastal		sed project located below the mean high water
a. Not a	pplicable – project is in inland resource a	rea only b. 🛛 Yes 🗌 No
If yes, inclu	de proof of mailing, hand delivery, or elec	ctronic delivery of NOI to either:
South Shore the Cape & I	- Cohasset to Rhode Island border, and slands:	North Shore - Hull to New Hampshire border:
Southeast M Attn: Enviror 836 South R New Bedford	darine Fisheries - larine Fisheries Station mental Reviewer odney French Blvd. d, MA 02744 envreview-south@mass.gov	Division of Marine Fisheries - North Shore Office Attn: Environmental Reviewer 30 Emerson Avenue Gloucester, MA 01930 Email: dmf.envreview-north@mass.gov
please con		ense. For coastal towns in the Northeast Region, al towns in the Southeast Region, please contact
c. 🗌 🛮 Is t	his an aquaculture project?	d. ☐ Yes ⊠ No
If yes, inclu	de a copy of the Division of Marine Fishe	ries Certification Letter (M.G.L. c. 130, § 57).

wpaform3.doc • rev. 6/18/2020 Page 6 of 9



### WPA Form 3 – Notice of Intent

Massachusetts Wetlands Protection Act M.G.L. c. 131, §40

Provided by MassDEP:
Mara DED Ella Novale an
MassDEP File Number
Document Transaction Number
Destan
Boston
City/Town
,

### C. Other Applicable Standards and Requirements (cont'd)

	4.	Is any portion of the proposed project within an Area of Critical Environmental Concern (ACEC)?
Online Users: Include your document		a.   Yes No  If yes, provide name of ACEC (see instructions to WPA Form 3 or MassDEP Website for ACEC locations). <b>Note:</b> electronic filers click on Website.
transaction		b. ACEC
number (provided on your receipt page) with all	5.	Is any portion of the proposed project within an area designated as an Outstanding Resource Water (ORW) as designated in the Massachusetts Surface Water Quality Standards, 314 CMR 4.00?
supplementary		a. 🗌 Yes 🖾 No
information you submit to the Department.	6.	Is any portion of the site subject to a Wetlands Restriction Order under the Inland Wetlands Restriction Act (M.G.L. c. 131, § 40A) or the Coastal Wetlands Restriction Act (M.G.L. c. 130, § 105)
		a. 🗌 Yes 🖾 No
	7.	Is this project subject to provisions of the MassDEP Stormwater Management Standards?
		<ul> <li>a.  Yes. Attach a copy of the Stormwater Report as required by the Stormwater Management Standards per 310 CMR 10.05(6)(k)-(q) and check if:</li> <li>1.  Applying for Low Impact Development (LID) site design credits (as described in</li> </ul>
		Stormwater Management Handbook Vol. 2, Chapter 3)
		2. A portion of the site constitutes redevelopment
		3. Proprietary BMPs are included in the Stormwater Management System.
		b. No. Check why the project is exempt:
		1. Single-family house
		2. Emergency road repair
		3. Small Residential Subdivision (less than or equal to 4 single-family houses or less than or equal to 4 units in multi-family housing project) with no discharge to Critical Areas.
	D.	Additional Information
		This is a proposal for an Ecological Restoration Limited Project. Skip Section D and complete Appendix A: Ecological Restoration Notice of Intent – Minimum Required Documents (310 CMR 10.12).
		Applicants must include the following with this Notice of Intent (NOI). See instructions for details.
		<b>Online Users:</b> Attach the document transaction number (provided on your receipt page) for any of the following information you submit to the Department.
		1. Substituting Sufficient information for the Conservation Commission and the Department to locate the site (Electronic filers may omit this item.)

Plans identifying the location of proposed activities (including activities proposed to serve as a Bordering Vegetated Wetland [BVW] replication area or other mitigating measure) relative

to the boundaries of each affected resource area.

2. 🖂



# WPA Form 3 – Notice of Intent

Massachusetts Wetlands Protection Act M.G.L. c. 131, §40

Provided by MassDEP:	
MassDEP File Number	
Document Transaction Number	Ī
Boston	
City/Town	

D. Additional information toom o	D.	<b>Additional</b>	Information	(cont'd
----------------------------------	----	-------------------	-------------	---------

	<u> </u>
Additional Information	(cont'd)
	/ and other resource area boundary delineations (MassDEP BVW ination of Applicability, Order of Resource Area Delineation, etc.), on of the methodology.
4. 🛮 List the titles and dates for a	all plans and other materials submitted with this NOI.
NOI-01 SITE PLAN,NOI-02 EXIS	STING CONDITIONS PLAN, NOI-03 REPAIR DETAILS
a. Plan Title	
Tom Quinn	Charlie Roberts
b. Prepared By	c. Signed and Stamped by
3/2/22	Varies
d. Final Revision Date	e. Scale
f. Additional Plan or Document Title	g. Date
	operty owner, please attach a list of these property owners not
6. Attach proof of mailing for N	latural Heritage and Endangered Species Program, if needed.
7. Attach proof of mailing for M	lassachusetts Division of Marine Fisheries, if needed.
8. Attach NOI Wetland Fee Tra	ansmittal Form
9. Attach Stormwater Report, i	f needed.

### E. Fees

1.	Fee Exempt: No filing fee shall be assessed for projects of any city, town, county, or district
	of the Commonwealth, federally recognized Indian tribe housing authority, municipal housing
	authority, or the Massachusetts Bay Transportation Authority.

Applicants must submit the following information (in addition to pages 1 and 2 of the NOI Wetland Fee Transmittal Form) to confirm fee payment:

10285	3/2/22	
2. Municipal Check Number	3. Check date	
10284	3/2/22	
4. State Check Number	5. Check date	
Childs Engineering	Childs Engineering	
6. Payor name on check: First Name	7. Payor name on check: Last Name	



### WPA Form 3 – Notice of Intent

Massachusetts Wetlands Protection Act M.G.L. c. 131, §40

Pro	ovided by MassDEP:
	MassDEP File Number
	Document Transaction Number
	Boston
	City/Town

### F. Signatures and Submittal Requirements

I hereby certify under the penalties of perjury that the foregoing Notice of Intent and accompanying plans, documents, and supporting data are true and complete to the best of my knowledge. I understand that the Conservation Commission will place notification of this Notice in a local newspaper at the expense of the applicant in accordance with the wetlands regulations, 310 CMR 10.05(5)(a).

I further certify under penalties of perjury that all abutters were notified of this application, pursuant to the requirements of M.G.L. c. 131, § 40. Notice must be made by Certificate of Mailing or in writing by hand delivery or certified mail (return receipt requested) to all abutters within 100 feet of the property line of the project location.

ROSERT J. LAWLEY

1. Signature of Property Owner (if different)

3. Signature of Property Owner (if different)

CHPALIE M. ROSENTS

3. 1/2022

4. Date

3. 1/2022

#### For Conservation Commission:

Two copies of the completed Notice of Intent (Form 3), including supporting plans and documents, two copies of the NOI Wetland Fee Transmittal Form, and the city/town fee payment, to the Conservation Commission by certified mail or hand delivery.

#### For MassDEP:

One copy of the completed Notice of Intent (Form 3), including supporting plans and documents, one copy of the NOI Wetland Fee Transmittal Form, and a **copy** of the state fee payment to the MassDEP Regional Office (see Instructions) by certified mail or hand delivery.

#### Other

If the applicant has checked the "yes" box in any part of Section C, Item 3, above, refer to that section and the Instructions for additional submittal requirements.

The original and copies must be sent simultaneously. Failure by the applicant to send copies in a timely manner may result in dismissal of the Notice of Intent.



### Massachusetts Department of Environmental Protection

Bureau of Resource Protection - Wetlands

**Applicant Information** 

### **NOI Wetland Fee Transmittal Form**

Massachusetts Wetlands Protection Act M.G.L. c. 131, §40

Important: When filling out forms on the computer, use only the tab key to move your cursor - do not use the return





1. Loca	tion of Project:			
Old A	Atlantic Avenue		Boston	
a. Stre	eet Address		b. City/Town	
1028	34		\$59.50	
c. Che	eck number		d. Fee amount	
2. Appli	icant Mailing Ac	ddress:		
Robe	ert		Lawler	
a. Firs	st Name		b. Last Name	
Bosto	on Harbor Cruis	ses		
c. Org	ganization			
1 Lor	ng Wharf			
d. Mai	iling Address			
Bosto	on		MA	02210
e. City	//Town		f. State	g. Zip Code
617-	447-7343		bob.lawler@cityexperienc	es.com
h. Pho	one Number	i. Fax Number	j. Email Address	
3. Prop	erty Owner (if d	lifferent):		
Willia	am		Epperson	
a. Firs	st Name		b. Last Name	
Bosto	on Planning and	d Development Agency		
c. Org	anization			
22 D	rydock Ave			
	iling Address			
Bosto	on		MA	02210
e. City	//Town		f. State	g. Zip Code
617-9	918-6202		william.j.epperson@bosto	n.gov
h. Pho	one Number	i. Fax Number	j. Email Address	-

To calculate filing fees, refer to the category fee list and examples in the instructions for filling out WPA Form 3 (Notice of Intent).

### B. Fees

Fee should be calculated using the following process & worksheet. *Please see Instructions before filling out worksheet.* 

Step 1/Type of Activity: Describe each type of activity that will occur in wetland resource area and buffer zone.

Step 2/Number of Activities: Identify the number of each type of activity.

Step 3/Individual Activity Fee: Identify each activity fee from the six project categories listed in the instructions.

**Step 4/Subtotal Activity Fee:** Multiply the number of activities (identified in Step 2) times the fee per category (identified in Step 3) to reach a subtotal fee amount. Note: If any of these activities are in a Riverfront Area in addition to another Resource Area or the Buffer Zone, the fee per activity should be multiplied by 1.5 and then added to the subtotal amount.

Step 5/Total Project Fee: Determine the total project fee by adding the subtotal amounts from Step 4.

**Step 6/Fee Payments:** To calculate the state share of the fee, divide the total fee in half and subtract \$12.50. To calculate the city/town share of the fee, divide the total fee in half and add \$12.50.



### **Massachusetts Department of Environmental Protection**

Bureau of Resource Protection - Wetlands

### **NOI Wetland Fee Transmittal Form**

Massachusetts Wetlands Protection Act M.G.L. c. 131, §40

B. Fees (continued)			
Step 1/Type of Activity	Step 2/Number of Activities	Step 3/Individual Activity Fee	Step 4/Subtotal Activity Fee
Category 5 - Piers	27 (1.33 LF)	\$4.00/LF	\$144.00
			· -
	Step 5/To	otal Project Fee:	\$144.00
	Step 6/	Fee Payments:	
	Total	Project Fee:	\$353.50 a. Total Fee from Step 5
	State share	State share of filing Fee:	
	City/Town share	e of filling Fee:	\$294.00 c. 1/2 Total Fee <b>plus</b> \$12.50

### C. Submittal Requirements

a.) Complete pages 1 and 2 and send with a check or money order for the state share of the fee, payable to the Commonwealth of Massachusetts.

Department of Environmental Protection Box 4062 Boston, MA 02211

b.) **To the Conservation Commission:** Send the Notice of Intent or Abbreviated Notice of Intent; a **copy** of this form; and the city/town fee payment.

**To MassDEP Regional Office** (see Instructions): Send a copy of the Notice of Intent or Abbreviated Notice of Intent; a **copy** of this form; and a **copy** of the state fee payment. (E-filers of Notices of Intent may submit these electronically.)



Middlesex Savings Bank

DOCUMENT INCLUDES VISIBLE FIBERS, CHEMICAL REACTIVE PROPERTIES AND FEATURES A FOIL HOLOGRAM

10284

PAY TO THE ORDER OF

34 William Way, Bellingham, MA 02019

Commonwealth of MA - Dept of Environment Protection

53-7122/2113

3/2/2022

4 \*\*59.50

Commonwealth of MA - Dept of Environment Protection


DOLLARS

TRUE WATERMARK PAPER - HOLD TO LIGHT TO VIEW "\*O10,284" ":211371227" 164700752" 

HEAT SENSITIVE RED MAGE DISAPPEARS WITH HEAT?

MEMO

Boston, MA 02211



4

\*\*294.00

DOLLARS

City of Boston

City of Boston

**Boston City Hall Room 709** 

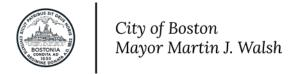
Boston, MA 02201

PAPER - MOLD TO LIGHT TO VIEW 10102851 12113712271 1647007521 HEAT BENSITIVE RED IMAGE DISAPPEARS WITH HEAT &

Shield

MEMO





# INSTRUCTIONS FOR COMPLETING APPLICATION NOTICE OF INTENT – BOSTON NOT FORM

The Boston Notice of Intent Form is intended to be a supplement to the WPA Form 3 detailing impacts to locally designated wetland resource areas and buffer zones. Please read these instructions for assistance in completing the Notice of Intent application form. These instructions cover certain items on the Notice of Intent form that are not self-explanatory.

### **INSTRUCTIONS TO SECTION B: BUFFER ZONE AND RESOURCE AREA IMPACTS**

<u>Item 1. Buffer Zone Only</u>. If you check the Buffer Zone Only box in this section you are indicating that the project is entirely in the Buffer Zone to a resource area *under both* the Wetlands Protection Act and Boston Wetlands Ordinance. If so, skip the remainder of Section B and go directly to Section C. Do not check this box if the project is within the Waterfront Area.

<u>Item 2</u>. The **boundaries of coastal resource areas** specific to the Ordinance can be found in Section II of the Boston Wetlands Regulations. You must also include the size of the proposed alterations (and proposed replacement areas) in each resource area.

<u>Item 3</u>. The **boundaries of inland resource areas** specific to the Ordinance can be found in Section II of the Boston Wetlands Regulations. You must also include the size of the proposed alterations (and proposed replacement areas) in each resource area.

### INSTRUCTIONS TO SECTION C: OTHER APPLICABLE STANDARDS AND REQUIREMENTS

<u>Item 1. Rare Wetland Wildlife Habitat</u>. Except for Designated Port Areas, no work (including work in the Buffer Zone) may be permitted in any resource area that would have adverse effects on the habitat of rare, "state-listed" vertebrate or invertebrate animal species.

The most recent Estimated Habitat Map of State-Listed Rare Wetland Wildlife is published by the Natural Heritage and Endangered Species Program (NHESP). See: <a href="http://maps.massgis.state.ma.us/PRI\_EST\_HAB/viewer.htm">http://maps.massgis.state.ma.us/PRI\_EST\_HAB/viewer.htm</a> or the Massachusetts Natural Heritage Atlas.

If any portion of the proposed project is located within Estimated Habitat, the applicant must send the Natural Heritage Program, at the following address, a copy of the Notice of Intent by certified mail or priority mail (or otherwise sent in a manner that guarantees delivery within two days), no later than the date of the filing of the Notice of Intent with the Conservation Commission.

Evidence of mailing to the Natural Heritage Program (such as Certified Mail Receipt or Certificate of Mailing for Priority Mail) must be submitted to the Conservation Commission along with the Notice of Intent.

Natural Heritage and Endangered Species Program
Division of Fisheries and Wildlife
1 Rabbit Hill Road
Westborough, MA 01581-3336
508.792.7270



### NOTICE OF INTENT APPLICATION FORM

Boston Wetlands Ordinance City of Boston Code, Ordinances, Chapter 7-1.4

Boston File Number

MassDEP File Number

### A. GENERAL INFORMATION

1. Project Loca	ation		
Old Atlantic Avenue		Boston	02110
a. Street Address		b. City/Town	c. Zip Code
Ward 3		Parcel 3004	
f. Assessors Map/F	Plat Number	g. Parcel /Lot Nun	nber
2. Applicant			
Robert	Lawler	Boston H	arbor Cruises
a. First Name	b. Last Name	c. Company	
1 Long Wharf			
d. Mailing Address			
Boston		MA	02110
e. City/Town		f. State	g. Zip Code
617- 447-7343		bob.lawler@cityexper	riences.com
h. Phone Number	i. Fax Number	j. Email address	
3. Property Ov William	vner Epperson	Poston Planning	and Development Agency
a. First Name	b. Last Name		and Development Agency
	b. Last Name	c. Company	
22 Drydock Avenue d. Mailing Address			
_			00040
Boston		MA	02210
e. City/Town		f. State	g. Zip Code
617-918-6202 h. Phone Number i. Fax Number		william.j.epperson@bosto	n.gov
n. Phone Number	i. Fax Number	j. Email address	
Check if m	nore than one owner		
(If there is more than	one property owner, please a	attach a list of these property own	ers to this form.)
4. Representat	tive (if any)		
	Roberts	Childs Engineering Corp.	
Charlie a. First Name	b. Last Name	c. Company	
34 William Way		c. company	
d. Mailing Address			
Bellingham		MA	02019
e. City/Town		f. State	g. Zip Code
508-966-9092		robertsc@childseng.com	J 1

j. Email address

i. Fax Number

h. Phone Number

# City of Boston Environment

### NOTICE OF INTENT APPLICATION FORM

Boston File Number

Boston Wetlands Ordinance City of Boston Code, Ordinances, Chapter 7-1.4

MassDEP File Number

1.	Coa	sta	1 F	Resource Area	S					
	Bos		V	Only - Is the p Vetlands Ordin	· ·	n the I	Buff	er Zo	one of a resource area protected by	
В.	BUI	FFE	R	ZONE & RESC	OURCE AREA IMPAC	TS				
a. 7	Total I	ee l	Pai	d	b. State Fee Paid				c. City Fee Paid	
\$353.50	)				\$59.50				\$294.00	
9.	Tot	al F	ee	e Paid						
	Book					d.	Cert	ificate	e # (if registered land)	
a. 0 <b>837</b> 3	County 3	y				b. 1	Page	Num	ber	
Suffol	k					5	559			
8.	Pro	pe	rt	y recorded at	the Registry of Deeds	5				
	i.		7	ransportation	1	j.		Ot	her	
	g.		(	Coastal Engine	ering Structure	h.		Ag	riculture – cranberries, forestry	
	e.	X	Ι	Oock/Pier		f.		Ut	ilities	
	c.		I	imited Projec	t Driveway Crossing	d.		Co	ommercial/Industrial	
	a.		S	ingle Family F	Iome	b.		Re	esidential Subdivision	
7.	Pro	jec <sup>.</sup>	: Т	ype Checklist						
pile se	ctions	s to	th	e existing piles,	and driving the piles bac	k to the	ex	sting	depth.	
The m	ethoc	l of	re	pair is to extract	the guide piles as neede	ed, cutti	ng t	he co	prroded upper portion of the piles off, welding new pi	эе
									teel pipe guide piles which anchor the floating docks	
6.	Ger	iera	ıl :	Information						
If y	es, p	lea	se	file the WPA	Form 3 - Notice of In	itent w	/ith	this	form	
	⅓	Ye	S						No	
5. Is any portion of the proposed project jurisdictional under the Massachusetts Protection Act M.G.L. c. 131 §40?					er the Massachusetts Wetlands					



### NOTICE OF INTENT APPLICATION FORM

Boston Wetlands Ordinance City of Boston Code, Ordinances, Chapter 7-1.4 Boston File Number

MassDEP File Number

Re	esource Area	Resource <u>Area Size</u>	Proposed Alteration*	Proposed <u>Migitation</u>
	Coastal Flood Resilience Zone			
		Square feet	Square feet	Square feet
	25-foot Waterfront Area	Square feet	Square feet	Square feet
	100-foot Salt Marsh Area	- <b>4 j</b>		
	_	Square feet	Square feet	Square feet
	Riverfront Area	Square feet	Square feet	 Square feet
2.	Inland Resource Areas	2 q c jeee	24	24
		Resource	Proposed	Proposed
Re	esource Area	Area Size	Alteration*	Migitation
	Inland Flood Resilience Zone			
_	T. 1 ( 1707 ) 1	Square feet	Square feet	Square feet
	Isolated Wetlands	Square feet	Square feet	Square feet
	Vernal Pool			
	Van de David Habitant (com de la 100 fe control de la 100 fe	Square feet	Square feet	Square feet
	Vernal Pool Habitat (vernal pool + 100 ft. upland area)	Square feet	Square feet	Square feet
	25-foot Waterfront Area			
		Square feet	Square feet	Square feet
	Riverfront Area	Square feet	Square feet	Square feet
	OTHER APPLICABLE STANDARDS & REQUIREMEN	TS		
	What other permits, variances, or approvals are required		sed activity des	cribed
	herein and what is the status of such permits, variances,		iod decivity des	or is ea
No	other permits are required.			

C.

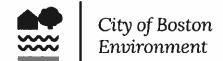
# City of Boston Environment

### NOTICE OF INTENT APPLICATION FORM

Boston File Number Boston Wetlands Ordinance City of Boston Code, Ordinances, Chapter 7-1.4

MassDEP File Number

2.	Is any portion of the proposed project located in Estimated Habitat of Rare Wildlife as indicated on the most recent Estimated Habitat Map of State-Listed Rare Wetland Wildlife published by the Natural Heritage and Endangered Species Program (NHESP)? To view habitat maps, see the Massachusetts Natural Heritage Atlas or go to <a href="http://www.mass.gov/dfwele/dfw/nhesp/nhregmap.htm">http://www.mass.gov/dfwele/dfw/nhesp/nhregmap.htm</a> .				
	□ Ye	es	XI No		
If yes,	yes, the project is subject to Massachusetts Endangered Species Act (MESA) review (321 CMR 10.18).				
	A. Submit Supplemental Information for Endangered Species Review				
	☐ Percentage/acreage of property to be altered:				
			(1) within wetland Resource Area	percentage/acreage	
			(2) outside Resource Area	percentage/acreage	
				percentage/acreage	
			Assessor's Map or right-of-way plan of site		
3.	Is any portion of the proposed project within an Area of Critical Environmental Concern?				
	□ Ye	es	Ŋ No		
If y	es, pro	vide th	e name of the ACEC:		
4.	4. Is the proposed project subject to provisions of the Massachusetts Stormwater Management Standards?				
		Yes. A	ttach a copy of the Stormwater Checklist & Stormwate	er Report as required.	
		Yes. A	ttach a copy of the Stormwater Checklist & Stormwate Applying for a Low Impact Development (LID) site des	•	
				•	
			Applying for a Low Impact Development (LID) site des	sign credits	
	 <b>X</b>	_ _	Applying for a Low Impact Development (LID) site des A portion of the site constitutes redevelopment	sign credits anagement System	
		_ _	Applying for a Low Impact Development (LID) site des A portion of the site constitutes redevelopment Proprietary BMPs are included in the Stormwater Mo	sign credits anagement System	
		ONO. Ch	Applying for a Low Impact Development (LID) site des A portion of the site constitutes redevelopment Proprietary BMPs are included in the Stormwater Mo teck below & include a narrative as to why the project	sign credits anagement System	
		No. Ch	Applying for a Low Impact Development (LID) site des A portion of the site constitutes redevelopment Proprietary BMPs are included in the Stormwater Mo teck below & include a narrative as to why the project Single-family house	sign credits  anagement System is exempt  single family houses or less	
5.	ዄ	No. Ch	Applying for a Low Impact Development (LID) site des A portion of the site constitutes redevelopment Proprietary BMPs are included in the Stormwater Moneck below & include a narrative as to why the project Single-family house Emergency road repair Small Residential Subdivision (less than or equal to 4 than or equal to 4 units in a multifamily housing proj	sign credits  anagement System is exempt  single family houses or less jects) with no discharge to	



### NOTICE OF INTENT APPLICATION FORM

Boston Wetlands Ordinance City of Boston Code, Ordinances, Chapter 7-1.4

Boston File Number

MassDEP File Number

D. SIGNATURES AND SUBMITTAL REQUIREMENTS

I hereby certify under the penalties of perjury that the foregoing Notice of Intent and accompanying plans, documents, and supporting data are true and complete to the best of my knowledge. I understand that the Conservation Commission will place notification of this Notice in a local newspaper at the expense of the applicant in accordance with the Wetlands Protection Ordinance.

Signatury of Applicant

ROBERT J. LAWLE

3-1-2027

3/1/2022

Date

...

WILLIAM EPPERSON

· ·

Signature of Property Owner (if different)

Signature of Representative (if any)

CHARLIE M. ROBENOS

CITY of BOSTON

### **Fee Determination**

From the City of Boston's Filing for a Wetlands Permit with the Boston Conservation Commission Memo:

City of Boston – The City of Boston Title 14 Section 450 requires the following fees PAYABLE TO THE CITY OF BOSTON for Notice of Intent processing:

- \$25.00 for projects with the fair cost of \$1,000.00 or less.
- \$50.00 for projects with the fair cost of more than 1,000.00 but not more than \$50,000.00.
- \$75.00 for projects with a fair cost of more than 50,000.00 but not more than \$100,000.00.
- For projects with a fair cost of more than 100,000.00 the fee shall be .075% of the fair cost provided, however, in no case shall the fee be more than \$1,500.00.

The estimated cost for this project is \$200,000.00, thus, the City of Boston's fee would be 0.00075 \* \$200,000.00 = \$150.00.

The Boston Conservation Commission has adopted additional fees under the Boston Wetlands Ordinance. Applicants submitting applications under the Ordinance must also pay a fee as determined by the fee schedule as follows:

Notice of Intent

- Category 5
  - o \$4 per linear foot (The total fee shall not be less than \$100)

The project consists of 27 piles each 1.33 feet in diameter producing a total of 36 linear feet in Category 5.

Total fee is 36 LF \* \$4 = \$144.

Total Fee: \$150.00 + \$144 = \$294

# APPENDIX A Project Description

### A. General Information

### 6. General Project Description:

The proposed project at Long Wharf, located at Old Atlantic Avenue in South Boston consists of repairing the corroded upper portion of the existing steel pipe guide piles which anchor the floating docks. The method of repair is to extract the guide piles as needed, cutting the corroded upper portion of the piles off, welding new pipe pile sections to the existing piles, and driving the piles back to the existing depth. The floating docks will be temporarily anchored during construction. Please refer to the accompanying plans in Appendix B for a layout of the property and project.

Overall, the purpose of the project is to replace the severely corroded portions of the existing pipe piles anchoring the floating docks. The floating docks provide pedestrian access to Boston Harbor Cruise charters. The repairs to the guide piles are necessary to keep the floating docks in service. The repairs to the guide piles will make no changes to the floating docks, gangways adjacent bulkhead and dock, or site drainage characteristics.

### **Project Completion Methods**

The proposed guide pile repairs will be done by Semper Marine and Diving of Boston, MA. The contractor has reviewed the project and proposed to pull the existing guide piles one at a time to expose the area of severe corrosion. At that point the contractor will cut below the area of corrosion where the pile is at an acceptable section thickness. After cutting and removing the corroded upper section of pile the contractor will weld a new section of pipe pile so match the existing pile length. This new section of pile will match the existing pile in diameter and wall thickness. Once this section is welded to the existing lower section of the pile the contractor will drive the pile back to the existing depth to match elevations with the original pile. The contractor has proposed to stage this work from a barge using a barge mounted crane. In addition to the barge, the contractor may use small floating platforms as needed and utilize a small tugboat and small utility boat. The contractor will be required to abide by all necessary local, state, and federal construction regulations as well as all conditions applied to the project by the Order of Conditions. They will also be held to all necessary safety regulations and navigational regulations set forth by the U.S. Coast Guard.

### **Statement on Climate Resiliency**

This project will have no impact on stormwater, drainage, vessel navigation, or resiliency issues due to the scope of work. The engineering team has utilized all available best management practices to ensure that the project meets the projected life cycle and will not unnecessarily change or impede navigation to the surrounding area or impacts to the resource areas.

The existing elevation of the guide piles are approximately 26' (BCB), which is 10' higher than the surrounding deck. The existing elevation of the guide piles meet the future sea level rise

ordinances and recommendations. Long wharf is part of the Wharf District Council that is actively working with a project team to review the implementation of proposed resilience solutions in the area from Christopher Columbus Park to the congress Street Bridge.

### B. Buffer Zone and Resource Area Impacts (temporary & permanent)

Coastal Resource Areas:

### 1.0 Land Under Ocean

Land Under Water Bodies and Waterways is defined in 310 CMR 10.25(2) as "land extending from the mean low water line seaward to the boundary of the municipality's jurisdiction and includes land under estuaries". The Nearshore Area is defined as "land under the ocean means that land extending from the mean low water line to the seaward limit of a municipality's jurisdiction, but in no case beyond the point where the land is 80 feet below the level of the ocean at mean low water".

### 2.1 Performance Standards

This project falls is significant to storm damage prevention under the following statement:

"When land under the ocean or nearshore areas of land under the Ocean are found to be significant to the protection of marine Fisheries, protection of wildlife habitat, storm damage prevention or flood control, 310 CMR 10.25(3) through (7) shall apply".

- 3) Improvement dredging for navigational purposes affecting land under the ocean shall be designed and carried out using the best available measures so as to minimize adverse effects on such interests caused by changes in:
  - (a) bottom topography which will result in increased flooding or erosion caused by an increase in the height or velocity of waves impacting the shore;
  - (b) sediment transport processes which will increase flood or erosion hazards by affecting the natural replenishment of beaches;
  - (c) water circulation which will result in an adverse change in flushing rate, temperature, or turbidity levels; or
  - (d) marine productivity which will result from the suspension or transport of pollutants, the smothering of bottom organisms, the accumulation of pollutants by organisms, or the destruction of marine fisheries habitat or wildlife habitat.

These regulations do not apply as the project does not include maintenance dredging.

4) Maintenance dredging for navigational purposes affecting land under the ocean shall be designed and carried out using the best available measures so as to minimize adverse effects on such interests caused by changes in marine productivity which will result from the suspension or transport of pollutants, increases in turbidity, the smothering of bottom organisms, the accumulation of pollutants by organisms, or the destruction of marine fisheries habitat or wildlife habitat.

These regulations do not apply as the project does not include maintenance dredging for navigational purposes.

5) Projects not included in 310 CMR 10.25(3) or (4) which affect nearshore areas of land under the ocean shall not cause adverse effects by altering the bottom topography so as to increase storm damage or erosion of coastal beaches, coastal banks, coastal dunes, or salt marshes.

This project will not affect the nearshore area of the land under ocean. The guide piles will have no additional impact since the existing lower pile sections will be driven back to the existing elevation in the same locations. Therefore, it will not adversely or significantly affect the bottom topography in Boston Harbor.

- 6) Projects not included in 310 CMR 10.25(3) which affect land under the ocean shall if water-dependent be designed and constructed, using best available measures, so as to minimize adverse effects, and if non-water-dependent, have no adverse effects, on marine fisheries habitat or wildlife habitat caused by:
  - (a) alterations in water circulation;

The project will not alter the water circulation of Boston Harbor. The footprint will not change, and the pulling and driving of the guide piles will not alter the water circulation in the harbor.

(b) destruction of eelgrass (Zostera marina) or widgeon grass (Rupia maritina) beds;

This does not apply because there is no eelgrass in the area of the project.

(c) alterations in the distribution of sediment grain size;

This does not apply because the project will not add any or alter the distribution of sediment grain size.

(d) changes in water quality, including, but not limited to, other than natural fluctuations in the level of dissolved oxygen, temperature or turbidity, or the addition of pollutants; or

The project will not affect the water quality in any way. The contractor shall be required to have hazardous materials spill prevention and clean up kits

available on site for any waterborne equipment. The steel piles will not alter the temperature, dissolved oxygen, turbidity, and will not add pollutants.

(e) alterations of shallow submerged lands with high densities of polychaetes, mollusks or macrophytic algae.

The project location does not have high densities of polychaetes, mollusks, or macrophytic algae.

7) Notwithstanding the provisions of 310 CMR 10.25(3) through (6), no project may be permitted which will have any adverse effect on specified habitat sites of rare vertebrate or invertebrate species, as identified by procedures established under 310 CMR 10.37.

The project does not have any adverse effects on specified habitat sites of rare vertebrate or invertebrate species. There are no species listed in this area. See the attached map.

### 2.0 Land Subject to Coastal Storm Flowage

Federal Emergency Management Agency (FEMA) Flood Insurance Rate Maps (FIRM) for the city of Boston FEMA Community Panel Map Number 25025C0081J was reviewed. As per review of the FIRM map, the project is located in Zone AE (EL. 13.0 in reference to NAVD88) of this resource area.

Land Subject to Coastal Storm Flowage is defined in 310 CMR 10.04 as the "land subject to any inundation caused by coastal storms up to and including that caused by the 100-year storm, surge of record or storm of record, whichever is greater". The project falls into the VE Zone, meaning the elevation of water will be, as noted on the FEMA map, EL. 13.0 in reference to NAVD88. The entire project falls below this elevation. The project does not alter or affect, in any way, the ability of the adjacent seawall, or waterfront area, to control coastal flooding or impede its ability to prevent coastal storm damage. The CZM Coastal Manual states "may deflect, reflect, and redirect storm waves, affecting adjacent properties, landward areas, and the subject property with wave energy, overwash, and flood waters".

This project has had no adverse effects on the neighboring properties or the channel as a whole in regards to wave action or coastal flooding.

The CZM Coastal Manual also states "When Commissions determine that land subject to coastal storm flowage overlays other resource areas listed in the Regulations, the applicable performance standards for each resource area should be applied and the project should be appropriately conditioned to protect all stated interests". This project, as noted above, meets all of the performance standards for the resource areas.

### C. Other Applicable Standards and Requirements

7. Is this project subject to provisions of the MADEP Stormwater Management Standards?

This project is not subject to the provisions of the MADEP Stormwater Management Standards. The Standards are not applicable to this project since no stormwater is generated and the project will not alter or have any impact to any resource area.

### D. Additional Information

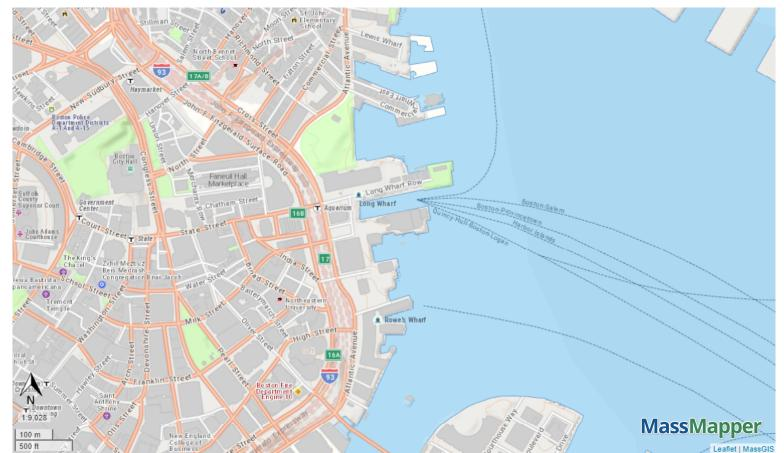
- 1. USGS Map is included in Appendices.
- 2. A site plan with proposed activities is included in the submitted drawing set.
- 3. Method for BVM:

BVM and other resource area boundary delineations were identified by visual observation.

### 4. Plan Information:

Plan Title	2	<u>Date</u>
NOI-01	SITE PLAN	2022
NOI-02	EXISTING CONDITION PLAN	2022
NOI-03	REPAIR DETAILS	2022

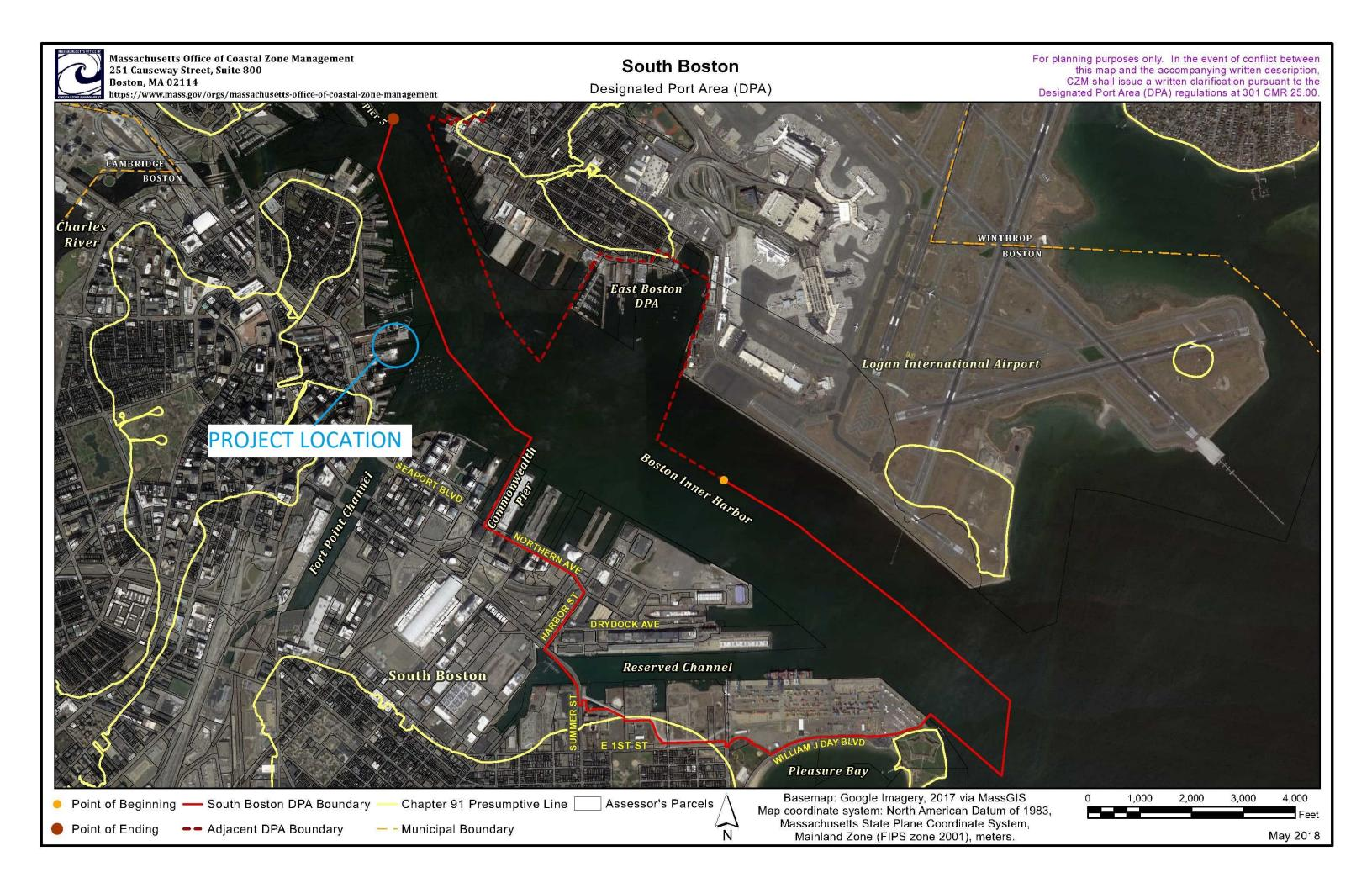
# 7-Endangered Species Map



NHESP Priority Habitats of Rare Species

NHESP Estimated Habitats of Rare Wildlife






## National Flood Hazard Layer FIRMette





### Legend

SEE FIS REPORT FOR DETAILED LEGEND AND INDEX MAP FOR FIRM PANEL LAYOUT



This map complies with FEMA's standards for the use of digital flood maps if it is not void as described below. The basemap shown complies with FEMA's basemap accuracy standards

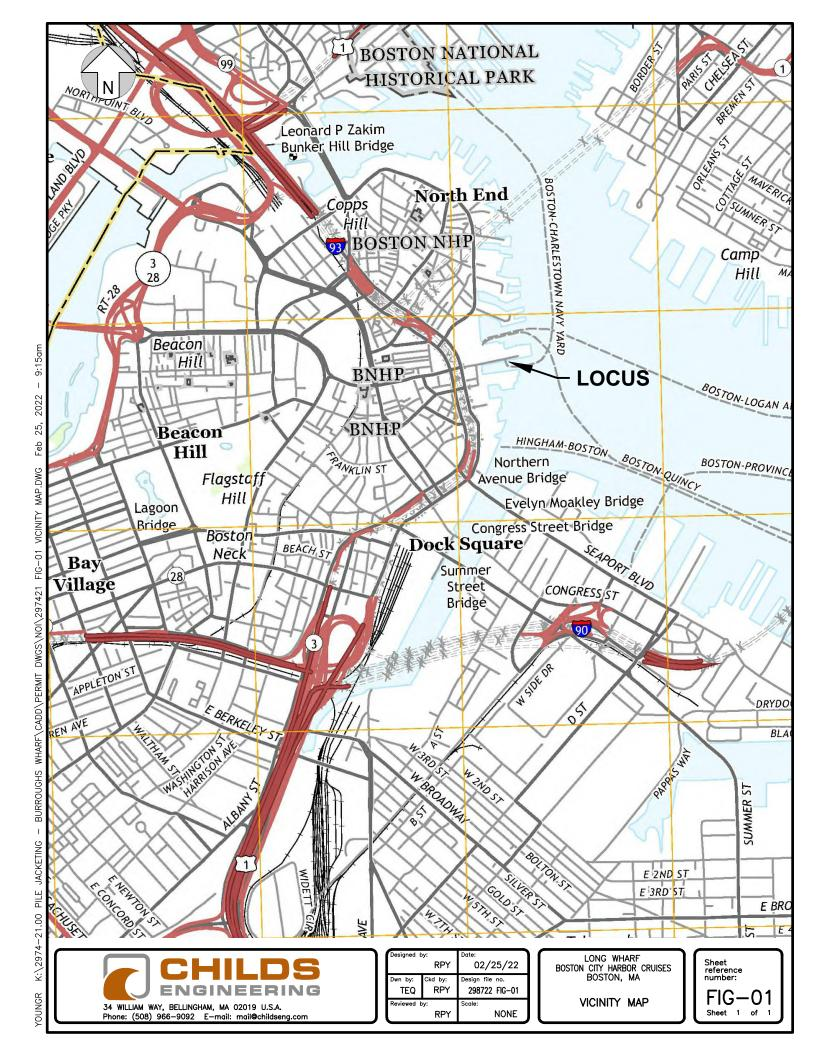
point selected by the user and does not represent

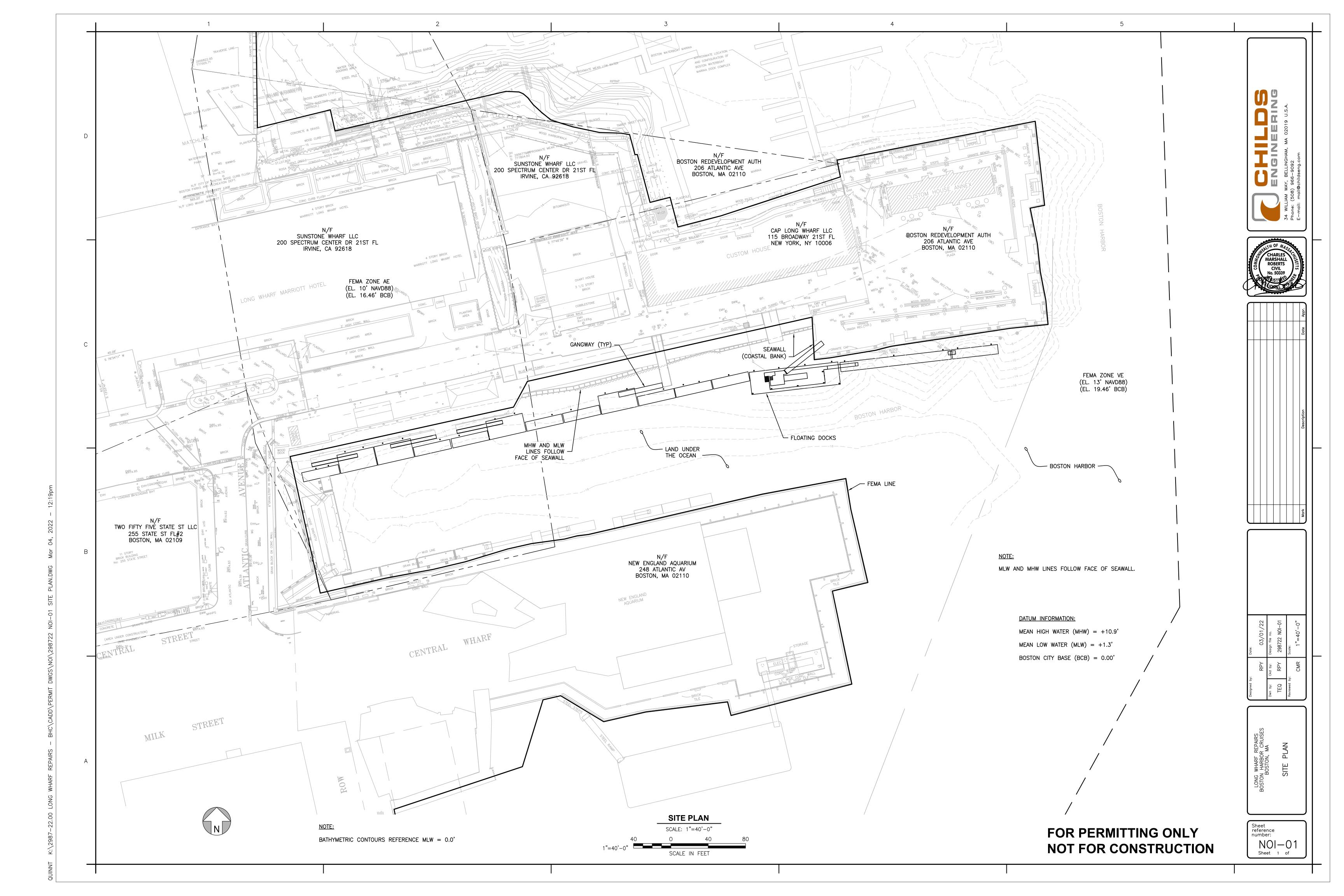
an authoritative property location.

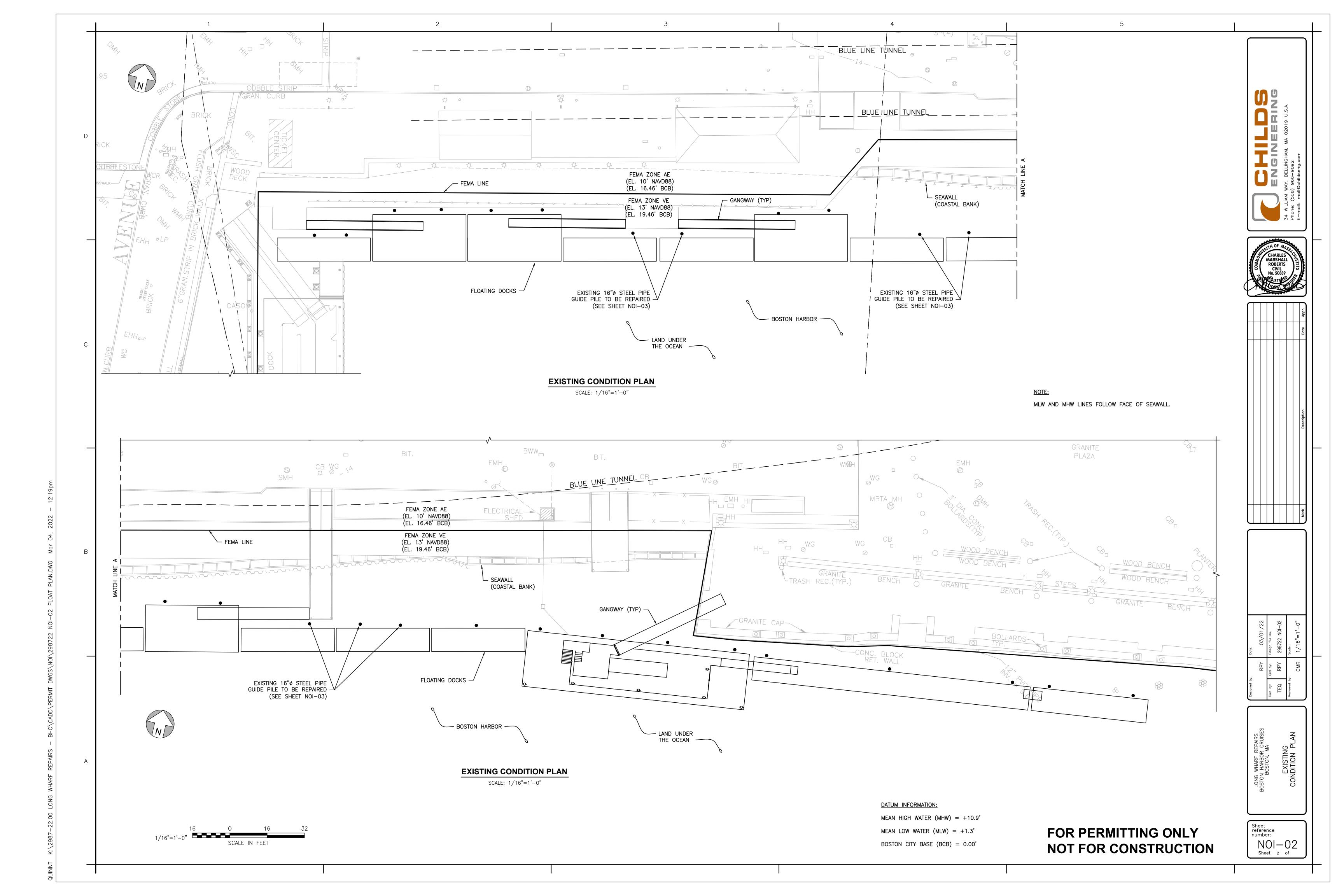
The flood hazard information is derived directly from the authoritative NFHL web services provided by FEMA. This map was exported on 2/25/2022 at 9:11 AM and does not reflect changes or amendments subsequent to this date and time. The NFHL and effective information may change or become superseded by new data over time.

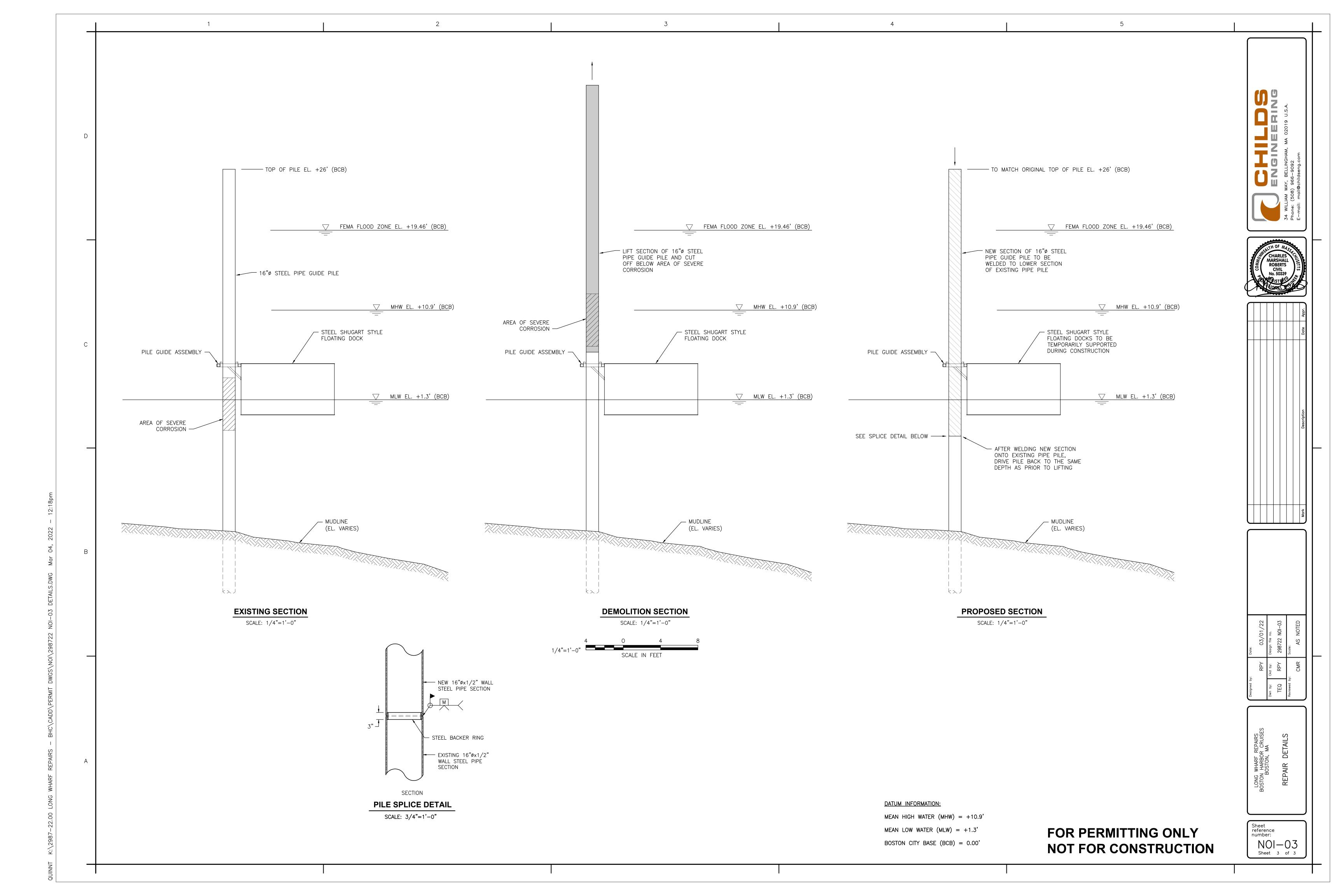
This map image is void if the one or more of the following map elements do not appear: basemap imagery, flood zone labels, legend, scale bar, map creation date, community identifiers, FIRM panel number, and FIRM effective date. Map images for unmapped and unmodernized areas cannot be used for regulatory purposes.

# **APPENDIX B**Project Plans





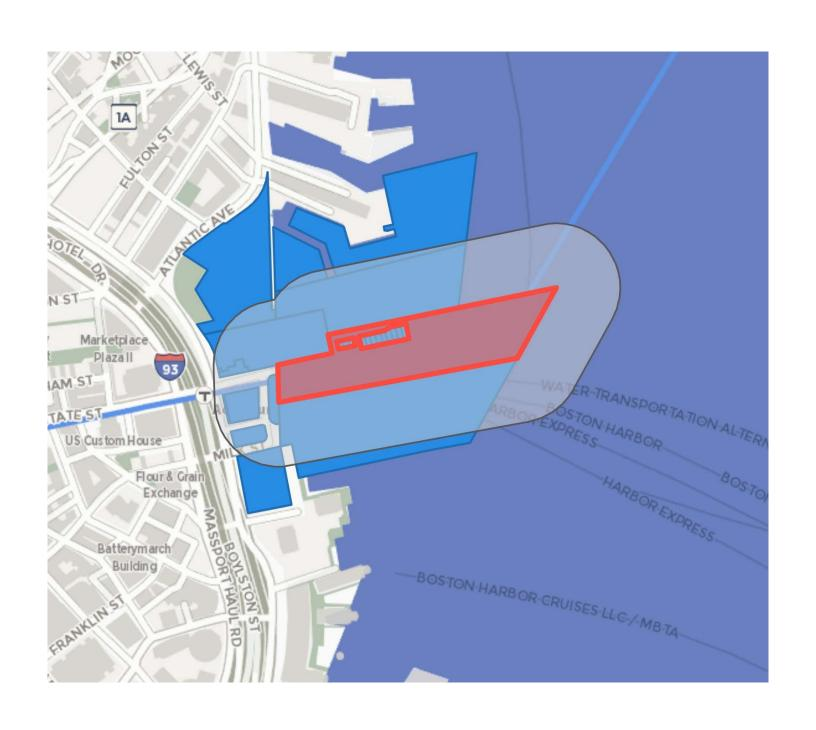




# APPENDIX C Abutters List and Notifications

### LONG WHARF ABUTTERS LIST

OWNER	ADDRESSEE	MAIL_ADDRESS	MAIL_CS	STATE MA	IL_ZIPCODE
CAP LONG WHARF LLC	C/O CAPITAL PROPERTIES	115 BROADWAY 21ST FL	NEW YORK	NY	10006
CITY OF BOSTON		BOSTON CITY HALL	BOSTON	MA	2201
MASSACHUSETTS TURNPIKE AUTHORITY		ATLANTIC AV	BOSTON	MA	2109
TWO FIFTY FIVE STATE ST LLC	C/O JLL	255 STATE ST FL#2	BOSTON	MA	2109
BOSTON REDEVELOPMENT AUTH		1 CITY HALL PLZ	BOSTON	MA	2201
BOSTON REDEVELOPMENT AUTH		206 ATLANTIC AVE	BOSTON	MA	2110
BOSTON BOAT BASIN LLC MASS LLC	C/O CHARLESTOWN MARINA	1 PIER 8 THIRTEENTH ST	CHARLESTOWN	MA	2129
RHDC 70 EAST INIDA LLC	C/O STEVE HOULE	ONE INTERNATIONAL PL STE 4600	BOSTON	MA	2110
MASS BAY TRANSPTN AUTHOR		290 STATE	BOSTON	MA	2109
NEW ENGLAND AQUARIUM		248 ATLANTIC AV	BOSTON	MA	2110
FROG POND FOUNDATION INC		11 KEEWAYDIN DRIVE SUITE 100	SALEM	NH	3079
SUNSTONE WHARF LLC		200 SPECTRUM CENTER DR 21ST FL	IRVINE	CA	92618





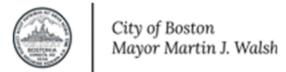


# AFFIDAVIT OF SERVICE FOR ABUTTER NOTIFICATION

# Under the Massachusetts Wetlands Protection Act and Boston Wetlands Ordinance

I, Charlie M. Roberts	, hereby certify under pains and penalties of perjury that that at least
	ublic hearing, I gave notice to abutters in compliance with the second
paragraph of Massachu	setts General Laws Chapter 131, section 40, and the DEP Guide to Abutter
1 0 1	8, 1994, in connection with the following matter:
A Notice of Inter	nt was filed under the Massachusetts Wetlands Protection Act
and/or the Bos	ton Wetlands Ordinance by Boston Harbor Cruises for
Long Wharf Guide F	· ·
located at Old At	antic Ave, Boston, MA
	n For, the list of abutters to whom it was given, and their addresses are
attached to this Affidav	it of Service.
202	
MINE	03/02/2022
Table C. Nosskors	
Mathe // BYNYO	<b>D</b> ate





# NOTIFICATION TO ABUTTERS BOSTON CONSERVATION COMMISSION

In accordance with the Massachusetts Wetlands Protection Act, Massachusetts General Laws Chapter 131, Section 40, and the Boston Wetlands Ordinance, you are hereby notified as an abutter to a project filed with the Boston Conservation Commission.

- A. **Boston Harbor Cruises** has filed a Notice of Intent with the Boston Conservation Commission seeking permission to alter an Area Subject to Protection under the Wetlands Protection Act (General Laws Chapter 131, section 40) and Boston Wetlands Ordinance.
- B. The address of the lot where the activity is proposed is **Old Atlantic Avenue, Boston, MA.**
- C. The project involves repairing the corroded upper portion of the existing steel pipe guide piles which anchor the floating docks. The method of repair is to extract the guide piles as needed, cutting the corroded upper portion of the piles off, welding new pipe pile sections to the existing piles, and driving the piles back to the existing depth.
- D. Copies of the Notice of Intent may be obtained by contacting the Boston Conservation Commission at **CC@boston.gov**.
- E. Copies of the Notice of Intent may be obtained from Charlie Roberts (Representative) at robertsc@childseng.com between the hours of 8am to 4pm, Monday through Friday.
- F. In accordance with the Commonwealth of Massachusetts Executive Order Suspending Certain Provisions of the Open Meeting Law, the public hearing will take place **virtually** at <a href="https://zoom.us/j/6864582044">https://zoom.us/j/6864582044</a>. If you are unable to access the internet, you can call 1-929-205- 6099, enter Meeting ID 686 458 2044 # and use # as your participant ID.
- G. Information regarding the date and time of the public hearing may be obtained from the **Boston Conservation** Commission by emailing <a href="Months:Cocame">CC@boston.gov</a> or calling (617) 635-3850 between the hours of 9 AM to 5 PM, Monday through Friday.

NOTE: Notice of the public hearing, including its date, time, and place, will be published at least five (5) days in advance in the **Boston Herald.** 

NOTE: Notice of the public hearing, including its date, tine, and place, will be posted on <a href="www.boston.gov/public-notices">www.boston.gov/public-notices</a> and in Boston City Hall not less than forty-eight (48) hours in advance.

NOTE: If you would like to provide comments, you may attend the public hearing or send written comments to <a href="Mailto:CC@boston.gov">CC@boston.gov</a> or Boston City Hall, Environment Department, Room 709, 1 City Hall Square, Boston, MA 02201.

NOTE: You also may contact the Boston Conservation Commission or the Department of Environmental Protection Northeast Regional Office for more information about this application or the Wetlands Protection Act. To contact DEP, call: the Northeast Region: (978) 694-3200.





# NOTIFICACIÓN PARA PROPIETARIOS Y/O VECINOS COLINDANTES COMISIÓN DE CONSERVACIÓN DE BOSTON

De conformidad con la Ley de protección de los humedales de Massachusetts, el Capítulo 131, Sección 40 de las Leyes Generales de Massachusetts y la Ordenanza sobre los humedales de Boston, por la presente queda usted notificado como propietario o vecino colindante de un proyectopresentado ante la Comisión de Conservación de Boston.

- A. **Boston Harbor Cruises** ha presentado una solicitud a la Comisión de Conservación de Boston pidiendo permiso para modificar una zona sujeta a protección en virtud de la Ley de protección de los humedales (Leyes generales, capítulo 131, sección 40) y la Ordenanza sobre los humedales de Boston.
- B. La dirección del lote donde se propone la actividad es Old Atlantic Avenue, Boston, MA.
- C. El proyecto consiste en reparar la parte superior oxidada de los pilotes guía de acero existentes que anclan los diques flotantes. Para ello, se extraerán los pilotes guía según sea necesario, y se cortará la parte superior oxidada de los mismos, para luego soldar nuevas secciones de pilotes a los pilotes existentes e hincarlos de nuevo a la profundidad prevista.
- D. Se pueden obtener copias del Aviso de Intención comunicándose con la Comisión de Conservación de Boston en CC@boston.gov.
- E. Las copias de la notificación de intención pueden obtenerse en **Charlie Roberts** (**Representative**) at **robertsc@childseng.com** entre las **8am to 4pm, Monday through Friday**.
- F. De acuerdo con el Decreto Ejecutivo de le Mancomunidad de Massachusetts que suspende ciertas disposiciones de la Ley de reuniones abiertas, la audiencia pública se llevará a cabo virtualmente en https://zoom.us/j/6864582044. Si no puede acceder a Internet, puede llamar al 1-929-205-6099, ingresar ID de reunión 686 458 2044 # y usar # como su ID de participante.
- G. La información relativa a la fecha y hora de la audiencia pública puede solicitarse a la Comisión de Conservación de Boston por correo electrónico a CC@boston.gov o llamando al (617) 635-4416 entre las 9 AM y las 5 PM, de lunes a viernes.

NOTA: La notificación de la audiencia pública, incluida su fecha, hora y lugar, se publicará en el **Boston Herald** con al menos cinco (5) días de antelación.

NOTA: La notificación de la audiencia pública, incluida su fecha, hora y lugar, se publicará en www.boston.gov/public-notices y en el Ayuntamiento de Boston con no menos de cuarenta y ocho (48) horas de antelación. Si desea formular comentarios, puede asistir a la audiencia pública o enviarlos por escrito a CC@boston.gov o al Ayuntamiento de Boston, Departamento de Medio Ambiente, Sala 709, 1 City Hall Square, Boston, MA 02201.

NOTA: También puede comunicarse con la Comisión de Conservación de Boston o con la Oficina Regional del Noreste del Departamento de Protección Ambiental para obtener más información sobre esta solicitud o la Ley de Protección de Humedales. Para comunicarse con el DEP, llame a la Región Noreste: (978) 694-3200.

NOTA: si tiene previsto asistir a la audiencia pública y necesita servicios de interpretación, sírvase informar al personal en CC@boston.gov antes de las 12 PM del día anterior a la audiencia.



### TRANSLATION CERTIFICATE

I, Muneebur Rahman, certify to the best of my knowledge and belief that the following is a true and accurate translation of the below-mentioned document(s) from English to Spanish completed under my supervision this 1st day of March, 2022.

Description of document(s): Abutter's notification

Number of pages: 3

Including --

Translation certificate: 1 page

Translation: 1 page(s) Source: 1 page(s)

**SIGNATURE** 

On this 1st day of March, 2022, before me, the undersigned notary public, personally appeared Muneebur Rahman who proved to me through satisfactory evidence of identification, which was Massachusetts driver's license, to be the person who signed the above statement in my presence.

> JENNIFER CANDIDA BORGES **Notary Public**

Commonwealth of Massachusetts SEAL December 25, 2026



UBLIC'S SIGNA

El proyecto consiste en reparar la parte superior oxidada de los pilotes guía de acero existentes que anclan los diques flotantes. Para ello, se extraerán los pilotes guía según sea necesario, y se cortará la parte superior oxidada de los mismos, para luego soldar nuevas secciones de pilotes a los pilotes existentes e hincarlos de nuevo a la profundidad prevista.





The project involves repairing the corroded upper portion of the existing steel pipe guide piles which anchor the floating docks. The method of repair is to extract the guide piles as needed, cutting the corroded upper portion of the piles off, welding new pipe pile sections to the existing piles, and driving the piles back to the existing depth.





### **BABEL NOTICE**

### English:

**IMPORTANT!** This document or application contains **important information** about your rights, responsibilities and/or benefits. It is crucial that you understand the information in this document and/or application, and we will provide the information in your preferred language at no cost to you. If you need them, please contact us at <a href="mailto:cc@boston.gov">cc@boston.gov</a> or 617-635-3850.

Spanish:

¡IMPORTANTE! Este documento o solicitud contiene <u>información importante</u> sobre sus derechos, responsabilidades y/o beneficios. Es fundamental que usted entienda la información contenida en este documento y/o solicitud, y le proporcionaremos la información en su idioma preferido sin costo alguno para usted. Si los necesita, póngase en contacto con nosotros en el correo electrónico cc@boston.gov o llamando al 617-635-3850.

### Haitian Creole:

**AVI ENPÒTAN!** Dokiman oubyen aplikasyon sa genyen <u>enfòmasyon ki enpòtan</u> konsènan dwa, responsablite, ak/oswa benefis ou yo. Li enpòtan ke ou konprann enfòmasyon ki nan dokiman ak/oubyen aplikasyon sa, e n ap bay enfòmasyon an nan lang ou prefere a, san ou pa peye anyen. Si w bezwen yo, tanpri kontakte nou nan <u>cc@boston.gov</u> oswa 617-635-3850.

#### Traditional Chinese:

**非常重要!**這份文件或是申請表格包含關於您的權利,責任,和/或福利的重要信息。請您務必完全理解 這份文件或申請表格的全部信息,這對我們來說十分重要。我們會免費給您提供翻譯服務。如果您有需要 請聯糸我們的郵箱 <u>cc@boston.gov</u> 電話# 617-635-3850..

### Vietnamese:

**QUAN TRỌNG!** Tài liệu hoặc đơn yêu cầu này chứa **thông tin quan trọng** về các quyền, trách nhiệm và/hoặc lợi ích của bạn. Việc bạn hiểu rõ thông tin trong tài liệu và/hoặc đơn yêu cầu này rất quan trọng, và chúng tôi sẽ cung cấp thông tin bằng ngôn ngữ bạn muốn mà không tính phí. Nếu quý vị cần những dịch vụ này, vui lòng liên lạc với chúng tôi theo địa chỉ **cc@boston.gov** hoặc số điện thoại 617-635-3850.

#### Simplified Chinese:

**非常重要!**这份文件或是申请表格包含关于您的权利,责任,和/或福利的重要信息。请您务必完全理解这份文件或申请表格的全部信息,这对我们来说十分重要。我们会免费给您提供翻译服务。如果您有需要请联糸我们的邮箱 <u>cc@boston.gov</u> 电话# 617-635-3850.

### CITY of BOSTON

Cape Verdean Creole:

**INPURTANTI!** Es dukumentu ó aplikason ten <u>informason inpurtanti</u> sobri bu direitus, rasponsabilidadis i/ó benefísius. È krusial ki bu intendi informason na es dukumentu i/ó aplikason ó nu ta da informason na língua di bu preferênsia sen ninhun kustu pa bó. Si bu prisiza del, kontata-nu na cc@boston.gov ó 617-635-3850.

Arabic:

مهم! يحتوي هذا المستند أو التطبيق على معلومات مهمة حول حقوقك ومسؤولياتك أو فوائدك. من الأهمية أن نقهم المعلومات الواردة في هذا المستند أو التطبيق. سوف نقدم المعلومات بلغتك المفضلة دون أي تكلفة عليك. إذا كنت في حاجة إليها، يرجى الاتصال بنا على cc@boston.gov أو. 617-635

Russian:

**ВАЖНО!** В этом документе или заявлении содержится важная информация о ваших правах, обязанностях и/или льготах. Для нас очень важно, чтобы вы понимали приведенную в этом документе и/или заявлении информацию, и мы готовы бесплатно предоставить вам информацию на предпочитаемом вами языке. Если Вам они нужны, просьба связаться с нами по адресу электронной почты <u>cc@boston.gov</u>, либо по телефону 617-635-3850. Portuguese:

**IMPORTANTE!** Este documento ou aplicativo contém <u>Informações importantes</u> sobre os seus direitos, responsabilidades e/ou benefícios. É importante que você compreenda as informações contidas neste documento e/ou aplicativo, e nós iremos fornecer as informações em seu idioma de preferência sem nenhum custo para você. Se precisar deles, fale conosco: cc@boston.gov ou 617-635-3850.

French:

**IMPORTANT!** Ce document ou cette demande contient des <u>informations importantes</u> concernant vos droits, responsabilités et/ou avantages. Il est essentiel que vous compreniez les informations contenues dans ce document et/ou cette demande, que nous pouvons vous communiquer gratuitement dans la langue de votre choix. Si vous en avez besoin, veuillez nous contacter à cc@boston.gov ou au 617-635-3850.







