

westonandsampson.com

55 Walkers Brook Drive, Suite 100 Reading, MA 01867 tel: 978.532.1900

# Notice of Intent




November 2021

# LOPRESTI DOCK SEDIMENT BORINGS

PREPARED FOR: CITY OF BOSTON PARKS AND RECREATION DEPARTMENT (BPRD)

SUBMITTED TO: BOSTON CONSERVATION COMMISSION





55 Walkers Brook Drive, Suite 100, Reading, MA 01867 Tel: 978.532.1900

November 17, 2021

Boston Conservation Commission 1 City Hall Square, Room 709 Boston, MA 02201-2031

Re: NOI Filing

LoPresti Park Sediment Borings

33 Sumner Street

Dear Members of the Commission:

On behalf of the City of Boston Parks and Recreation Department, Weston & Sampson Engineers, Inc. is hereby enclosing two (2) copies (including original) of the Notice of Intent submittal (including plans) to fulfill the requirements of the Massachusetts Wetlands Protection Act, M.G.L. Chapter 131, Section 40 submittal requirements and the City of Boston submittal requirements. This submittal is a formal Notice of Intent for the geotechnical explorations related to improvements at LoPresti Park.

Appendix A: Project Description
Appendix B: Stormwater Report
Appendix C: Project Maps

Appendix D: Applicable Technical Specifications

Appendix E: Abutters Information
Appendix F: Wetlands Memorandum

Appendix G: Photographs

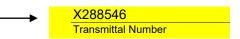
If you have any questions regarding this submittal, please contact me at (978) 532-1900.

Very truly yours,

**WESTON & SAMPSON** 

Alexandra Gaspar Environmental Scientist

#### **Enter your transmittal number**



Your unique Transmittal Number can be accessed online: <a href="http://www.mass.gov/eea/agencies/massdep/service/approvals/transmittal-form-for-payment.html">http://www.mass.gov/eea/agencies/massdep/service/approvals/transmittal-form-for-payment.html</a>

# Massachusetts Department of Environmental Protection Transmittal Form for Permit Application and Payment

<b>1.</b> Please type or print. A separate	A.	Permit Information					
Transmittal Form	WPA Form 3			wetlands			
must be completed		1. Permit Code: 4 to 7 character code from permit instr	ructions	2. Name of Permit	Category		
for each permit application.		geotechnical explorations					
• •		3. Type of Project or Activity					
<b>2.</b> Make your check payable to	R	Applicant Information – Firm or	Individus	al			
the Commonwealth	D.		iiiuiviuu	aı			
of Massachusetts and mail it with a		Boston Parks and Recreation	in an individu				
copy of this form to:	Name of Firm - Or, if party needing this approval is an individual enter name below:     State of Firm - Or, if party needing this approval is an individual enter name below:						
MassDEP, P.O. Box 4062, Boston,				4. MI			
MA 02211.		1010 Massachusetts Avenue, 3 <sup>rd</sup> floor					
• TI : (		5. Street Address					
<b>3.</b> Three copies of this form will be		Boston	MA	02118	617-961-3058		
needed.		6. City/Town	7. State	8. Zip Code	9. Telephone #	10. Ext. #	
Copy 1 - the		Cathy Baker-Eclipse			ipse@cityofboston.ge	OV	
original must		11. Contact Person		12. e-mail address			
accompany your permit application. <b>Copy 2</b> must	C.	Facility, Site or Individual Requir	ring App	roval			
accompany your		LoPresti Park					
fee payment.		Name of Facility, Site Or Individual					
<b>Copy 3</b> should be retained for your		33 Sumner Street					
records		2. Street Address	N // A	00400			
		East Boston 3. City/Town	MA 4. State	02128 5. Zip Code	6. Telephone #	7. Ext. #	
<b>4.</b> Both fee-paying and exempt		3. Gity/Town	4. State	3. Zip Code	o. releptione #	7. EXt. #	
applicants must mail a copy of this	in the second se				ing # (if Known)		
transmittal form to:	D. Application Prepared by (if different from Section B)*						
MassDEP		Weston & Sampson Engineers		•			
P.O. Box 4062 Boston, MA		1. Name of Firm Or Individual					
02211		85 Devonshire Street - 3rd floor					
		2. Address					
* Note:		Boston	MA	02109	857-415-3895		
For BWSC Permits.		3. City/Town	4. State	<ol><li>Zip Code</li></ol>	6. Telephone #	7. Ext. #	
enter the LSP.		Brandon Kunkel		0. I. OD Novel ve (DV	MOO D		
	8. Contact Person 9. LSP Number (BWSC Permits only)						
	E. Permit - Project Coordination						
	1.	Is this project subject to MEPA review?  ylf yes, enter the project's EOEA file number - Environmental Notification Form is submitted	assigned wl				
	_	EOEA File Number					
	۲.	Amount Due					
DEP Use Only	Sp	ecial Provisions:					
Downit No	1.	Fee Exempt (city, town or municipal housing aut			or less).		
Permit No:	2.	There are no fee exemptions for BWSC permits, re.  Hardship Request - payment extensions according					
Rec'd Date:	3. 4.	☐ Alternative Schedule Project (according to 310 CMR 4.02).					
Reviewer:							
		Check Number Dollar A	Amount		Date	-	

tr-formw • rev. 12/17 Page 1 of 1



# WPA Form 3 - Notice of Intent

Massachusetts Wetlands Protection Act M.G.L. c. 131, §40

Prov	Provided by MassDEP:				
MassDEP File Number					
	Document Transaction Number				
	Boston				

City/Town

#### Important:

When filling out forms on the computer, use only the tab key to move your cursor - do not use the return key.





Note: Before completing this form consult your local Conservation Commission regarding any municipal bylaw or ordinance.

#### A. General Information

33 Sumner Street		East Boston	02128
a. Street Address		b. City/Town	c. Zip Code
Latitude and Longitude:		42deg22'11.96"N d. Latitude	71deg2'36.48"W e. Longitude
0105404000			
f. Assessors Map/Plat Number		g. Parcel /Lot Number	
Applicant:			
Cathy		Baker-Eclipse	
a. First Name		b. Last Name	
Boston Parks and Recreat	ion Department		
c. Organization			
1010 Massachusetts Aven	ue, 3rd Floor		
d. Street Address		MA	02110
Boston e. City/Town		MA f. State	02118 g. Zip Code
	17) 326 3256	cathy.baker-eclipse@city	• .
	17) 326-3256 ax Number	j. Email Address	oibosioii.guv
		_	
Property owner (required if	f different from app	licant):	e than one owner
Ryan		Woods	
a. First Name		b. Last Name	
Boston Parks and Recreat	ion Department - C	Commissioner	
c. Organization			
-			
1010 Massachusetts Aven	ue, 3rd Floor		
1010 Massachusetts Aven d. Street Address	ue, 3rd Floor	MA	00440
1010 Massachusetts Aven d. Street Address Boston	ue, 3rd Floor	MA f State	02118
d. Street Address Boston e. City/Town	ue, 3rd Floor	f. State	02118 g. Zip Code
1010 Massachusetts Aven d. Street Address Boston e. City/Town 617-635-4505		f. State ryan.woods@boston.gov	
d. Street Address Boston e. City/Town 617-635-4505 h. Phone Number i. F	ue, 3rd Floor	f. State	
1010 Massachusetts Aven d. Street Address Boston e. City/Town 617-635-4505		f. State ryan.woods@boston.gov	
d. Street Address Boston e. City/Town 617-635-4505 h. Phone Number i. F		f. State ryan.woods@boston.gov	
1010 Massachusetts Aven d. Street Address Boston e. City/Town 617-635-4505 h. Phone Number i. F Representative (if any): Brandon a. First Name	ax Number	f. State ryan.woods@boston.gov j. Email address	
1010 Massachusetts Aven d. Street Address Boston e. City/Town 617-635-4505 h. Phone Number i. F Representative (if any): Brandon a. First Name Weston & Sampson Engin	ax Number	f. State ryan.woods@boston.gov j. Email address  Kunkel	
1010 Massachusetts Aven d. Street Address Boston e. City/Town 617-635-4505 h. Phone Number i. F Representative (if any): Brandon a. First Name Weston & Sampson Engin c. Company	ax Number	f. State ryan.woods@boston.gov j. Email address  Kunkel	
1010 Massachusetts Aven d. Street Address Boston e. City/Town 617-635-4505 h. Phone Number i. F Representative (if any): Brandon a. First Name Weston & Sampson Engin c. Company 85 Devonshire Street - 3rd	ax Number	f. State ryan.woods@boston.gov j. Email address  Kunkel	
1010 Massachusetts Aven d. Street Address Boston e. City/Town 617-635-4505 h. Phone Number i. F Representative (if any): Brandon a. First Name Weston & Sampson Engin c. Company 85 Devonshire Street - 3rd d. Street Address	ax Number	f. State ryan.woods@boston.gov j. Email address  Kunkel b. Last Name	g. Zip Code
1010 Massachusetts Aven d. Street Address Boston e. City/Town 617-635-4505 h. Phone Number i. F Representative (if any): Brandon a. First Name Weston & Sampson Engin c. Company 85 Devonshire Street - 3rd d. Street Address Boston	ax Number	f. State ryan.woods@boston.gov j. Email address  Kunkel b. Last Name	g. Zip Code
1010 Massachusetts Aven d. Street Address Boston e. City/Town 617-635-4505 h. Phone Number i. F Representative (if any): Brandon a. First Name Weston & Sampson Engin c. Company 85 Devonshire Street - 3rd d. Street Address Boston e. City/Town	ax Number	f. State ryan.woods@boston.gov j. Email address  Kunkel b. Last Name  MA f. State	g. Zip Code
1010 Massachusetts Aven d. Street Address Boston e. City/Town 617-635-4505 h. Phone Number i. F Representative (if any): Brandon a. First Name Weston & Sampson Engin c. Company 85 Devonshire Street - 3rd d. Street Address Boston e. City/Town 857-415-3895	eers Floor	f. State ryan.woods@boston.gov j. Email address  Kunkel b. Last Name  MA f. State kunkelb@wseinc.com	g. Zip Code
1010 Massachusetts Aven d. Street Address Boston e. City/Town 617-635-4505 h. Phone Number i. F Representative (if any): Brandon a. First Name Weston & Sampson Engin c. Company 85 Devonshire Street - 3rd d. Street Address Boston e. City/Town 857-415-3895	ax Number	f. State ryan.woods@boston.gov j. Email address  Kunkel b. Last Name  MA f. State	g. Zip Code
1010 Massachusetts Aven d. Street Address Boston e. City/Town 617-635-4505 h. Phone Number i. F Representative (if any): Brandon a. First Name Weston & Sampson Engin c. Company 85 Devonshire Street - 3rd d. Street Address Boston e. City/Town 857-415-3895	eers Floor  Fax Number	f. State ryan.woods@boston.gov j. Email address  Kunkel b. Last Name  MA f. State kunkelb@wseinc.com j. Email address	g. Zip Code
1010 Massachusetts Aven d. Street Address Boston e. City/Town 617-635-4505 h. Phone Number i. F Representative (if any): Brandon a. First Name Weston & Sampson Engin c. Company 85 Devonshire Street - 3rd d. Street Address Boston e. City/Town 857-415-3895 h. Phone Number i. F	eers Floor  Fax Number	f. State ryan.woods@boston.gov j. Email address  Kunkel b. Last Name  MA f. State kunkelb@wseinc.com j. Email address  Transmittal Form):	g. Zip Code  02109 g. Zip Code



# WPA Form 3 – Notice of Intent

Massachusetts Wetlands Protection Act M.G.L. c. 131, §40

Provided by MassDEP:				
MassDEP File Number				
Document Transaction Number				
Boston				
DOSION				
City/Town				
<del>,-</del>				

		City/Town			
A.	General Information (continued)				
	,				
6.	General Project Description:				
	exploratory sediment borings				
7a.	Project Type Checklist: (Limited Project Types see	Section A. 7b.)			
	1. Single Family Home	2. Residential Subdivision			
	3.   Commercial/Industrial	4. Dock/Pier			
	5. Utilities	6. Coastal engineering Structure			
	7. Agriculture (e.g., cranberries, forestry)	8. Transportation			
	9. 🛛 Other				
7b.	Is any portion of the proposed activity eligible to be Restoration Limited Project) subject to 310 CMR 10				
	If yes, describe which limited project applies to this project. (See 310 CMR				
	10.24 and 10.53 for a comp	plete list and description of limited project types)			
	2. Limited Project Type				
	If the proposed activity is eligible to be treated as a	Ecological Restoration Limited Project (310			
	CMR10.24(8), 310 CMR 10.53(4)), complete and a				
	Project Checklist and Signed Certification.				
8.	Property recorded at the Registry of Deeds for:				
	Suffolk				
	a. County	b. Certificate # (if registered land)			
	2791 c. Book	d. Page Number			
	Buffer Zone & Resource Area Impa	<u> </u>			
D.	·				
1.	Buffer Zone Only – Check if the project is locate				
2.	Vegetated Wetland, Inland Bank, or Coastal Re ☐ Inland Resource Areas (see 310 CMR 10.54-10				
	Coastal Resource Areas).				

Check all that apply below. Attach narrative and any supporting documentation describing how the project will meet all performance standards for each of the resource areas altered, including standards requiring consideration of alternative project design or location.



For all projects affecting other Resource Areas, please attach a narrative explaining how the resource area was delineated.

# **Massachusetts Department of Environmental Protection**Bureau of Resource Protection - Wetlands

# WPA Form 3 – Notice of Intent

Massachusetts Wetlands Protection Act M.G.L. c. 131, §40

rovided by MassDEP:				
	MassDEP File Number			
	Document Transaction Number			
	Boston			
	City/Town			

#### B. Buffer Zone & Resource Area Impacts (temporary & permanent) (cont'd)

Resource Area		ce Area	Size of Proposed Alteration	Proposed Replacement (if any		
	а. 🗌	Bank	1. linear feet	2. linear feet		
	b. 🗌	Bordering Vegetated Wetland	1. square feet	2. square feet		
	c. 🗌	Land Under Waterbodies and	1. square feet	2. square feet		
		Waterways	3. cubic yards dredged			
	Resour	ce Area	Size of Proposed Alteration	Proposed Replacement (if any)		
	d. 🗌	Bordering Land Subject to Flooding	1. square feet	2. square feet		
			3. cubic feet of flood storage lost	4. cubic feet replaced		
	e. Isolated Land Subject to Flooding		1. square feet			
			2. cubic feet of flood storage lost	3. cubic feet replaced		
	f. 🗌	f. Riverfront Area 1. Name of Waterway (if available) - specify coastal or inland				
	2.					
	☐ 25 ft Designated Densely Developed Areas only					
		☐ 100 ft New agricultu	ural projects only			
		200 ft All other proje	ects			
	3.	Гotal area of Riverfront Are	a on the site of the proposed projec	square feet		
	4. Proposed alteration of the Riverfront Area:					
	a. total square feet between 100 ft. and 20					
		·		<u>_</u>		
	5. <b>l</b>	Has an alternatives analysi	s been done and is it attached to th	is NOI? Yes No		
	6. \	Was the lot where the activ	ty is proposed created prior to Aug	ust 1, 1996? Yes No		
•		estal Danauras Araga, (Can	240 CMD 40 25 40 25)			

3. 🖂 Coastal Resource Areas: (See 310 CMR 10.25-10.35)

**Note:** for coastal riverfront areas, please complete **Section B.2.f**. above.



## WPA Form 3 - Notice of Intent

Massachusetts Wetlands Protection Act M.G.L. c. 131, §40

rovided by MassDEP:				
	MassDEP File Number			
	Document Transaction Number			
	Boston			
	City/Town			

#### B. Buffer Zone & Resource Area Impacts (temporary & permanent) (cont'd)

Check all that apply below. Attach narrative and supporting documentation describing how the project will meet all performance standards for each of the resource areas altered, including standards requiring consideration of alternative project design or location.

Online Users:
Include your
document
transaction
number
(provided on your
receipt page)
with all
supplementary
information you
submit to the
Department.

4.

5.

Resource Area		Size of Proposed Alteration Proposed Replacement			
а. 🗌	Designated Port Areas	Indicate size under Land Under the Ocean, below			
b. 🔀	Land Under the Ocean	10 1. square feet .6 2. cubic yards dredged			
c. 🗌	Barrier Beach	Indicate size under Coastal Bea	ches and/or Coastal Dunes below		
d. 🗌	Coastal Beaches	1. square feet	2. cubic yards beach nourishment		
e. 🗌	Coastal Dunes	1. square feet	2. cubic yards dune nourishment		
		Size of Proposed Alteration	Proposed Replacement (if any)		
f.	Coastal Banks Rocky Intertidal Shores	I. linear feet     I. square feet			
h. 🗌	Salt Marshes	1. square feet	2. sq ft restoration, rehab., creation		
i. 🗌	Land Under Salt Ponds	1. square feet			
		2. cubic yards dredged			
j. 📙	Land Containing Shellfish	1. square feet			
k. 🗌	Fish Runs	Indicate size under Coastal Ban Ocean, and/or inland Land Unde above	ks, inland Bank, Land Under the er Waterbodies and Waterways,		
		1. cubic yards dredged			
If the p		1. square feet f restoring or enhancing a wetland tered in Section B.2.b or B.3.h abo			
amount here.					
	e feet of BVW	b. square feet of S	Salt Marsh		
☐ Pr	oject Involves Stream Cros	ssings			
a. numb	er of new stream crossings	b. number of repla	acement stream crossings		



# WPA Form 3 – Notice of Intent

Provided by MassDEP:				
	MassDEP File Number			
	Document Transaction Number			
	Boston			
	City/Town			

Ma	assachusetts Wetlands Protection Act M.G.	L. c. 131, §40	Boston City/Town				
C.	C. Other Applicable Standards and Requirements						
	☐ This is a proposal for an Ecological Restoration Limited Project. Skip Section C and complete Appendix A: Ecological Restoration Limited Project Checklists – Required Actions (310 CMR 10.11).						
Stı	eamlined Massachusetts Endangered Spec	ies Act/Wetlands	Protection Act Review				
1.	Is any portion of the proposed project located in Esthe most recent Estimated Habitat Map of State-Lie Natural Heritage and Endangered Species Program Massachusetts Natural Heritage Atlas or go to <a href="http://maps.massgis.state.ma.us/PRI">http://maps.massgis.state.ma.us/PRI</a> EST HAB/v	sted Rare Wetland W n (NHESP)? To view	/ildlife published by the				
	a. Yes No If yes, include proof of n	nailing or hand deliv	very of NOI to:				
	Natural Heritage and E Division of Fisheries at 1 Rabbit Hill Road Westborough, MA 015	nd Wildlife	ogram				
	If yes, the project is also subject to Massachusetts Endangered Species Act (MESA) review (321 CMR 10.18). To qualify for a streamlined, 30-day, MESA/Wetlands Protection Act review, please complete Section C.1.c, and include requested materials with this Notice of Intent (NOI); OR complete Section C.2.f, if applicable. If MESA supplemental information is not included with the NOI, by completing Section 1 of this form, the NHESP will require a separate MESA filing which may take up to 90 days to review (unless noted exceptions in Section 2 apply, see below).						
	c. Submit Supplemental Information for Endangere	ed Species Review*					
	1. Percentage/acreage of property to be a	altered:					
	(a) within wetland Resource Area	percentage/acreage					
	(b) outside Resource Area	percentage/acreage					
	2. Assessor's Map or right-of-way plan of	site					
2.	Project plans for entire project site, including we wetlands jurisdiction, showing existing and propositree/vegetation clearing line, and clearly demarcate	ed conditions, existing					
	(a) Project description (including descripti buffer zone)	on of impacts outside	e of wetland resource area &				

Photographs representative of the site

wpaform3.doc • rev. 6/18/2020 Page 5 of 9

<sup>\*</sup> Some projects **not** in Estimated Habitat may be located in Priority Habitat, and require NHESP review (see <a href="https://www.mass.gov/ma-">https://www.mass.gov/ma-</a> endangered-species-act-mesa-regulatory-review).

Priority Habitat includes habitat for state-listed plants and strictly upland species not protected by the Wetlands Protection Act.

<sup>\*\*</sup> MESA projects may not be segmented (321 CMR 10.16). The applicant must disclose full development plans even if such plans are not required as part of the Notice of Intent process.



# WPA Form 3 – Notice of Intent

Massachusetts Wetlands Protection Act M.G.L. c. 131, §40

rovi	ded by MassDEP:
Ī	MassDEP File Number
Ī	Document Transaction Number
	Boston City/Town

#### C. Other Applicable Standards and Requirements (cont'd)

	(c) MESA filing fee (fee information available at <a href="https://www.mass.gov/how-to/how-to-file-foa-mesa-project-review">https://www.mass.gov/how-to/how-to-file-foa-mesa-project-review</a> ).  Make check payable to "Commonwealth of Massachusetts - NHESP" and <i>mail to NHESP</i> at above address				
	Project	s altering <b>10 or more acres</b> of land, also sub	mit:		
(d) Vegetation cover type map of site  (e) Project plans showing Priority & Estimated Habitat boundaries					
					(f) OR Check One of the Following
	1. Project is exempt from MESA review.  Attach applicant letter indicating which MESA exemption applies. (See 321 CMR 10.14 <a href="https://www.mass.gov/service-details/exemptions-from-review-for-projectsactivities-in-priority-habitat">https://www.mass.gov/service-details/exemptions-from-review-for-projectsactivities-in-priority-habitat</a> ; the NOI must still be sent to NHESP if the project is within estimated habitat pursuant to 310 CMR 10.37 and 10.59.)				
2. Separate MESA review ongoing.  a. NHESP Tracking #  b. Date submitted to					
	3. 🗌	Separate MESA review completed. Include copy of NHESP "no Take" dete Permit with approved plan.	rmination or valid Conservation & Management		
3.	3. For coastal projects only, is any portion of the proposed project located below the mean high water line or in a fish run?				
	a. Not a	applicable – project is in inland resource	area only b. 🛛 Yes 🗌 No		
	If yes, inclu	ude proof of mailing, hand delivery, or ele	ectronic delivery of NOI to either:		
	South Shore the Cape &	e - Cohasset to Rhode Island border, and Islands:	North Shore - Hull to New Hampshire border:		
	Division of Marine Fisheries - Southeast Marine Fisheries Station Attn: Environmental Reviewer 836 South Rodney French Blvd. New Bedford, MA 02744 Email: dmf.envreview-south@mass.gov  Division of Marine Fisheries - North Shore Office Attn: Environmental Reviewer 30 Emerson Avenue Gloucester, MA 01930 Email: dmf.envreview-north@mass.gov				
	Also if yes, the project may require a Chapter 91 license. For coastal towns in the Northeast Region please contact MassDEP's Boston Office. For coastal towns in the Southeast Region, please contact MassDEP's Southeast Regional Office.				
	c. Is	this an aquaculture project?	d. ☐ Yes ☒ No		
	If yes, inclu	ude a copy of the Division of Marine Fish	eries Certification Letter (M.G.L. c. 130, § 57).		

wpaform3.doc • rev. 6/18/2020 Page 6 of 9



#### **Massachusetts Department of Environmental Protection** Bureau of Resource Protection - Wetlands

## WPA Form 3 - Notice of Intent

Massachusetts Wetlands Protection Act M.G.L. c. 131, §40

Prov	ided by MassDEP:
	MassDEP File Number
	Document Transaction Number
	Boston
	City/Town

#### C. Other Applicable Standards and Requirements (cont'd)

	4.	Is any portion of the proposed project within an Area of Critical Environmental Concern (ACEC)?
Online Users: Include your document		a. $\square$ Yes $\boxtimes$ No If yes, provide name of ACEC (see instructions to WPA Form 3 or MassDEP Website for ACEC locations). <b>Note:</b> electronic filers click on Website.
transaction number		b. ACEC
(provided on your receipt page) with all	5.	Is any portion of the proposed project within an area designated as an Outstanding Resource Water (ORW) as designated in the Massachusetts Surface Water Quality Standards, 314 CMR 4.00?
supplementary information you		a. 🗌 Yes 🔀 No
submit to the Department.	6.	Is any portion of the site subject to a Wetlands Restriction Order under the Inland Wetlands Restriction Act (M.G.L. c. 131, § 40A) or the Coastal Wetlands Restriction Act (M.G.L. c. 130, § 105)?
		a. 🗌 Yes 🗵 No
	7.	Is this project subject to provisions of the MassDEP Stormwater Management Standards?
		<ul> <li>a. </li> <li>Yes. Attach a copy of the Stormwater Report as required by the Stormwater Management Standards per 310 CMR 10.05(6)(k)-(q) and check if:</li> <li>1. </li> <li>Applying for Low Impact Development (LID) site design credits (as described in Stormwater Management Handbook Vol. 2, Chapter 3)</li> </ul>
		2. A portion of the site constitutes redevelopment
		3. Proprietary BMPs are included in the Stormwater Management System.
		b. No. Check why the project is exempt:
		1. Single-family house
		2. Emergency road repair
		3. Small Residential Subdivision (less than or equal to 4 single-family houses or less than or equal to 4 units in multi-family housing project) with no discharge to Critical Areas.
	D.	Additional Information
		This is a proposal for an Ecological Restoration Limited Project. Skip Section D and complete Appendix A: Ecological Restoration Notice of Intent – Minimum Required Documents (310 CMR 10.12).
		Applicants must include the following with this Notice of Intent (NOI). See instructions for details.
		<b>Online Users:</b> Attach the document transaction number (provided on your receipt page) for any of the following information you submit to the Department.
		1. Subject to USGS or other map of the area (along with a narrative description, if necessary) containing sufficient information for the Conservation Commission and the Department to locate the site. (Electronic filers may omit this item.)

Plans identifying the location of proposed activities (including activities proposed to serve as a Bordering Vegetated Wetland [BVW] replication area or other mitigating measure) relative

to the boundaries of each affected resource area.

wpaform3.doc • rev. 6/18/2020

2.



# Massachusetts Department of Environmental Protection Bureau of Resource Protection - Wetlands WPA Form 3 - Notice of Intent Massachusetts Wetlands Protection Act M.G.L. c. 131, §40

Prov	ided by MassDEP:
	MassDEP File Number
	Document Transaction Number
	Boston City/Town
	•

### D. Additional Information (cont'd)

D.	Aaa	itional information (confd)			
3. A Identify the method for BVW and other resource area boundary delineations (MassDEP Field Data Form(s), Determination of Applicability, Order of Resource Area Delineation, and attach documentation of the methodology.					
	4. 🛛	List the titles and dates for all plans and oth	er materials submitted wit	h this NOI.	
	Lol	Presti Park Sediment Borings			
	a. F	lan Title			
		eston & Sampson	Brandon Kunkel, RLA		
		repared By	c. Signed and Stamped by		
		vember, 2021	1"=10'		
	d. F	inal Revision Date	e. Scale		
	f. A	dditional Plan or Document Title		g. Date	
	5.	If there is more than one property owner, pl listed on this form.	ease attach a list of these	· ·	
	6.	Attach proof of mailing for Natural Heritage	and Endangered Species	Program, if needed.	
	7. 🛛	Attach proof of mailing for Massachusetts D	oivision of Marine Fisheries	s, if needed.	
	8. 🛛	Attach NOI Wetland Fee Transmittal Form			
	9. X Attach Stormwater Report, if needed.				
Ε.	Fees				
	1. 🛚	Fee Exempt: No filing fee shall be assessed of the Commonwealth, federally recognized authority, or the Massachusetts Bay Transp	Indian tribe housing author		
		ants must submit the following information (in ansmittal Form) to confirm fee payment:	addition to pages 1 and 2	of the NOI Wetland	
	2. Munic	pal Check Number	3. Check date		
	4. State	Check Number	5. Check date		
	6. Payor	name on check: First Name	7. Payor name on check:	Last Name	

Page 8 of 9 wpaform3.doc • rev. 6/18/2020



#### WPA Form 3 – Notice of Intent

Massachusetts Wetlands Protection Act M.G.L. c. 131, §40

ro	vided by MassDEP:
	MassDEP File Number
	Document Transaction Number
(40)	Boston
	City/Town

#### F. Signatures and Submittal Requirements

I hereby certify under the penalties of perjury that the foregoing Notice of Intent and accompanying plans, documents, and supporting data are true and complete to the best of my knowledge. I understand that the Conservation Commission will place notification of this Notice in a local newspaper at the expense of the applicant in accordance with the wetlands regulations, 310 CMR 10.05(5)(a).

I further certify under penalties of perjury that all abutters were notified of this application, pursuant to the requirements of M.G.L. c. 131, § 40. Notice must be made by Certificate of Mailing or in writing by hand delivery or certified mail (return receipt requested) to all abutters within 100 feet of the property line of the project location.

athum	11/18/21
1. Signature of Applicant	2. Date
Man	11/18/21
3. Signature of Property Owner (if different)	4. Date
Total Muxx	11/18/21
5. Signature of Representative (if any)	6. Date

#### For Conservation Commission:

Two copies of the completed Notice of Intent (Form 3), including supporting plans and documents, two copies of the NOI Wetland Fee Transmittal Form, and the city/town fee payment, to the Conservation Commission by certified mail or hand delivery.

#### For MassDEP

One copy of the completed Notice of Intent (Form 3), including supporting plans and documents, one copy of the NOI Wetland Fee Transmittal Form, and a **copy** of the state fee payment to the MassDEP Regional Office (see Instructions) by certified mail or hand delivery.

#### Other

If the applicant has checked the "yes" box in any part of Section C, Item 3, above, refer to that section and the Instructions for additional submittal requirements.

The original and copies must be sent simultaneously. Failure by the applicant to send copies in a timely manner may result in dismissal of the Notice of Intent.



#### Massachusetts Department of Environmental Protection

Bureau of Resource Protection - Wetlands

#### **NOI Wetland Fee Transmittal Form**

Massachusetts Wetlands Protection Act M.G.L. c. 131, §40

#### Important: When filling out forms on the computer, use only the tab key to move your cursor - do not use the return key.





A. Applicant Ir	nformation						
1. Location of Proje	ot:						
33 Sumner Stree	į	Boston					
a. Street Address		b. City/Town					
exempt		exempt					
c. Check number		d. Fee amount					
2. Applicant Mailing	Address:						
Cathy		Baker-Eclipse					
a. First Name		b. Last Name					
Boston Parks and	Recreation Department						
c. Organization	•						
1010 Massachus	1010 Massachusetts Avenue, 3rd Floor						
d. Mailing Address							
Boston		MA 0211					
e. City/Town		f. State	g. Zip Code				
617-961-3058	617-326-3256	cathy.baker-eclipse@cityo	cathy.baker-eclipse@cityofboston.gov				
h. Phone Number	i. Fax Number	j. Email Address	<u> </u>				
3. Property Owner (	Property Owner (if different):						
Ryan		Woods					
a. First Name		b. Last Name					
Boston Parks and	Boston Parks and Recreation Department, Commissioner						
c. Organization	•						
1010 Massachus	1010 Massachusetts Avenue, 3rd Floor						
d. Mailing Address	·						
Boston		MA	02118				
e. City/Town		f. State	g. Zip Code				
617-635-4505		ryan.woods@boston.gov					

To calculate filing fees, refer to the category fee list and examples in the instructions for filling out WPA Form 3 (Notice of Intent).

#### B. Fees

h. Phone Number

Fee should be calculated using the following process & worksheet. *Please see Instructions before filling out worksheet.* 

i. Email Address

Step 1/Type of Activity: Describe each type of activity that will occur in wetland resource area and buffer zone.

Step 2/Number of Activities: Identify the number of each type of activity.

i. Fax Number

Step 3/Individual Activity Fee: Identify each activity fee from the six project categories listed in the instructions.

**Step 4/Subtotal Activity Fee:** Multiply the number of activities (identified in Step 2) times the fee per category (identified in Step 3) to reach a subtotal fee amount. Note: If any of these activities are in a Riverfront Area in addition to another Resource Area or the Buffer Zone, the fee per activity should be multiplied by 1.5 and then added to the subtotal amount.

Step 5/Total Project Fee: Determine the total project fee by adding the subtotal amounts from Step 4.

**Step 6/Fee Payments:** To calculate the state share of the fee, divide the total fee in half and subtract \$12.50. To calculate the city/town share of the fee, divide the total fee in half and add \$12.50.



#### **Massachusetts Department of Environmental Protection**

Bureau of Resource Protection - Wetlands

#### **NOI Wetland Fee Transmittal Form**

Massachusetts Wetlands Protection Act M.G.L. c. 131, §40

3. Fees (continued)			
Step 1/Type of Activity	Step 2/Number of Activities	Step 3/Individual Activity Fee	Step 4/Subtotal Activity Fee
exempt			exempt
			· -
			-
	Step 5/To	tal Project Fee:	exempt
	Step 6/l	Fee Payments:	
	Total I	Project Fee:	exempt a. Total Fee from Step 5
	State share	of filing Fee:	exempt b. 1/2 Total Fee less \$12.50
	City/Town share	of filling Fee:	exempt c. 1/2 Total Fee <b>plus</b> \$12.50

#### C. Submittal Requirements

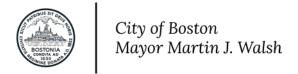
a.) Complete pages 1 and 2 and send with a check or money order for the state share of the fee, payable to the Commonwealth of Massachusetts.

Department of Environmental Protection Box 4062 Boston, MA 02211

b.) **To the Conservation Commission:** Send the Notice of Intent or Abbreviated Notice of Intent; a **copy** of this form; and the city/town fee payment.

**To MassDEP Regional Office** (see Instructions): Send a copy of the Notice of Intent or Abbreviated Notice of Intent; a **copy** of this form; and a **copy** of the state fee payment. (E-filers of Notices of Intent may submit these electronically.)





# INSTRUCTIONS FOR COMPLETING APPLICATION NOTICE OF INTENT – BOSTON NOI FORM

The Boston Notice of Intent Form is intended to be a supplement to the WPA Form 3 detailing impacts to locally designated wetland resource areas and buffer zones. Please read these instructions for assistance in completing the Notice of Intent application form. These instructions cover certain items on the Notice of Intent form that are not self-explanatory.

#### **INSTRUCTIONS TO SECTION B: BUFFER ZONE AND RESOURCE AREA IMPACTS**

<u>Item 1. Buffer Zone Only</u>. If you check the Buffer Zone Only box in this section you are indicating that the project is entirely in the Buffer Zone to a resource area *under both* the Wetlands Protection Act and Boston Wetlands Ordinance. If so, skip the remainder of Section B and go directly to Section C. Do not check this box if the project is within the Waterfront Area.

<u>Item 2</u>. The **boundaries of coastal resource areas** specific to the Ordinance can be found in Section II of the Boston Wetlands Regulations. You must also include the size of the proposed alterations (and proposed replacement areas) in each resource area.

<u>Item 3</u>. The **boundaries of inland resource areas** specific to the Ordinance can be found in Section II of the Boston Wetlands Regulations. You must also include the size of the proposed alterations (and proposed replacement areas) in each resource area.

#### INSTRUCTIONS TO SECTION C: OTHER APPLICABLE STANDARDS AND REQUIREMENTS

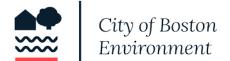
<u>Item 1. Rare Wetland Wildlife Habitat</u>. Except for Designated Port Areas, no work (including work in the Buffer Zone) may be permitted in any resource area that would have adverse effects on the habitat of rare, "state-listed" vertebrate or invertebrate animal species.

The most recent Estimated Habitat Map of State-Listed Rare Wetland Wildlife is published by the Natural Heritage and Endangered Species Program (NHESP). See: <a href="http://maps.massgis.state.ma.us/PRI\_EST\_HAB/viewer.htm">http://maps.massgis.state.ma.us/PRI\_EST\_HAB/viewer.htm</a> or the Massachusetts Natural Heritage Atlas.

If any portion of the proposed project is located within Estimated Habitat, the applicant must send the Natural Heritage Program, at the following address, a copy of the Notice of Intent by certified mail or priority mail (or otherwise sent in a manner that guarantees delivery within two days), no later than the date of the filing of the Notice of Intent with the Conservation Commission.

Evidence of mailing to the Natural Heritage Program (such as Certified Mail Receipt or Certificate of Mailing for Priority Mail) must be submitted to the Conservation Commission along with the Notice of Intent.

Natural Heritage and Endangered Species Program
Division of Fisheries and Wildlife
1 Rabbit Hill Road
Westborough, MA 01581-3336
508.792.7270



#### NOTICE OF INTENT APPLICATION FORM

Boston File Number

Boston Wetlands Ordinance

City of Boston Code, Ordinances, Chapter 7-1.4

MassDEP File Number

#### A. GENERAL INFORMATION

1. Project Loca	ition			
33 Sumner Stree	et	Bosto	n	02128
a. Street Address		b. City/To	own	c. Zip Code
0105404000				
f. Assessors Map/Pl	lat Number	g. Parcel ,	/Lot Number	
2. Applicant				
Cathy	Baker-Ecl	pse Bosto	n Parks and Recr	eation Dept.
a. First Name	b. Last Name	c. Com	npany	•
1010 Massachus	setts Avenue, 3rd	d Floor		
d. Mailing Address				
Dantan		N 4 A	00440	
Boston e. City/Town		<u>MA</u> f. State	02118 g. Zi	p Code
(617) 961-3058	(617) 326-	3256 cathy hak	er-eclipse@cityofl	hoston dov
h. Phone Number	i. Fax Number	• • • • • • • • • • • • • • • • • • •		Joston.gov
3. Property Ow Ryan a. First Name 1010 Massachus d. Mailing Address  Boston e. City/Town	Woods Bos b. Last Name	02118 f. State	g. Zip Co	
617-415-3895 h. Phone Number	i. Fax Number	ryan.woods@ j. Email address	boston.gov	
□ Check if m  (If there is more than o	ore than one owne			
4. Representat	ive (if any)			
Brandon	Kunkel	Weston & Sampson		
a. First Name	b. Last Name	c. Company	,	
85 Devonshire St	reet - 3rd Floor			
Boston		MA	02109	
e. City/Town		f. State	g. Zip Co	ode
857-415-3895		kunkelb@v	wseinc.com	
h. Phone Number	i. Fax Number	j. Email address		

# City of Boston Environment

#### NOTICE OF INTENT APPLICATION FORM

Boston File Number

Boston Wetlands Ordinance

City of Boston Code, Ordinances, Chapter 7-1.4

MassDEP File Number

	5. Is any portion of the proposed project jurisdictional under the Massachusetts Wetlands Protection Act M.G.L. c. 131 §40?				
		ŭ Yes			□ No
	If y	res, please file the WPA Form 3 - Notice of Inte	ent w	ith t	this form
	6.	General Information			
-	Ex	ploratory sediment borings			
_					
_					
	7.	Project Type Checklist			
		a. 🗅 Single Family Home	b.		Residential Subdivision
		c. 🗖 Limited Project Driveway Crossing	d.		Commercial/Industrial
		e. Dock/Pier	f.		Utilities
		g. 🗖 Coastal Engineering Structure	h.		Agriculture – cranberries, forestry
		i.   Transportation	j.	¥	Other
	8.	Property recorded at the Registry of Deeds			
Su	ffoll	k		734	
07		County	b. 1	Page	Number
27	_	Book	d. (	Certif	ficate # (if registered land)
	9.	Total Fee Paid			
e	xen	nnt			
_		Total Fee Paid b. State Fee Paid			c. City Fee Paid
В.		BUFFER ZONE & RESOURCE AREA IMPACT	S		
	Buf	ffer Zone Only - Is the project located only in t	the E	Buffe	er Zone of a resource area protected by
	the	Boston Wetlands Ordinance?  Yes			⊠ No
	1.	Coastal Resource Areas			



#### NOTICE OF INTENT APPLICATION FORM

Boston File Number Boston Wetlands Ordinance

City of Boston Code, Ordinances, Chapter 7-1.4 MassDEP File Number

herein and what is the status of such permits, variances, or approvals?	Re	esource Area	Area Size	Proposed <u>Alteration*</u>	Proposed Migitation
25-foot Waterfront Area   O   Square feet		Coastal Flood Resilience Zone	0		
100-foot Salt Marsh Area   Square feet   S		25-foot Waterfront Area	•	Square feet	Square feet
Resource Area  Resource Area  Resource Area  Inland Flood Resilience Zone  Isolated Wetlands  Vernal Pool  Vernal Pool Habitat (vernal pool + 100 ft. upland area)  Vernal Pool Waterfront Area  Riverfront Area  Resource Area  Resource Area Size Alteration*  Square feet S	П		Square feet 0	Square feet	Square feet
Resource Area  Resource Area Size Rouare feet Square feet Riverfront Area OSquare feet Square feet Riverfront Area OSquare feet Square feet Square feet Square feet	_	100 Jobt Butt Marsh Area	 Square feet	Square feet	Square feet
Resource Area   Resource Area Size   Proposed Alteration*   Proposed		Riverfront Area	0		
Inland Flood Resilience Zone   Square feet	2.	Inland Resource Areas			
Isolated Wetlands	Re	esource Area		-	-
Isolated Wetlands  Osquare feet Square feet Square feet  Vernal Pool  Vernal Pool Habitat (vernal pool + 100 ft. upland area)  Square feet Square feet Square feet  Square feet  Square feet Square feet  Square feet  Square feet Square feet  Square feet		Inland Flood Resilience Zone			
Vernal Pool  Vernal Pool  Vernal Pool Habitat (vernal pool + 100 ft. upland area)  Square feet			Square feet	Square feet	Square feet
□ Vernal Pool  □ Vernal Pool Habitat (vernal pool + 100 ft. upland area)  □ 25-foot Waterfront Area  □ Riverfront Area  □ Riverfront Area  □ O Square feet Square		Isolated Wetlands	0	Gf.	Carrana fact
□ Vernal Pool Habitat (vernal pool + 100 ft. upland area)  □ 25-foot Waterfront Area  □ Riverfront Area  □ Riverfront Area  □ O Square feet O	П	Vernal Pool	. ,	Square jeet	Square Jeet
□ Vernal Pool Habitat (vernal pool + 100 ft. upland area)  □ 25-foot Waterfront Area  □ Riverfront Area  □ Riverfront Area  □ O Square feet O Square feet Square	_	VCI IIII I OOI		Square feet	Square feet
Square feet 0 Sq		Vernal Pool Habitat (vernal pool + 100 ft. upland area)		. ,	
Riverfront Area  Riverfront Area  Square feet  Orther applicable standards & required for the proposed activity described herein and what is the status of such permits, variances, or approvals?			Square feet	Square feet	Square feet
Riverfront Area  One Square feet  OTHER APPLICABLE STANDARDS & REQUIREMENTS  1. What other permits, variances, or approvals are required for the proposed activity described herein and what is the status of such permits, variances, or approvals?		25-foot Waterfront Area	<del></del>		
Square feet Square feet Square feet Square feet  OTHER APPLICABLE STANDARDS & REQUIREMENTS  1. What other permits, variances, or approvals are required for the proposed activity described herein and what is the status of such permits, variances, or approvals?			Square feet	Square feet	Square feet
OTHER APPLICABLE STANDARDS & REQUIREMENTS  1. What other permits, variances, or approvals are required for the proposed activity described herein and what is the status of such permits, variances, or approvals?		Riverfront Area	O Savara faat	Saugra fact	Savara foot
1. What other permits, variances, or approvals are required for the proposed activity described herein and what is the status of such permits, variances, or approvals?				Square jeet	Square jeet
herein and what is the status of such permits, variances, or approvals?		OTHER APPLICABLE STANDARDS & REQUIREMEN	TS		
None				sed activity des	cribed
	No	ne			

C.

# City of Boston Environment


#### NOTICE OF INTENT APPLICATION FORM

Boston File Number

Boston Wetlands Ordinance City of Boston Code, Ordinances, Chapter 7-1.4

MassDEP File Number

2.	indi pub hab	icat olish oitat	ted on ned by t maps	n of the proposed project located in Estimated Habithe most recent Estimated Habitat Map of State-Listhe Natural Heritage and Endangered Species Programes, see the Massachusetts Natural Heritage Atlas or gov.mass.gov/dfwele/dfw/nhesp/nhregmap.htm.	sted Rare Wetland Wildlife ram (NHESP)? To view
		Ye	s	xa No	
If yes	, the	pr	oject i	s subject to Massachusetts Endangered Species Act	(MESA) review (321 CMR 10.18).
	A.	Su	bmit S	supplemental Information for Endangered Species	Review
				Percentage/acreage of property to be altered:	
				(1) within wetland Resource Area	percentage/acreage
				(2) outside Resource Area	percentage/acreage
				Assessor's Map or right-of-way plan of site	F
3.	Is a	ny	portio	n of the proposed project within an Area of Critical	Environmental Concern?
		Ye	S	⊠ No	
If y	es, p	orov	ide th	e name of the ACEC:	
4.		_	propos irds?	sed project subject to provisions of the Massachuset	ts Stormwater Management
	Ī	X	Yes. A	ttach a copy of the Stormwater Checklist & Stormwat	er Report as required.
				Applying for a Low Impact Development (LID) site de	esign credits
				A portion of the site constitutes redevelopment	
				Proprietary BMPs are included in the Stormwater ${\bf M}$	lanagement System
		_	No. Cl	neck below & include a narrative as to why the project	t is exempt
				Single-family house	
				Emergency road repair	
				Small Residential Subdivision (less than or equal to 4 than or equal to 4 units in a multifamily housing pro Critical Areas	
5.	Is tl	he լ	propos	sed project subject to Boston Water and Sewer Com	mission Review?
		Ye	S	ŭ No	



#### NOTICE OF INTENT APPLICATION FORM

Boston File Number

**Boston Wetlands Ordinance** 

City of Boston Code, Ordinances, Chapter 7-1.4

MassDEP File Number

#### D. SIGNATURES AND SUBMITTAL REQUIREMENTS

I hereby certify under the penalties of perjury that the foregoing Notice of Intent and accompanying plans, documents, and supporting data are true and complete to the best of my knowledge. I understand that the Conservation Commission will place notification of this Notice in a local newspaper at the expense of the applicant in accordance with the Wetlands Protection Ordinance.

athmin	4/18/21
Signature of Applicant	Date
(1/45-1/1	11/18/21
Signature of Property Owner (if different)	Date
In Mul	11/18/21
Signature of Representative (if any)	Date



#### PROJECT DESCRIPTION

#### **Background**

The existing pier at LoPresti Park, located at 33 Sumner Street at the intersection of Border Street in East Boston, sits within the Boston Harbor waterfront overlooking both Downtown Boston and Charlestown. The Park offers multiple public amenities, including walking, picnicking, basketball courts, a soccer field, playground, and a pier offering views of the city, and a platform for fishing.

This Notice of Intent is for exploratory sediment borings to aid in the design and engineering of a small boat and kayak dock to be constructed off the existing pier. The proposed dock will be publicly accessible for sailing and kayaking and is a collaborative project between the Boston Parks and the Piers Park Sailing Center.

The final dock design will be permitted separately in the future, The sediment borings will provide critical information that will inform the design moving forward.

#### Site Description

The area in which the exploratory borings will take place are located completely within Boston Harbor.

#### Scope of Work

The scope of work for this filing includes the Project-specific subsurface soil boring explorations required to evaluate the depth of any sediment fill and organic materials below the harbor bottom to inform design and engineering of the dock's pile support system. Borings are expected to take one week.

To obtain the sediment borings, the driller will work within Boston Harbor from a 40 x 15-foot barge that will launch from SPS New England in Everett, MA. We propose to drill up to four borings to depths up to 70 feet below the mudline. During drilling, the barge will be secured by three spud piers (approx. 4-inch-diameter metal post with an 8-inch to 12-inch spread support foot) from the edge of the barge to the harbor floor. Drilling will be performed from the barge deck with an ATV-mounted drill rig advancing 4-inch-diameter casing through the water column into the underlying sediment. This will enable extraction of the sediment through the casing using a split-spoon sampler and thin-walled steel tubes up to the barge deck. The casing will fully contain the extracted materials (much like a straw) and minimize the risk of sediment turbidity within the water column.

The sediment cuttings and drill water pulled through the casing and onto the barge will be completely contained in a tub on the barge. At the conclusion of the drilling program, the soils cuttings and drill water will be placed in drums for off-site disposal. No material pulled from the borings will be re-introduced into the water. The remaining 4" diameter holes will naturally fill once the casing is removed.

Due to the required boring depths, this drilling method was selected to be the most cost effective and low-impact method for obtaining the necessary sample information.

#### **Environmental Considerations**

#### Land Under Ocean

Land Under Ocean (LUO) is a resource area regulated by the Massachusetts Wetland Protection Act, (WPA). LUO is defined in 310 CMR 10.25 (2) as "land extending from the mean low water line seaward to the boundary of the municipality's jurisdiction and includes land under estuaries". Based on the most recent Metonic cycle at the closest tidal datum (Boston Datum 8443970) the Mean Low Water Line is located at -5.2ft (5.16).

Approximately 10-square feet of Land Under Ocean (LUO) will be temporarily impacted as part of this project due to the Casings for borings and the anchoring spud piles for the barge. Each standard for work to Land Under Ocean (Per 310 CMR 10.25 (3) through (7) shall apply:

- (3) Improvement dredging for navigational purposes affecting land under the ocean shall be designed and carried out using the best available measures so as to minimize adverse effects on such interests caused by changes in:
  - (a) bottom topography which will result in increased flooding or erosion caused by an increase in the height or velocity of waves impacting the shore.
  - (b) sediment transport processes which will increase flood or erosion hazards by affecting the natural replenishment of beaches.
  - (c) water circulation which will result in an adverse change in flushing rate, temperature, or turbidity levels; or
  - (d) marine productivity which will result from the suspension or transport of pollutants, the smothering of bottom organisms, the accumulation of pollutants by organisms, or the destruction of marine fisheries habitat or wildlife habitat.

This project does not involve improvement dredging for navigational purposes.

(4) Maintenance dredging for navigational purposes affecting land under the ocean shall be designed and carried out using the best available measures so as to minimize adverse effects on such interests caused by changes in marine productivity which will result from the suspension or transport of pollutants, increases in turbidity, the smothering of bottom organisms, the accumulation of pollutants by organisms, or the destruction of marine fisheries habitat or wildlife habitat.

This project does not involve maintenance dredging for navigational purposes.

(5) Projects not included in 310 CMR 10.25(3) or (4) which affect nearshore areas of land under the ocean shall not cause adverse effects by altering the bottom topography so as to increase storm damage or erosion of coastal beaches, coastal banks, coastal dunes, or salt marshes.

The work being performed is considered temporary and minimal and will not have significant adverse effects on the land under ocean resource area.

- (6) Projects not included in 310 CMR 10.25(3) which affect land under the ocean shall if water-dependent be designed and constructed, using best available measures, so as to minimize adverse effects, and if non-water-dependent, have no adverse effects, on marine fisheries habitat or wildlife habitat caused by:
  - (a) alterations in water circulation;
  - (b) destruction of eelgrass (Zostera marina) or widgeon grass (Rupia maritina) beds:
  - (c) alterations in the distribution of sediment grain size;
  - (d) changes in water quality, including, but not limited to, other than natural fluctuations in the level of dissolved oxygen, temperature or turbidity, or the addition of pollutants; or
  - (e) alterations of shallow submerged lands with high densities of polychaetes, mollusks or macrophytic algae.

This work is considered water dependent. The best available measures shall be utilized throughout construction to prevent any adverse effects. There will be no alteration to items g-e that are mentioned above.

(7) Notwithstanding the provisions of 310 CMR 10.25(3) through (6), no project may be permitted which will have any adverse effect on specified habitat sites of rare vertebrate or invertebrate species, as identified by procedures established under 310 CMR 10.37

There are no specified habitat sites identified within the work area.

#### Climate Change & Resiliency Discussion

As this project is only impacting 10 square feet of Land Under Water, it is not anticipated that there will be any impact to Boston climate change and resiliency goals. The information collected from these sediment borings will be used to effectively design a dock at LoPresti Park. During the design phase, the dock will be designed with Boston's climate change and resiliency goals in mind.

\\wse03.local\\WSE\\Projects\\MA\\Boston MA\\Park Overview Engineering Services ENG21-0493\\Eng1-0493\\Task Order No. 10 (Phase 10) LoPresti Boat Dock Design\\Permitting\\NOI\\Appendix A - Project Description\\PROJECT DESCRIPTION.doc





#### **Massachusetts Department of Environmental Protection**

Bureau of Resource Protection - Wetlands Program

# **Checklist for Stormwater Report**

#### A. Introduction

Important: When filling out forms on the computer, use only the tab key to move your cursor - do not use the return key.





A Stormwater Report must be submitted with the Notice of Intent permit application to document compliance with the Stormwater Management Standards. The following checklist is NOT a substitute for the Stormwater Report (which should provide more substantive and detailed information) but is offered here as a tool to help the applicant organize their Stormwater Management documentation for their Report and for the reviewer to assess this information in a consistent format. As noted in the Checklist, the Stormwater Report must contain the engineering computations and supporting information set forth in Volume 3 of the Massachusetts Stormwater Handbook. The Stormwater Report must be prepared and certified by a Registered Professional Engineer (RPE) licensed in the Commonwealth.

The Stormwater Report must include:

- The Stormwater Checklist completed and stamped by a Registered Professional Engineer (see page 2) that certifies that the Stormwater Report contains all required submittals. This Checklist is to be used as the cover for the completed Stormwater Report.
- Applicant/Project Name
- Project Address
- Name of Firm and Registered Professional Engineer that prepared the Report
- Long-Term Pollution Prevention Plan required by Standards 4-6
- Construction Period Pollution Prevention and Erosion and Sedimentation Control Plan required by Standard 8<sup>2</sup>
- Operation and Maintenance Plan required by Standard 9

In addition to all plans and supporting information, the Stormwater Report must include a brief narrative describing stormwater management practices, including environmentally sensitive site design and LID techniques, along with a diagram depicting runoff through the proposed BMP treatment train. Plans are required to show existing and proposed conditions, identify all wetland resource areas, NRCS soil types, critical areas, Land Uses with Higher Potential Pollutant Loads (LUHPPL), and any areas on the site where infiltration rate is greater than 2.4 inches per hour. The Plans shall identify the drainage areas for both existing and proposed conditions at a scale that enables verification of supporting calculations.

As noted in the Checklist, the Stormwater Management Report shall document compliance with each of the Stormwater Management Standards as provided in the Massachusetts Stormwater Handbook. The soils evaluation and calculations shall be done using the methodologies set forth in Volume 3 of the Massachusetts Stormwater Handbook.

To ensure that the Stormwater Report is complete, applicants are required to fill in the Stormwater Report Checklist by checking the box to indicate that the specified information has been included in the Stormwater Report. If any of the information specified in the checklist has not been submitted, the applicant must provide an explanation. The completed Stormwater Report Checklist and Certification must be submitted with the Stormwater Report.

<sup>&</sup>lt;sup>1</sup> The Stormwater Report may also include the Illicit Discharge Compliance Statement required by Standard 10. If not included in the Stormwater Report, the Illicit Discharge Compliance Statement must be submitted prior to the discharge of stormwater runoff to the post-construction best management practices.

<sup>&</sup>lt;sup>2</sup> For some complex projects, it may not be possible to include the Construction Period Erosion and Sedimentation Control Plan in the Stormwater Report. In that event, the issuing authority has the discretion to issue an Order of Conditions that approves the project and includes a condition requiring the proponent to submit the Construction Period Erosion and Sedimentation Control Plan before commencing any land disturbance activity on the site.



#### **Massachusetts Department of Environmental Protection**

Bureau of Resource Protection - Wetlands Program

# **Checklist for Stormwater Report**

#### B. Stormwater Checklist and Certification

The following checklist is intended to serve as a guide for applicants as to the elements that ordinarily need to be addressed in a complete Stormwater Report. The checklist is also intended to provide conservation commissions and other reviewing authorities with a summary of the components necessary for a comprehensive Stormwater Report that addresses the ten Stormwater Standards.

*Note:* Because stormwater requirements vary from project to project, it is possible that a complete Stormwater Report may not include information on some of the subjects specified in the Checklist. If it is determined that a specific item does not apply to the project under review, please note that the item is not applicable (N.A.) and provide the reasons for that determination.

A complete checklist must include the Certification set forth below signed by the Registered Professional Engineer who prepared the Stormwater Report.

#### **Registered Professional Engineer's Certification**

I have reviewed the Stormwater Report, including the soil evaluation, computations, Long-term Pollution Prevention Plan, the Construction Period Erosion and Sedimentation Control Plan (if included), the Long-term Post-Construction Operation and Maintenance Plan, the Illicit Discharge Compliance Statement (if included) and the plans showing the stormwater management system, and have determined that they have been prepared in accordance with the requirements of the Stormwater Management Standards as further elaborated by the Massachusetts Stormwater Handbook. I have also determined that the information presented in the Stormwater Checklist is accurate and that the information presented in the Stormwater Report accurately reflects conditions at the site as of the date of this permit application.

Registered Professional Engineer Block and Signature



11/11/2021

Signature and Date

#### Checklist

	<b>epject Type:</b> Is the application for new development, redevelopment, or a mix of new and evelopment?
$\boxtimes$	New development
	Redevelopment
П	Mix of New Development and Redevelopment



# **Checklist for Stormwater Report**

#### Checklist (continued)

envir	<b>Measures:</b> Stormwater Standards require LID measures to be considered. Document what ronmentally sensitive design and LID Techniques were considered during the planning and design of project:
<u> </u>	No disturbance to any Wetland Resource Areas
	Site Design Practices (e.g. clustered development, reduced frontage setbacks)
□ F	Reduced Impervious Area (Redevelopment Only)
	Minimizing disturbance to existing trees and shrubs
<u></u> ι	LID Site Design Credit Requested:
[	Credit 1
[	Credit 2
	Credit 3
□ \	Jse of "country drainage" versus curb and gutter conveyance and pipe
☐ E	Bioretention Cells (includes Rain Gardens)
	Constructed Stormwater Wetlands (includes Gravel Wetlands designs)
□ ¬	Treebox Filter
□ \	Water Quality Swale
	Grass Channel
	Green Roof
	Other (describe):
Stan	dard 1: No New Untreated Discharges
	No new untreated discharges
	Outlets have been designed so there is no erosion or scour to wetlands and waters of the Commonwealth
	Supporting calculations specified in Volume 3 of the Massachusetts Stormwater Handbook included.



#### **Massachusetts Department of Environmental Protection**

Bureau of Resource Protection - Wetlands Program

# **Checklist for Stormwater Report**

Checklist (continued) Standard 2: Peak Rate Attenuation Standard 2 waiver requested because the project is located in land subject to coastal storm flowage and stormwater discharge is to a wetland subject to coastal flooding. Evaluation provided to determine whether off-site flooding increases during the 100-year 24-hour storm. Calculations provided to show that post-development peak discharge rates do not exceed predevelopment rates for the 2-year and 10-year 24-hour storms. If evaluation shows that off-site flooding increases during the 100-year 24-hour storm, calculations are also provided to show that post-development peak discharge rates do not exceed pre-development rates for the 100-year 24hour storm. Standard 3: Recharge Soil Analysis provided. Required Recharge Volume calculation provided. Required Recharge volume reduced through use of the LID site Design Credits. Sizing the infiltration, BMPs is based on the following method: Check the method used. Static Simple Dynamic Dynamic Field<sup>1</sup> Runoff from all impervious areas at the site discharging to the infiltration BMP. Runoff from all impervious areas at the site is *not* discharging to the infiltration BMP and calculations are provided showing that the drainage area contributing runoff to the infiltration BMPs is sufficient to generate the required recharge volume. Recharge BMPs have been sized to infiltrate the Required Recharge Volume. Recharge BMPs have been sized to infiltrate the Required Recharge Volume *only* to the maximum extent practicable for the following reason: Site is comprised solely of C and D soils and/or bedrock at the land surface M.G.L. c. 21E sites pursuant to 310 CMR 40.0000 Solid Waste Landfill pursuant to 310 CMR 19.000 Project is otherwise subject to Stormwater Management Standards only to the maximum extent practicable. Calculations showing that the infiltration BMPs will drain in 72 hours are provided. Property includes a M.G.L. c. 21E site or a solid waste landfill and a mounding analysis is included.

<sup>&</sup>lt;sup>1</sup> 80% TSS removal is required prior to discharge to infiltration BMP if Dynamic Field method is used.



# **Checklist for Stormwater Report**

Cł	necklist (continued)
Sta	ndard 3: Recharge (continued)
	The infiltration BMP is used to attenuate peak flows during storms greater than or equal to the 10-year 24-hour storm and separation to seasonal high groundwater is less than 4 feet and a mounding analysis is provided.
	Documentation is provided showing that infiltration BMPs do not adversely impact nearby wetland resource areas.
Sta	ndard 4: Water Quality
	E Long-Term Pollution Prevention Plan typically includes the following: Good housekeeping practices; Provisions for storing materials and waste products inside or under cover; Vehicle washing controls; Requirements for routine inspections and maintenance of stormwater BMPs; Spill prevention and response plans; Provisions for maintenance of lawns, gardens, and other landscaped areas; Requirements for storage and use of fertilizers, herbicides, and pesticides; Pet waste management provisions; Provisions for operation and management of septic systems; Provisions for solid waste management; Snow disposal and plowing plans relative to Wetland Resource Areas; Winter Road Salt and/or Sand Use and Storage restrictions; Street sweeping schedules; Provisions for prevention of illicit discharges to the stormwater management system; Documentation that Stormwater BMPs are designed to provide for shutdown and containment in the event of a spill or discharges to or near critical areas or from LUHPPL; Training for staff or personnel involved with implementing Long-Term Pollution Prevention Plan; List of Emergency contacts for implementing Long-Term Pollution Prevention Plan.
	A Long-Term Pollution Prevention Plan is attached to Stormwater Report and is included as an attachment to the Wetlands Notice of Intent.  Treatment BMPs subject to the 44% TSS removal pretreatment requirement and the one inch rule for calculating the water quality volume are included, and discharge:  is within the Zone II or Interim Wellhead Protection Area
	is near or to other critical areas
	is within soils with a rapid infiltration rate (greater than 2.4 inches per hour)
	involves runoff from land uses with higher potential pollutant loads.
	The Required Water Quality Volume is reduced through use of the LID site Design Credits.

applicable, the 44% TSS removal pretreatment requirement, are provided.



# **Checklist for Stormwater Report**

Ch	Checklist (continued)		
Sta	ndard 4: Water Quality (continued)		
	The BMP is sized (and calculations provided) based on:		
	☐ The ½" or 1" Water Quality Volume or		
	☐ The equivalent flow rate associated with the Water Quality Volume and documentation is provided showing that the BMP treats the required water quality volume.		
	The applicant proposes to use proprietary BMPs, and documentation supporting use of proprietary BMP and proposed TSS removal rate is provided. This documentation may be in the form of the propriety BMP checklist found in Volume 2, Chapter 4 of the Massachusetts Stormwater Handbook and submitting copies of the TARP Report, STEP Report, and/or other third party studies verifying performance of the proprietary BMPs.		
	A TMDL exists that indicates a need to reduce pollutants other than TSS and documentation showing that the BMPs selected are consistent with the TMDL is provided.		
Sta	ndard 5: Land Uses With Higher Potential Pollutant Loads (LUHPPLs)		
	The NPDES Multi-Sector General Permit covers the land use and the Stormwater Pollution Prevention Plan (SWPPP) has been included with the Stormwater Report.  The NPDES Multi-Sector General Permit covers the land use and the SWPPP will be submitted <i>prior to</i> the discharge of stormwater to the post-construction stormwater BMPs.		
	The NPDES Multi-Sector General Permit does <i>not</i> cover the land use.		
	LUHPPLs are located at the site and industry specific source control and pollution prevention measures have been proposed to reduce or eliminate the exposure of LUHPPLs to rain, snow, snow melt and runoff, and been included in the long term Pollution Prevention Plan.		
	All exposure has been eliminated.		
	All exposure has <i>not</i> been eliminated and all BMPs selected are on MassDEP LUHPPL list.		
	The LUHPPL has the potential to generate runoff with moderate to higher concentrations of oil and grease (e.g. all parking lots with >1000 vehicle trips per day) and the treatment train includes an oil grit separator, a filtering bioretention area, a sand filter or equivalent.		
Sta	ndard 6: Critical Areas		
	The discharge is near or to a critical area and the treatment train includes only BMPs that MassDEP has approved for stormwater discharges to or near that particular class of critical area.		
	Critical areas and BMPs are identified in the Stormwater Report.		



#### **Massachusetts Department of Environmental Protection**

Bureau of Resource Protection - Wetlands Program

# **Checklist for Stormwater Report**

#### Checklist (continued)

ent practicable
The project is subject to the Stormwater Management Standards only to the maximum Extent Practicable as a:
☐ Limited Project
<ul> <li>Small Residential Projects: 5-9 single family houses or 5-9 units in a multi-family development provided there is no discharge that may potentially affect a critical area.</li> <li>Small Residential Projects: 2-4 single family houses or 2-4 units in a multi-family development with a discharge to a critical area</li> <li>Marina and/or boatyard provided the hull painting, service and maintenance areas are protected</li> </ul>
from exposure to rain, snow, snow melt and runoff
☐ Bike Path and/or Foot Path
Redevelopment Project
Redevelopment portion of mix of new and redevelopment.
Certain standards are not fully met (Standard No. 1, 8, 9, and 10 must always be fully met) and an explanation of why these standards are not met is contained in the Stormwater Report.
The project involves redevelopment and a description of all measures that have been taken to improve existing conditions is provided in the Stormwater Report. The redevelopment checklist found in Volume 2 Chapter 3 of the Massachusetts Stormwater Handbook may be used to document that the proposed stormwater management system (a) complies with Standards 2, 3 and the pretreatment and structural BMP requirements of Standards 4-6 to the maximum extent practicable and (b) improves existing conditions.

#### Standard 8: Construction Period Pollution Prevention and Erosion and Sedimentation Control

A Construction Period Pollution Prevention and Erosion and Sedimentation Control Plan must include the following information:

- Narrative;
- Construction Period Operation and Maintenance Plan;
- Names of Persons or Entity Responsible for Plan Compliance;
- Construction Period Pollution Prevention Measures;
- Erosion and Sedimentation Control Plan Drawings;
- Detail drawings and specifications for erosion control BMPs, including sizing calculations;
- Vegetation Planning;
- Site Development Plan;
- Construction Sequencing Plan;
- Sequencing of Erosion and Sedimentation Controls;
- Operation and Maintenance of Erosion and Sedimentation Controls;
- Inspection Schedule;
- Maintenance Schedule;
- Inspection and Maintenance Log Form.
- A Construction Period Pollution Prevention and Erosion and Sedimentation Control Plan containing the information set forth above has been included in the Stormwater Report.



# **Checklist for Stormwater Report**

Checklist (continued)

	ndard 8: Construction Period Pollution Prevention and Erosion and Sedimentation Control ntinued)
	The project is highly complex and information is included in the Stormwater Report that explains why it is not possible to submit the Construction Period Pollution Prevention and Erosion and Sedimentation Control Plan with the application. A Construction Period Pollution Prevention and Erosion and Sedimentation Control has <i>not</i> been included in the Stormwater Report but will be submitted <i>before</i> land disturbance begins.
	The project is <i>not</i> covered by a NPDES Construction General Permit.
	The project is covered by a NPDES Construction General Permit and a copy of the SWPPP is in the Stormwater Report.
	The project is covered by a NPDES Construction General Permit but no SWPPP been submitted.  The SWPPP will be submitted BEFORE land disturbance begins.
Sta	indard 9: Operation and Maintenance Plan
	The Post Construction Operation and Maintenance Plan is included in the Stormwater Report and includes the following information:
	☐ Name of the stormwater management system owners;
	☐ Party responsible for operation and maintenance;
	☐ Schedule for implementation of routine and non-routine maintenance tasks;
	☐ Plan showing the location of all stormwater BMPs maintenance access areas;
	☐ Description and delineation of public safety features;
	☐ Estimated operation and maintenance budget; and
	Operation and Maintenance Log Form.
	The responsible party is <b>not</b> the owner of the parcel where the BMP is located and the Stormwater Report includes the following submissions:
	A copy of the legal instrument (deed, homeowner's association, utility trust or other legal entity) that establishes the terms of and legal responsibility for the operation and maintenance of the project site stormwater BMPs;
	A plan and easement deed that allows site access for the legal entity to operate and maintain BMP functions.
Sta	andard 10: Prohibition of Illicit Discharges
	The Long-Term Pollution Prevention Plan includes measures to prevent illicit discharges;
	An Illicit Discharge Compliance Statement is attached;
	NO Illicit Discharge Compliance Statement is attached but will be submitted <i>prior to</i> the discharge of any stormwater to post-construction BMPs.

#### Stormwater Report

To Be Submitted with the Notice of Intent

Applicant/Project Name: City of Boston Parks and Recreation – Sediment borings at

Lopresti Dock

Project Address: 33 Sumner Street, East Boston, MA

Application Prepared by:

Firm: Weston & Sampson, Inc. Registered PE James Pearson, P.E.

Below is an explanation concerning Standards 1-10 as they apply to the City of Boston–Parks and Recreation Department LoPresti Dock Sediment Borings project:

#### General:

The proposed exploratory sediment borings at the LoPresti Park will inform the design and engineering of a small boat and kayak dock of the harbor floor sub-surface soil conditions. The sediment borings will allow the design team to complete the design of the pile anchor system for a floating dock.

The proposed soil borings will be performed by a driller will work from a 40 x 15-foot barge that will launch from SPS New England in Everett, MA. We propose to drill up to four borings to depths up to 70 feet below the mudline. During drilling, the barge will be secured by three spuds. Drilling will be performed from the barge deck through a 4-inch-diameter casing that will extend through the water column into the underlying soil. The casing will enable the removal of soil cuttings and samples up to the barge. The casing which will contain the material and reduce the risk of sediment turbidity within in the water.

#### Standard 1: No New Untreated Discharges

The proposed project will create no new untreated discharges. No new impervious area will be created during this project.

#### Standard 2: Peak Rate Attenuation

Since there will be no increase in impervious area, post-development (post-improvement) peak discharge rates will not exceed pre-development (pre-improvement) peak discharge rates.

#### Standard 3: Recharge

As noted in the **Standard 2** explanation, the impervious area in the work area will not be increased at the completion of the project. Therefore, recharge rates will not change in the work area at the end of the project.

#### Standard 4: Water Quality

The proposed work will not change water quality at the site. There will be no increase in stormwater flow.

#### Standard 5: Land Uses with Higher Potential Pollutant Loads (LUHPPLs)

Not Applicable. There are no LUHPPLs in the work area.

#### Standard 6: Critical Areas

There will be no new discharge to critical areas.

# Standard 7: Redevelopments and Other Projects Subject to the Standards Only to the Maximum Extent Practicable

This is not a re-development or limited project

#### Standard 8: Construction Period Pollution Prevention and Erosion and Sediment Control

A detailed Construction Period Pollution Prevention and Erosion and Sedimentation Control Plan is included. The work will be completed in one day with the limit of work returned to original conditions by the end of the project.

#### Standard 9: Operation and Maintenance Plan

An operations and maintenance plan are not needed since there will not be any new stormwater management systems put in place in the project work area.

#### Standard 10: Prohibition of Illicit Discharges

By the nature of the proposed work, there will be no illicit discharges. There will be no opportunity for illicit discharges into a MS4 system.

#### Registered Professional Engineer's Certification

I have reviewed the Stormwater Report, including any relevant soil evaluations, computations, Long-term Pollution Prevention Plan, the Construction Period Erosion and Sedimentation Control Plan, the Long-term Post-Construction Operation and Maintenance Plan, the Illicit Discharge Compliance Statement and the plans showing the stormwater management system, and have determined that they have been prepared in accordance with the requirements of the Stormwater Management Standards as further elaborated by the Massachusetts Stormwater Handbook. I have also determined that the information presented in the Stormwater Checklist is accurate and that the information presented in the Stormwater Report accurately reflects conditions at the site as of the date of this permit application.

Registered Professional Engineer Block and Signature



Signature and Date

11/11/2021

# Construction Period Pollution Prevention and Erosion and Sedimentation Control Plan

#### SECTION 1: Introduction

The proposed exploratory sediment borings at the LoPresti Park will inform the design and engineering of a small boat and kayak dock of the harbor floor sub-surface soil conditions. The sediment borings will allow the design team to complete the design of the pile anchor system for a floating dock.

The proposed soil borings will be performed by a driller will work from a 40 x 15-foot barge that will launch from SPS New England in Everett, MA. We propose to drill up to four borings to depths up to 70 feet below the mudline. During drilling, the barge will be secured by three spuds. Drilling will be performed from the barge deck through a 4-inch-diameter casing that will extend through the water column into the underlying soil. The casing will enable the removal of soil cuttings and samples up to the barge. The casing which will contain the material and reduce the risk of sediment turbidity within in the water.

#### SECTION 2: Construction Period Pollution Prevention Measures

Best Management Practices (BMPs) will be utilized as Construction Period Pollution Prevention Measures to reduce potential pollutants and prevent any off-site discharge. The objectives of the BMPs for construction activity are to minimize the disturbed areas, stabilize any disturbed areas, control the site perimeter and retain sediment. Non-stormwater best management measures will be used to minimize site disturbance and ensure compliance with the performance standards of the WPA and Stormwater Standards. Measures will be taken to minimize the area disturbed by construction activities to reduce the potential for soil erosion and stormwater pollution problems. In addition, good housekeeping measures will be followed for the day-to-day operation of the construction site under the control of the contractor to minimize the impact of construction. This section describes the control practices that will be in place during construction activities. Recommended control practices will comply with the standards set in the MA DEP Stormwater Policy Handbook.

#### 2.1 Minimize Disturbed Area and Protect Natural Features and Soil

To minimize disturbed areas, work will be completed within well-defined work limits. These work limits are shown on the construction plans. The Contractor shall not disturb native vegetation in the undisturbed wetland area without prior approval from the Engineer. The Contractor will be responsible to make sure that all their workers and any subcontractors know the proper work limits and do not extend their work into the undisturbed areas. The protective measures are described in more detail in the following sections.

#### 2.2 Control Stormwater Flowing onto and through the project

Because the soil boring effort will be completed in one day, and work will not occur during a storm event, it is not anticipated that there will be any stormwater flow at the site during the work.

#### 2.3 Stabilize Soils

Not applicable to this project.

#### 2.4 Proper Storage and Cover of Any Stockpiles

The location of the Contractor's storage areas for equipment and/or materials shall require written approval of the Engineer.

The Engineer may designate a particular area or areas where the Contractor may store materials used in his operations.

#### 2.5 Perimeter Controls and Sediment Barriers

Because of the minimal disturbance of the soil boring effort, and short duration (one day), erosion control lines will not be utilized.

#### 2.6 Storm Drain Inlet Protection

There are no storm drains in the work area.

#### 2.7 Retain Sediment On-Site

It is not anticipated that sediment will accumulate due to stormwater events for this project because the one-day event will not occur under stormwater conditions.

The following good housekeeping practices will be followed on-site during the soil boring project:

#### 2.8 Material Handling and Waste Management

Materials stored on-site will be stored in a neat, orderly manner in appropriate containers. Materials will be kept in their original containers with the original manufacturer's label. Substances will not be mixed with one another unless recommended by the manufacturer.

Waste materials will be collected and stored in a securely lidded metal container from a licensed management company. The waste and any construction debris from the site will be hauled off-site daily and disposed of properly. The contractor will be responsible for waste removal. Manufacturer's recommendations for proper use and disposal will be followed for materials. Sanitary waste will be collected from the portable units a minimum of once a week, by a licensed sanitary waste management contractor.

#### 2.9 Designated Washout Areas

The Contractor shall use washout facilities at their own facilities, unless otherwise directed by the Engineer.

#### 2.10 Proper Equipment/Vehicle Fueling and Maintenance Practices

On-site vehicles will be monitored for leaks and receive regular preventative maintenance to reduce the risk of leakage. To ensure that leaks on stored equipment do not contaminate the site, oil-absorbing mats will be placed under oil-containing equipment during storage. Regular fueling and service of the equipment may be performed using approved methods and with care taken to minimize chance of spills. Repair of equipment or machinery within the 100' water resources area shall not be allowed without the prior approval of the Engineer. Any petroleum products will be stored in tightly sealed containers that are clearly labeled with spill control pads/socks placed under/around their perimeters.

#### 2.11 Equipment/Vehicle Washing

The Contractor will be responsible to ensure that no equipment is washed on-site.

#### SECTION 3: Spill Prevention and Control Plan

The Contractor will be responsible for preventing spills in accordance with the project specifications and applicable federal, state and local regulations. The Contractor will identify a properly trained site employee, involved with the day-to-day site operations to be the spill prevention and cleanup coordinator. The name(s) of the responsible spill personnel will be posted on-site. Each employee will be instructed that all spills are to be reported to the spill prevention and cleanup coordinator.

#### 3.1 Spill Control Equipment

Spill control/containment equipment will be kept in the Work Area. Materials and equipment necessary for spill cleanup will be kept either in the Work Area or in an otherwise accessible on-site location. It is the responsibility of the Contractor to ensure the inventory will be readily accessible and maintained.

#### 3.2 Notification

Workers will be directed to inform the on-site supervisor of a spill event. The supervisor will assess the incident and initiate proper containment and response procedures immediately upon notification. Workers should avoid direct contact with spilled materials during the containment procedures. Primary notification of a spill should be made to the local Fire Department and Police Departments. Secondary Notification will be to the certified cleanup contractor if deemed necessary by Fire and/or Police personnel. The third level of notification (within 1 hour) is to the DEP or municipality's Licensed Site Professional (LSP). The specific cleanup contractor to be used will be identified by the Contractor prior to commencement of construction activities.

#### 3.3 Spill Containment and Clean-Up Measures

Spills will be contained with granular sorbent material, sand, sorbent pads, booms or all of the above to prevent spreading. Certified cleanup contractors should complete spill cleanup. The material manufacturer's recommended methods for spill cleanup will be clearly posted and on-site personnel will be made aware of the procedures and the location of the information and cleanup supplies.

#### 3.4 Hazardous Materials Spill Report

The Contractor will report and record any spill. The spill report will present a description of the release, including the quantity and type of material, date of the spill, circumstances leading to the release, location of spill, response actions and personnel, documentation of notifications and corrective measures implemented to prevent reoccurrence.

This document does not relieve the Contractor of the Federal reporting requirements of 40 CFR Part 110, 40 CFR Part 117, 40 CFR Part 302 and the State requirements specified under the Massachusetts Contingency Plan (M.C.P) relating to spills or other releases of oils or hazardous substances. Where a release containing a hazardous substance or oil in an amount equal to or in excess of a reportable quantity established under either 40 CFR Part 110, 40 CFR Part 117 or 40 CFR Part 302, occurs during a twenty-four (24) hour period, the Contractor is required to comply with the response requirements of the above mentioned regulations. Spills of oil or hazardous material in excess of the reportable quantity will be reported to the National Response Center (NRC).

#### SECTION 4: Contact Information/Responsible Parties

#### Owner/Operator:

City of Boston Cathy Baker-Eclipse Boston Parks and Recreation Department 1010 Massachusetts Avenue, 3rd Floor Boston, MA 02118 (617) 961-3058

#### Engineer:

James Pearson, PE Weston & Sampson Engineers, Inc. 55 Walkers Brook Dr, Suite 100 Reading, MA 01867 978-532-1900 ex. 2346

#### Site Inspector:

TBD

#### Contractor:

**TBD** 

#### SECTION 5: Erosion and Sedimentation Control

Because of the minimal disturbance of the soil boring effort, and short duration (one day), erosion control will not be utilized.

#### SECTION 6: Site Development Plan

The Site Development Plan is included in the attached plans.

## SECTION 7: Operation and Maintenance of Erosion Control

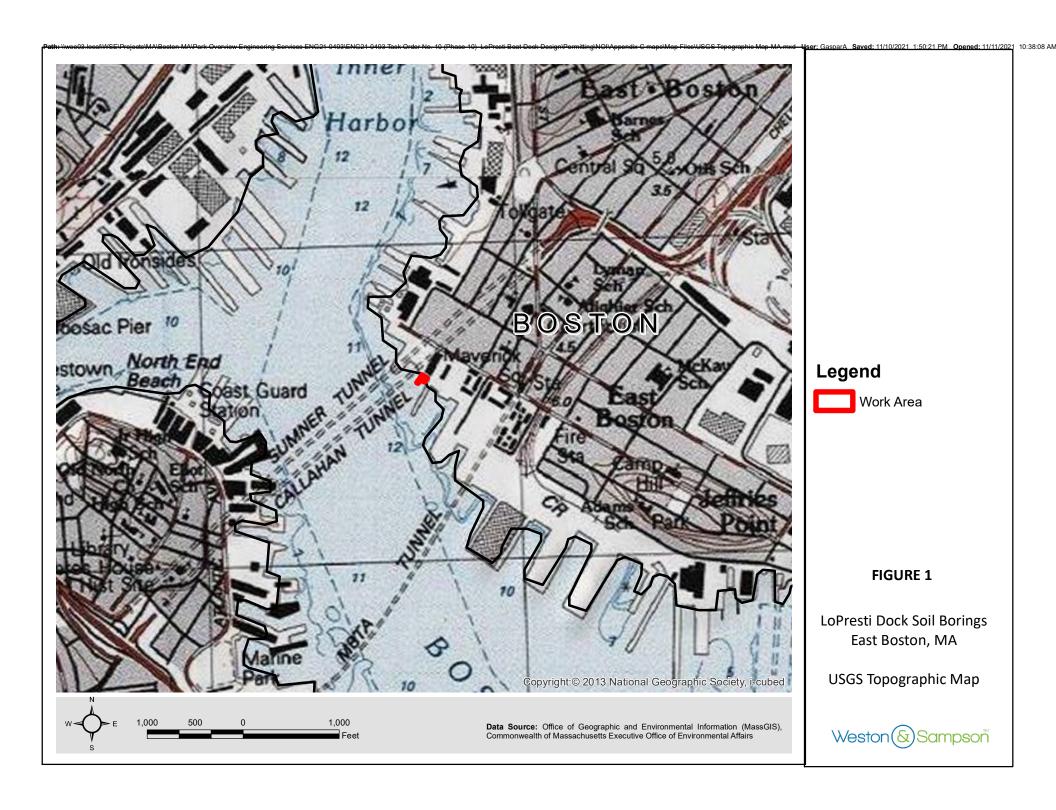
Because of the minimal disturbance of the soil boring effort, and short duration (one day), erosion control lines will not be utilized.

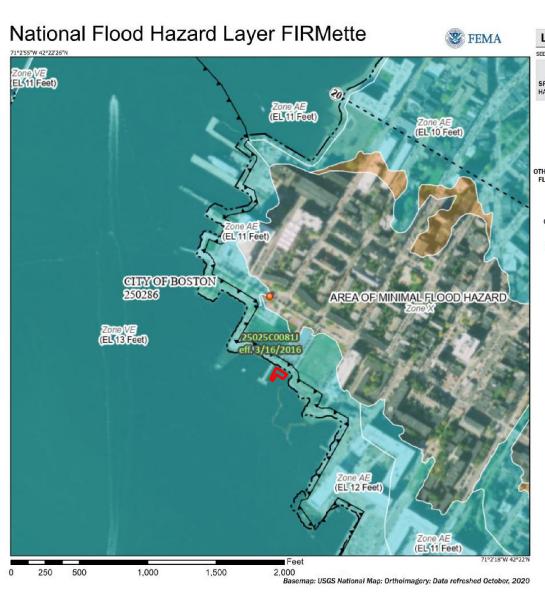
## **Construction Period Pollution Prevention and Erosion and Sedimentation Control Plan**


LoPresti Dock Soil Borings

Inspection			Data	T'
Inspected	Ву:		Date:	Time:
YES	NO	DOES NOT APPLY		ITEM
			Do any erosion/siltation require repair or clean function?	on control measures out to maintain adequate
			Is there any evidence the site and entering the	that sediment is leaving he wetlands?
			Are any temporary soi materials located in no	I stockpiles or construction on-approved areas?
				on traffic routes, parking, nent and supplies located ly designed for them?
Specific to	ocation, cul	rrent weather cond	ditions, and action to be t	Taken:
Other Cor	mments:			
Pending	the action	s noted above	I certify that the site	is in compliance with the
Construct	ion Period	Pollution Prevention	on and Erosion and Sedi	mentation Control Plan.
Signature	:		Date:	









This map complies with FEMA's standards for the use of digital flood maps if it is not void as described below. The basemap shown complies with FEMA's basemap accuracy standards

The flood hazard information is derived directly from the authoritative NFHL web services provided by FEMA. This map was exported on 11/10/2021 at 1:10 PM and does not reflect changes or amendments subsequent to this date and time. The NFHL and effective information may change or become superseded by new data over time.

This map image is void if the one or more of the following map elements do not appear: basemap imagery, flood zone labels, legend, scale bor, map creation date, community identifiers, FIRM panel number, and FIRM effective date. Map images for unamped and unmodernized areas cannot be used for regulatory purposes.

#### Legend



#### FIGURE 3

LoPresti Dock Soil Borings East Boston,MA

FEMA Map



# Appendix D

#### SECTION 01570

#### **ENVIRONMENTAL PROTECTION**

#### PART 1 – GENERAL

#### 1.01 DESCRIPTION:

- A. The work covered by this section of the specifications consists of furnishing all labor, materials, tools and equipment and performing all work required for the prevention of environmental pollution during and as a result of construction operations under this contract.
- B. The requirements set forth in this section of the specifications apply to construction in and adjacent to wetlands, unless otherwise specifically stated.
- C. All work under this Contract shall be in accordance with the Conservation Commissions' Orders of Conditions as well as any conditional requirements applied.
- D. Prior to commencement of work, the Contractor shall meet with representatives of the Engineer to develop mutual understandings relative to compliance of the environmental protection program.

#### 1.02 SUBMITTALS:

A. The Contractor shall submit for approval six sets of details and literature fully describing environmental protection methods to be employed in carrying out construction activities within 100-feet of the water's edge or across areas designated as resource areas.

#### PART 2- EXECUTION

#### 2.01 NOTIFICATION AND STOPPAGE OF WORK:

A. The Engineer will notify the Contractor in writing of any non-compliance with the provisions of the Order of Conditions. The Contractor shall, after receipt of such notice, immediately take corrective action. Such notice, when delivered to the Contractor or his authorized representative at the site of the work, shall be deemed sufficient for the purpose. If the Contractor fails to act promptly, the Owner may order stoppage of all or part of the work through the Engineer until satisfactory corrective action has been taken. No claim for an extension of time or for excess costs or damage incurred by the Contractor as a result of time lost due to any stop work orders shall be made unless it was later determined that the Contractor was in compliance.

#### 2.02 AREA OF CONSTRUCTION ACTIVITY:

A. Insofar as possible, the Contractor shall confine his construction activities to those areas defined by the plans and specifications. All land resources within the project boundaries and outside the limits of permanent work performed under this contract shall be

03/28/2018 01570-1

preserved in their present condition or be restored to a condition after completion of construction at least equal to that which existed prior to work under this contract.

#### 2.03 PROTECTION OF WATER RESOURCES:

- A. The Contractor shall not pollute streams, lakes or reservoirs with fuels, oils, bitumens, calcium chloride, acids or other harmful materials. It is the Contractor's responsibility to comply with all applicable Federal, State, County and Municipal laws regarding pollution of rivers and streams.
- B. Special measures should be taken to insure against spillage of any pollutants into public waters.

#### 2.04 CONSTRUCTION IN AREAS DESIGNATED AS RESOURCE AREAS ON THE DRAWINGS:

- A. Insofar as possible, the Contractor shall make every effort to minimize disturbance within areas designated as resource areas or within 100-feet of the resource areas.
- B. The Contractor shall perform his work in such a way that these areas are left in the condition existing prior to construction.
- C. The elevations of areas designated as wetlands shall not be unduly disturbed by the Contractor's operations.

#### 2.05 LOCATION OF STORAGE AREAS:

- A. The location of the Contractor's storage areas for equipment and/or materials shall be upon the barge or on areas of land within the park and shall require written approval of the Engineer. Plans showing storage facilities for equipment and materials shall be submitted for approval of the Engineer.
- B. No excavated materials shall be deposited within a minimum distance of one hundred (100) feet of any watercourse or any drainage facility. Adequate measures for erosion and sediment control such as the placement of baled straw or line of straw wattles or compost filter tubes around the downstream perimeter of storage area be employed to protect any downstream areas from siltation.
- C. There shall be no storage of equipment or materials in areas designated as wetlands.
- D. The Engineer may designate a particular area or areas where the Contractor may store materials used in his operations.

#### **END OF SECTION**

\\Wse03.local\WSE\Projects\MA\Boston MA\Park Overview Engineering Services ENG21-0493\ENG21-0493 Task Order No. 10 (Phase 10) LoPresti Boat Dock Design\Permitting\NOI\Appendix D Specs\SECTION 01570 - Environmental Protection HIGGINS UPDATES.docx

03/28/2018 01570-2



### Gaspar, Alexandra

From: Gaspar, Alexandra

Sent: Wednesday, November 17, 2021 1:59 PM

**To:** EnvReview-North, DMF (FWE)

Cc: Kunkel, Brandon

**Subject:** Notice of Intent - Boston - LoPresti Dock Sediment Borings

Attachments: NOI - LoPresti Dock Sediment Borings 11.17.2021.pdf; L100 CONTEXT AND BORING

PLAN.pdf

#### Good afternoon,

On behalf of the Boston Parks and Recreation Department, please find attached the Notice of Intent and associated plan sheet for the LoPresti Dock Sediment Borings project. Please let us know if there is anything else you need from us to aid in your review of the project.

Thank you,

Alex

#### **Alex Gaspar**

ENVIRONMENTAL SCIENTIST II direct: 978-548-4238 ext. 2422



Weston & Sampson 55 Walkers Brook Drive, Suite 100 | Reading, MA 01867 tel: 978-532-1900 westonandsampson.com

#### **CERTIFICATE OF TRANSLATION**

I, Drita Protopapa, hereby certify that I am competent in both the Spanish and English languages, and that I translated the required information and read the attached document, **Notification to Abutters Boston Conservation Commission** into Spanish. And that is true and accurate to the best of my abilities.

Date: November 18, 2021

(Signature of Translator)

Drita Protopapa, MA, MPH

MAPA Translations, Inc.

371 Moody Street, Ste. 105

Waltham, MA 02453





# AFFIDAVIT OF SERVICE FOR ABUTTER NOTIFICATION

# Under the Massachusetts Wetlands Protection Act and Boston Wetlands Ordinance

	eby certify under pains and penalties of perjury that that at least ring, I gave notice to abutters in compliance with the second
paragraph of Massachusetts Ger	eral Laws Chapter 131, section 40, and the DEP Guide to Abutter a connection with the following matter:
A	was filed under the Massachusetts Wetlands Protection Act
and/or the Boston Wetl	nds Ordinance by for
	·
The Abutter Notification For, the attached to this Affidavit of Serv	list of abutters to whom it was given, and their addresses are ce.
Name	Date





## City of Boston Mayor Kim Janey

# NOTIFICATION TO ABUTTERS BOSTON CONSERVATION COMMISSION

In accordance with the Massachusetts Wetlands Protection Act, Massachusetts General Laws Chapter 131, Section 40, and the Boston Wetlands Ordinance, you are hereby notified as an abutter to a project filed with the Boston Conservation Commission. A. \_\_\_\_\_ has filed a Notice of Intent with the Boston Conservation Commission seeking permission to alter an Area Subject to Protection under the Wetlands Protection Act (General Laws Chapter 131, section 40) and Boston Wetlands Ordinance. B. The address of the lot where the activity is proposed is \_\_\_\_\_. C. The project involves \_\_\_\_\_\_. D. Copies of the Notice of Intent may be obtained by contacting the Boston Conservation Commission at CC@boston.gov. E. Copies of the Notice of Intent may be obtained from \_\_\_\_\_ by contacting them at \_\_\_\_\_, \_\_\_\_, between the hours of \_\_\_\_\_, \_\_\_\_, F. In accordance with the Commonwealth of Massachusetts Executive Order Suspending Certain Provisions of the Open Meeting Law, the public hearing will take place virtually at https://zoom.us/j/6864582044. If you are unable to access the internet, you can call 1-929-205-6099, enter Meeting ID 686 458 2044 # and use # as your participant ID. G. Information regarding the date and time of the public hearing may be obtained from the **Boston** Conservation Commission by emailing CC@boston.gov or calling (617) 635-3850 between the hours of 9 AM to 5 PM, Monday through Friday. NOTE: Notice of the public hearing, including its date, time, and place, will be published at least five (5) days in advance in the Boston Herald. NOTE: Notice of the public hearing, including its date, time, and place, will be posted on www.boston.gov/public-notices and in Boston City Hall not less than forty-eight (48) hours in advance. If you would like to provide comments, you may attend the public hearing or send written comments to CC@boston.gov or Boston City Hall, Environment Department, Room 709, 1 City Hall Square, Boston, MA 02201 NOTE: If you would like to provide comments, you may attend the public hearing or send written comments to CC@boston.gov or Boston City Hall, Environment Department, Room 709, 1 City Hall Square, Boston, MA 02201 NOTE: You also may contact the Boston Conservation Commission or the Department of Environmental Protection Northeast Regional Office for more information about this application or the Wetlands Protection Act. To contact DEP, call: the Northeast Region: (978) 694-3200.

CC@boston.gov by 12 PM the day before the hearing.

NOTE: If you plan to attend the public hearing and are in need of interpretation, please notify staff at





#### NOTIFICACIÓN PARA PROPIETARIOS Y/O VECINOS COLINDANTES COMISIÓN DE CONSERVACIÓN DE BOSTON

De conformidad con la Ley de protección de los humedales de Massachusetts, el Capítulo 131, Sección 40 de las Leyes Generales de Massachusetts y la Ordenanza sobre los humedales de Boston, por la presente queda usted notificado como propietario o vecino colindante de un proyecto presentado ante la Comisión de Conservación de Boston.

El Departamento de

A. Recreación y Parques de ha presentado una solicitud a la Comisión de Conservación de Boston pidiendo permiso para modificar una zona sujeta a protección en virtud de la Ley de protección de los humedales (Leyes generales, capítulo 131, sección 40) y la Ordenanza sobre los humedales de Boston.

B. La dirección del lote donde se propone la actividad es 33 Sumner Street

C. El proyecto consiste en Catas del suelo; Investigar catas del suelo dentro del puerto de Boston para ayudar con la ingeniería y el diseño de un pequeño muelle para veleros y kavaks.

D. Se pueden obtener copias del Aviso de Intención comunicándose con la Comisión de Conservación de Boston en <u>CC@boston.gov</u>.

E. Las copias de la notificación de intención pueden obtenerse en Alexandra Gaspar (gaspara@wseinc.com) entre las 8:00am-4:00pm

F. De acuerdo con el Decreto Ejecutivo de le Mancomunidad de Massachusetts que suspende ciertas disposiciones de la Ley de reuniones abiertas, la audiencia pública se llevará a cabo virtualmente en <a href="https://zoom.us/j/6864582044">https://zoom.us/j/6864582044</a>. Si no puede acceder a Internet, puede llamar al 1-929-205-6099, ingresar ID de reunión 686 458 2044 # y usar # como su ID de participante.

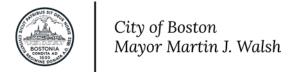
G. La información relativa a la fecha y hora de la audiencia pública puede solicitarse a la **Comisión de Conservación de Boston** por correo electrónico a <u>CC@boston.gov</u> o llamando al **(617) 635-4416** entre las **9 AM y las 5 PM, de lunes a viernes.** 

NOTA: La notificación de la audiencia pública, incluida su fecha, hora y lugar, se publicará en el **Boston Herald** con al menos cinco (5) días de antelación.

NOTA: La notificación de la audiencia pública, incluida su fecha, hora y lugar, se publicará en <a href="https://www.boston.gov/public-notices">www.boston.gov/public-notices</a> y en el Ayuntamiento de Boston con no menos de cuarenta y ocho (48) horas de antelación. Si desea formular comentarios, puede asistir a la audiencia pública o enviarlos por escrito a <a href="https://cceapston.gov">CC@boston.gov</a> o al Ayuntamiento de Boston, Departamento de Medio Ambiente, Sala 709, 1 City Hall Square, Boston, MA 02201.

NOTA: También puede comunicarse con la Comisión de Conservación de Boston o con la Oficina Regional del Noreste del Departamento de Protección Ambiental para obtener más información sobre esta solicitud o la Ley de Protección de Humedales. Para comunicarse con el DEP, llame a la Región Noreste: (978) 694-3200.





NOTA: si tiene previsto asistir a la audiencia pública y necesita servicios de interpretación, sírvase informar al personal en <a href="CC@boston.gov">CC@boston.gov</a> antes de las 12 PM del día anterior a la audiencia.



#### **BABEL NOTICE**

#### English:

**IMPORTANT!** This document or application contains **important information** about your rights, responsibilities and/or benefits. It is crucial that you understand the information in this document and/or application, and we will provide the information in your preferred language at no cost to you. If you need them, please contact us at <a href="mailto:cc@boston.gov">cc@boston.gov</a> or 617-635-3850.

Spanish:

¡IMPORTANTE! Este documento o solicitud contiene <u>información importante</u> sobre sus derechos, responsabilidades y/o beneficios. Es fundamental que usted entienda la información contenida en este documento y/o solicitud, y le proporcionaremos la información en su idioma preferido sin costo alguno para usted. Si los necesita, póngase en contacto con nosotros en el correo electrónico cc@boston.gov o llamando al 617-635-3850.

#### Haitian Creole:

**AVI ENPÒTAN!** Dokiman oubyen aplikasyon sa genyen <u>enfòmasyon ki enpòtan</u> konsènan dwa, responsablite, ak/oswa benefis ou yo. Li enpòtan ke ou konprann enfòmasyon ki nan dokiman ak/oubyen aplikasyon sa, e n ap bay enfòmasyon an nan lang ou prefere a, san ou pa peye anyen. Si w bezwen yo, tanpri kontakte nou nan <u>cc@boston.gov</u> oswa 617-635-3850.

#### Traditional Chinese:

**非常重要!**這份文件或是申請表格包含關於您的權利,責任,和/或福利的重要信息。請您務必完全理解 這份文件或申請表格的全部信息,這對我們來說十分重要。我們會免費給您提供翻譯服務。如果您有需要 請聯糸我們的郵箱 <u>cc@boston.gov</u> 電話# 617-635-3850..

#### Vietnamese:

**QUAN TRỌNG!** Tài liệu hoặc đơn yêu cầu này chứa **thông tin quan trọng** về các quyền, trách nhiệm và/hoặc lợi ích của bạn. Việc bạn hiểu rõ thông tin trong tài liệu và/hoặc đơn yêu cầu này rất quan trọng, và chúng tôi sẽ cung cấp thông tin bằng ngôn ngữ bạn muốn mà không tính phí. Nếu quý vị cần những dịch vụ này, vui lòng liên lạc với chúng tôi theo địa chỉ **cc@boston.gov** hoặc số điện thoại 617-635-3850.

#### Simplified Chinese:

**非常重要!**这份文件或是申请表格包含关于您的权利,责任,和/或福利的重要信息。请您务必完全理解这份文件或申请表格的全部信息,这对我们来说十分重要。我们会免费给您提供翻译服务。如果您有需要请联糸我们的邮箱 <u>cc@boston.gov</u> 电话# 617-635-3850.

## CITY of BOSTON

Cape Verdean Creole:

**INPURTANTI!** Es dukumentu ó aplikason ten <u>informason inpurtanti</u> sobri bu direitus, rasponsabilidadis i/ó benefísius. È krusial ki bu intendi informason na es dukumentu i/ó aplikason ó nu ta da informason na língua di bu preferênsia sen ninhun kustu pa bó. Si bu prisiza del, kontata-nu na cc@boston.gov ó 617-635-3850.

Arabic:

مهم! يحتوى هذا المستند أو التطبيق على معلومات مهمة حول حقوقك ومسؤولياتك أو فوائدك. من الأهمية أن تفهم المعلومات الواردة في هذا المستند أو التطبيق. سوف نقدم المعلومات بلغتك المفضلة دون أي تكلفة عليك. إذا كنت في حاجة إليها، يرجى الاتصال بنا على cc@boston.gov أو. 617-635

Russian:

**ВАЖНО!** В этом документе или заявлении содержится важная информация о ваших правах, обязанностях и/или льготах. Для нас очень важно, чтобы вы понимали приведенную в этом документе и/или заявлении информацию, и мы готовы бесплатно предоставить вам информацию на предпочитаемом вами языке. Если Вам они нужны, просьба связаться с нами по адресу электронной почты <u>cc@boston.gov</u>, либо по телефону 617-635-3850. Portuguese:

**IMPORTANTE!** Este documento ou aplicativo contém <u>Informações importantes</u> sobre os seus direitos, responsabilidades e/ou benefícios. É importante que você compreenda as informações contidas neste documento e/ou aplicativo, e nós iremos fornecer as informações em seu idioma de preferência sem nenhum custo para você. Se precisar deles, fale conosco: cc@boston.gov ou 617-635-3850.

French:

**IMPORTANT!** Ce document ou cette demande contient des <u>informations importantes</u> concernant vos droits, responsabilités et/ou avantages. Il est essentiel que vous compreniez les informations contenues dans ce document et/ou cette demande, que nous pouvons vous communiquer gratuitement dans la langue de votre choix. Si vous en avez besoin, veuillez nous contacter à cc@boston.gov ou au 617-635-3850.









								MAIL ZIPCOD
PID 1054023	FULL_ADDRESS	CITY	ZIPCODE	OWNER	MAIL_ADDRESS	MAIL_CS	STATE	E
00 1054023	113 SUMNER ST 23	EAST BOSTON	02128	ABDULQAHAR ABDULASRAR	113 SUMNER ST #23	E BOSTON EAST	MA	02128
00 1054000	113 SUMNER ST	EAST BOSTON	02128	CARLTON WHARF CONDO TRUST CLIPPERSHIP WHARF PRIMARY	113 SUMNER ST	BOSTON	MA	02128
20 1054023	25 65 LEWIS ST	EAST BOSTON	02128	CONDOMINIUM TRUST	20 CITY SQ 2ND FL 113 SUMNER ST,	BOSTON EAST	MA	02129
00 1054023	113 SUMNER ST 52	EAST BOSTON	02128	HOFFMAN DRAKE	UNIT 52 113 SUMNER ST,	BOSTON EAST	MA	02128
00 1056094	113 SUMNER ST 41	EAST BOSTON	02128	AIOUB MINA	UNIT 41	BOSTON	MA	02128
60 1054023	4 28 LONDON ST	EAST BOSTON	02128	MAVERICK REVITILIZATION CORP	4-28 LONDON ST	E. BOSTON	MA	02128
00 1054023	113 SUMNER ST 63	EAST BOSTON	02128	JOVANI AIDA	113 SUMNER ST #63	E BOSTON	MA	02128
00 1054023	113 SUMNER ST 13	EAST BOSTON	02128	GLYNN JAMES M	113 SUMNER ST #13	E BOSTON EAST	MA	02128
00 1054023	113 SUMNER ST 55	EAST BOSTON	02128	DRAYTON LISA A	113 SUMNER ST #55	BOSTON	MA	02128
00 1054080	113 SUMNER ST 44	EAST BOSTON	02128	GUO VIVIAN LU	597 SCHOOL ST 1477 NW EVERETT	CARLISLE	MA	01741
01 1054023	NEW ST	EAST BOSTON	02128	GEGC 2 NEW STREET LLC	STREET	PORTLAND EAST	OR	97209
00 1054023	113 SUMNER ST 71	EAST BOSTON	02128	CHEUNG VICTOR	113 SUMNER ST #71	BOSTON EAST	MA	02128
00 1054023	113 SUMNER ST 45	EAST BOSTON	02128	DALY LAUREN	113 SUMNER ST #45	BOSTON EAST	MA	02128
00 1054023	113 SUMNER ST 34	EAST BOSTON	02128	MARKOPOULOS SARANDOS	113 SUMNER ST #34	BOSTON	MA	02128
00 1054023	113 SUMNER ST 31	EAST BOSTON	02128	MEDEIROS MARIA F	113 SUMNER ST #31	E BOSTON	MA	02128
00 1054000	113 SUMNER ST 11	EAST BOSTON	02128	RADEZ ANGELA	113 SUMNER ST #11	E BOSTON	MA	02128
20 1054023	25 65 LEWIS ST	EAST BOSTON	02128	CLIPPERSHIP WHARF	20 CITY SQ 2ND FL	BOSTON EAST	MA	02129
00 1054010	113 SUMNER ST 53	EAST BOSTON	02128	CASTILLO-DICAMPO CLAUDIA M	113 SUMNER ST #53	BOSTON	MA	02128
00 1056092	125 SUMNER ST	EAST BOSTON	02128	CLIPPERSHIP APARTMENTS LP	2 MARGINAL ST	BOSTON	MA	02128
50	60 82 SUMNER ST	EAST BOSTON	02128	MAVERICK REVITILIZATION CORP	SUMNER ST	E BOSTON	MA	02128

1054110 00 1054023	34 NEW ST	EAST BOSTON	02128	RTC NEW STREET LLC	1983 RICHMOND TE	STATEN ISLAND	NY	10302
00 1054023	113 SUMNER ST 42	EAST BOSTON	02128	RAMNARAIN SEEMA	113 SUMNER ST #42	E BOSTON EAST	MA	02128
00 1054023	113 SUMNER ST 21	EAST BOSTON	02128	SHIELDS EMILY	113 SUMNER ST #21	BOSTON	MA	02128
00 1054090	113 SUMNER ST 64	EAST BOSTON	02128	ELIZAROVA OLGA	113 SUMNER ST #64 1477 NW EVERETT	E BOSTON	MA	02128
00 1054030	NEW PICKERTS WH	EAST BOSTON	02128	GEGC 2 NEW STREET LLC	STREET	PORTLAND	OR	97209
00 1056096	99 111 SUMNER ST	EAST BOSTON	02128	DIV SUMNER STREET LLC	125 HIGH ST 21ST FL	BOSTON	MA	02110
00 1054023	6 24 HAVRE ST	EAST BOSTON	02128	MAVERICK REVITILIZATION CORP	HAVRE ST 113 SUMNEWR ST	E BOSTON	MA	02128
00 1054023	113 SUMNER ST 61	EAST BOSTON	02128	LOMBARD JOHN SAMUEL	#61	E BOSTON EAST	MA	02128
00 1054023	113 SUMNER ST 32	EAST BOSTON	02128	SOGABE AIKO	113 SUMNER ST #32	BOSTON	MA	02128
00 1054023	113 SUMNER ST 43	EAST BOSTON	02128	GRANADOS SAUL A	113 SUMNER ST #43 113 SUMNER ST,	E BOSTON EAST	MA	02128
00 1054023	113 SUMNER ST 24	EAST BOSTON	02128	ROGERS JAKIRA	UNIT 24	BOSTON	MA	02128
00 1054080	113 SUMNER ST 72	EAST BOSTON	02128	LANGONE KRISTIN M	113 SUMNER ST #72 1477 NW EVERETT	E BOSTON	MA	02128
00 1054023	NEW ST	EAST BOSTON	02128	GEGC 2 NEW STREET LLC	STREET	PORTLAND	OR	97209
00 1056094	113 SUMNER ST 35	EAST BOSTON	02128	ZHAKA ELENI	113 SUMNER ST #35	E BOSTON	MA	02128
80 1054023	90 112 SUMNER ST	EAST BOSTON	02128	MAVERICK REVITILIZATION CORP	901-112 SUMNER ST	E BOSTON	MA	02128
00 1054023	113 SUMNER ST 25	EAST BOSTON	02128	ORTIZ EZEQUIEL	113 SUMNER ST #25	E BOSTON	MA	02128
00 1054000	113 SUMNER ST 12 25 LEWIS ST	EAST BOSTON	02128	CHEN GUO JIAN	113 SUMNER ST #12 20 CITY SQ, 2ND	E BOSTON	MA	02128
20 1054040	COMMERCIAL UNIT	EAST BOSTON	02128	CLIPPERSHIP WHARF MULTIFAMILY LLC	FLOOR	BOSTON EAST	MA	02129
00 1054023	SUMNER ST	EAST BOSTON	02128	CITY OF BOSTON	85 SUMNER	BOSTON EAST	MA	02128
00 1056090	113 SUMNER ST 54	EAST BOSTON	02128	PAR MELISSA R	113 SUMNER ST #54	BOSTON	MA	02128
10	3 17 NEW ST	EAST BOSTON	02128	MAVERICK REVITALIZATION CORP	3-17 NEW ST	E BOSTON	MA	02128

1054								
10 1054	115 123 SUMNER ST .023	EAST BOSTON	02128	TRINITY EAST BOSTON TWO LP MASS LPS	40 COURT ST	BOSTON	MA	02108
00 1054	113 SUMNER ST 65	EAST BOSTON	02128	KOKOSHI BERALDA	113 SUMNER ST #65	E BOSTON	MA	02128
00 1054	113 SUMNER ST 22	EAST BOSTON	02128	GALLO JORGE IVAN	113 SUMNER ST #22 1477 NW EVERETT	E BOSTON	MA	02128
00 1054	2 26 NEW ST .023	EAST BOSTON	02128	GEGC 2 NEW STREET LLC	STREET 113 SUMNER ST,	PORTLAND EAST	OR	97209
00 1054	113 SUMNER ST 51	EAST BOSTON	02128	MEZENTSEV SERGEY	UNIT 51	BOSTON	MA	02128
00 1054	113 SUMNER ST 62	EAST BOSTON	02128	GUERRERO MANUEL E	113 SUMNER ST #62	E BOSTON	MA	02128
00	113 SUMNER ST 33	EAST BOSTON	02128	LOPEZ MARINA	113 SUMNER ST #33	E BOSTON	MA	02128



#### Wetland Delineation Memorandum

While work is occurring in a resource area (Land Under Ocean), no wetland delineation memorandum is included in this submittal. It is our opinion that a delineation is unnecessary in this circumstance, as work is occurring entirely within the ocean. The Land Under Ocean area was determined by the location of the existing seawall, which we believe acts as the delineation of the coastal bank limits.






Photo 1




Photo 2






Photo 3



Photo 4



