

AECOM 250 Apollo Drive Chelmsford MA

February 5, 2021

Mr. Nicholas Moreno Executive Director Boston Conservation Commission Boston City Hall - Room 709 Boston, MA 02201

Subject: Request for Determination of Applicability 115 kV Transmission Line Replacement Project North Washington Street, Boston Massachusetts

Dear Mr. Moreno;

On behalf of Eversource Energy, AECOM hereby submits this revised Request for Determination of Applicability (RDA) pursuant to the requirements of the Massachusetts Wetlands Protection Act (WPA) (MGL Chapter 131, Section 40) and its implementing regulations (310 CMR 10.00), as well as the Boston Wetlands Ordinance for the proposed replacement of two underground115 kilovolt (kV) electric transmission lines as well as the installation of pipe tie-in (transition) pits and manholes and temporary freeze pits within existing paved roadways in an Eversource right-of-way along North Washington Street beginning in Charlestown extending over the North Washington Street Bridge to Causeway Street in the City of Boston.

An RDA was previously filed with the Boston Conservation Commission on January 29, 2021 and this revised RDA is being re-submitted to address a few additional requests the Boston Conservation Commission had related to providing certified translation that the Abutter Letters in Italian and Spanish were properly translated, provide a Plan that is stamped by a Professional Engineer (PE) and a discussion within the RDA related to regulatory compliance within the 25-foot Waterfront Area.

The proposed project will be conducted within the paved roads of the right-of-way and will not result in direct permanent impacts to jurisdictional wetland resource areas. Appropriate erosion and sediment controls will be implemented during construction and all disturbed areas will be restored upon completion of the project. Therefore, the applicant requests that the Boston Conservation Commission issue a Negative Determination of Applicability.

The RDA application information includes a description of existing resource areas, a description of the proposed project, and plans depicting existing and proposed conditions. Please do not hesitate to contact the undersigned at 978.905.2270, or at the email address provided below, with any questions or comments. Thank you for your assistance.

Yours sincerely,

Thomas J. Keough Sr. Wetland Scientist

Sr. Wetland Scientist thomas.keough@aecom.comcom

cc: P. Defusco, Eversource Energy, MADEP

Matthew Dertin

Matt Devlin Sr. Wetland Scientist Matt.Devlin@aecom.



Request for Determination of Applicability

Eversource Project 16111, 115 kV Line Replacement

North Washington Street Bridge

Boston, Massachusetts

Eversource Energy

Project number: 60649537

February 2021

Quality information

Prepared by	Checked by	Verified by	Approved by	
Matthew Dertin	RJKK			
Matt Devlin Senior Wetland Scientist	Thomas J. Keough Senior Wetland Scientist	Thomas J. Keough		

Revision History

Revision	Revision date	Details	Authorized	Name	Position
1	February 5, 2021	Revision to include 25-foot Waterfront Area	yes	Tom Keough	Sr. Environmental Scientist

Distribution List

# Hard Copies	PDF Required	Association / Company Name
2	1	Boston Conservation Commission
1	1	MassDEP

Prepared for:

Eversource Energy 247 Station Drive Westwood, MA 02090

Prepared by:

Matt Devlin Senior Wetland Scientist T: 978-905-2355 E: matt.devlin@aecom.com

AECOM 250 Apollo Drive Chelmsford, MA 01824 aecom.com

Copyright © 2021 by AECOM

All rights reserved. No part of this copyrighted work may be reproduced, distributed, or transmitted in any form or by any means without the prior written permission of AECOM.

Table of Contents

WPA	Form 1	1 Request for Determination of Applicability and Extension Form	ii
Projec	ct Narr	ative	iii
1.	Introd	luction	1-1
2.	Existi	ng Conditions	2-1
	2.1	Regulated Areas under the WPA and City of Boston	2-1
	2.1.1	Land Subject to Coastal Storm Flowage (310 CMR 10.04)	2-1
		Coastal Bank (310 CMR 10.30)	
	2.1.3	Rare Species	2-1
3.	Projec	ct Description	
	3.1	Open Cut Trench Method	3-1
	3.2	Pipe Tie-In Manholes and Freeze Pits	3-2
	3.3	Cable Installation and Testing	3-2
	3.4	Pavement Restoration	3-2
	3.5	Best Management Practices	3-2
4.	Regul	latory Compliance	4-1
	4.1	Resource Area General Performance Standards	
	4.1.1	Land Subject to Coastal Storm Flowage	4-1
	4.1.2	Coastal Bank	4-1
	4.1.3	25-foot Waterfront Area	4-1
	4.2	Compliance with Massachusetts Stormwater Policy	4-2
	4.3	Climate Change Resiliency	4-2
5.	Sumn	nary	5-1
6.	Refer	ences	6-1
Attach	nment	A Figures and Plan	6-1
Attach	nment	B Abutters Notifications	6-2

WPA Form 1

Request for Determination of Applicability and Extension Form



Massachusetts Department of Environmental Protection Bureau of Resource Protection - Wetlands

WPA Form 1- Request for Determination of Applicability

Massachusetts Wetlands Protection Act M.G.L. c. 131, §40

A. General Information

Im	no	rta	nt:
	μυ	1.0	

When filling out
forms on the
computer, use
only the tab key
to move your
cursor - do not
use the return
kev

1

2

Applicant:		
Eversource Energy		co@eversource.com
Name	E-Mail Address	3
247 Station Drive		
Mailing Address		
Westwood	MA	02090
City/Town	State	Zip Code
(781) 441-8247		
Phone Number	Fax Number (if	f applicable)
Representative (if any): AECOM Firm		
Thomas Keough	thomas.keo	ugh@aecom.com
Contact Name	E-Mail Address	0
250 Apollo Drive		
Mailing Address		
Chelmsford	MA	01824
City/Town	State	Zip Code
(978) 496-6547		

Fax Number (if applicable)

B. Determinations

Phone Number

- 1. I request the Boston Conservation make the following determination(s). Check any that apply: Comission
 - a. whether the **area** depicted on plan(s) and/or map(s) referenced below is an area subject to jurisdiction of the Wetlands Protection Act.
 - b. whether the **boundaries** of resource area(s) depicted on plan(s) and/or map(s) referenced below are accurately delineated.
 - C. whether the **work** depicted on plan(s) referenced below is subject to the Wetlands Protection Act.
 - ☑ d. whether the area and/or work depicted on plan(s) referenced below is subject to the jurisdiction of any municipal wetlands ordinance or bylaw of:

City of Boston
Name of Municipality

e. whether the following scope of alternatives is adequate for work in the Riverfront Area as depicted on referenced plan(s).



Massachusetts Wetlands Protection Act M.G.L. c. 131, §40

C. Project Description

1. a. Project Location (use maps and plans to identify the location of the area subject to this request):

North Washington Street	Boston	
Street Address	City/Town	
NA - Eversource ROW (roadway)	NA - Eversource ROW (roadway)	
Assessors Map/Plat Number	Parcel/Lot Number	

b. Area Description (use additional paper, if necessary):

Existing paved right-of-way within Washington Street beginning at Harvard Street near City Square in Charlestown extending to the North Washington Street Bridge and then continuing from the downtown side of Bridge to Causeway Street in the City of Boston. The project is located at approximately the location of the mouth of the Charles River near the Charles River Dam and Inner Harbor.

c. Plan and/or Map Reference(s):

115kV Line Construction and Test Hole Locations Project	2/5/2021
Title	Date
Site Locus Figure 1	1/15/2021
Title	Date
Resource Areas Figure 2	1/15/2021
Title	Date

2. a. Work Description (use additional paper and/or provide plan(s) of work, if necessary):

The proposed underground electrical transmission line project will consist of replacing two 115 kilovolt (kV) lines within existing payed roadway within eight-inch coated steel pipe encased in fluidized thermal backfill. The pipes will be placed within a trench, and several pipe tie-in manholes will be installed. Temporary freeze pits will also be constructed. Following installation, all surfaces will be restored to original surface elevations and the Project will not result in any permanent impacts to jurisdictional resource areas. See Project Narrative for additional information.

Boston City/Town



Boston City/Town

WPA Form 1- Request for Determination of Applicability

Massachusetts Wetlands Protection Act M.G.L. c. 131, §40

C. Project Description (cont.)

b. Identify provisions of the Wetlands Protection Act or regulations which may exempt the applicant from having to file a Notice of Intent for all or part of the described work (use additional paper, if necessary).

Under 310 CMR 10.02(2)(b)2.i, the proposed installation of underground utilities within existing paved roadway is considered a "minor activity" that is temporary and has negligible impacts. Per 310 CMR 10.02(2)(a) and (b), the proposed activity is not subject to regulation when it falls within the 100-foot Buffer Zone or Riverfront Area. However, the project is located within Land Subject to Coastal Storm Flowage (LSCSF), for which there are no performance standards contained in 310 CMR 10. There will be no dredging, removing, filling, or altering of resource areas since activities will be conducted within existing paved roads. Because the project otherwise meets the criteria for a minor activity, the Applicant requests that the Commission issue a Negative Determination of Applicability.

- 3. a. If this application is a Request for Determination of Scope of Alternatives for work in the Riverfront Area, indicate the one classification below that best describes the project.
 - Single family house on a lot recorded on or before 8/1/96
 - Single family house on a lot recorded after 8/1/96
 - Expansion of an existing structure on a lot recorded after 8/1/96
 - Project, other than a single-family house or public project, where the applicant owned the lot before 8/7/96
 - New agriculture or aquaculture project
 - Public project where funds were appropriated prior to 8/7/96
 - Project on a lot shown on an approved, definitive subdivision plan where there is a recorded deed restriction limiting total alteration of the Riverfront Area for the entire subdivision
 - Residential subdivision; institutional, industrial, or commercial project
 - Municipal project
 - District, county, state, or federal government project
 - Project required to evaluate off-site alternatives in more than one municipality in an Environmental Impact Report under MEPA or in an alternatives analysis pursuant to an application for a 404 permit from the U.S. Army Corps of Engineers or 401 Water Quality Certification from the Department of Environmental Protection.

b. Provide evidence (e.g., record of date subdivision lot was recorded) supporting the classification above (use additional paper and/or attach appropriate documents, if necessary.)



Boston City/Town

Massachusetts Wetlands Protection Act M.G.L. c. 131, §40

D. Signatures and Submittal Requirements

I hereby certify under the penalties of perjury that the foregoing Request for Determination of Applicability and accompanying plans, documents, and supporting data are true and complete to the best of my knowledge.

I further certify that the property owner, if different from the applicant, and the appropriate DEP Regional Office were sent a complete copy of this Request (including all appropriate documentation) simultaneously with the submittal of this Request to the Conservation Commission.

Failure by the applicant to send copies in a timely manner may result in dismissal of the Request for Determination of Applicability.

Name and address of the property owner:

Eversource Energy	
Name	
247 Station Drive	
Mailing Address	
Westwood	
City/Town	
MA	02090
State	Zip Code

Signatures:

I also understand that notification of this Request will be placed in a local newspaper at my expense in accordance with Section 10.05(3)(b)(1) of the Wetlands Protection Act regulations.

nt. N. D. Fuero Signature of Applicant

720

Signature of Representative (if any)

01/28/2021 Date

01/28/2021

Date





EXTENSION FORM

The undersigned hereby allows the **Boston Conservation Commission** an extension of time, beyond the statutory limit, to review an application or issue a final decision under the Massachusetts Wetlands Protection Act, M.G.L. Chapter 131, Section 40, and the Boston Wetlands Ordinance, Boston City Code, Ordinances, Chapter 7-1.4d during the state of emergency declared by the Governor on March 10, 2020.

Peter	DeFusco	Everso	urce Energy
a. First Name	b. Last Name	c. Company	
247 Statior	n Drive		
d. Mailing Address			
Westwood		MA	02090
e. City/Town		f. State	g. Zip Code
(781) 441-8165	5	peter.defusc	co@eversource.com
h. Phone Number	i. Fax Number	j. Email address	
Peter N. D	eFusco Digitally of Digitally o	signed by Peter N. DeFusco 21.01.28 10:15:56 -05'00'	01/28/2021
Signature of Applica	ant		Date
a. First Name	b. Last Name	c. Company	
	of East Manie	el company	
d. Mailing Address			
e. City/Town		f. State	g. Zip Code
h. Phone Number	i. Fax Number	j. Email address	
Signature of Proper	ty Owner (if different)		Date

Applications will only be accepted when submitted with a properly executed Extension Form.



1. Introduction

On behalf of Eversource Energy, AECOM is submitting this Request for Determination of Applicability (RDA) application for the proposed replacement of two underground115 kilovolt (kV) electric transmission lines as well as the installation of pipe tie-in (transition) pits and manholes and temporary freeze pits within existing paved roadways in an Eversource right-of-way along North Washington Street beginning in Charlestown extending over the North Washington Street Bridge to Causeway Street in the City of Boston (Figure 1).

It should be noted that the new North Washington Street Bridge (Charlestown Bridge) over the Charles River is currently under construction. As the bridge construction was authorized under the State's footprint bridge program under the Transportation Bond Bill, the bridge and its appurtenances are exempt from Massachusetts Wetlands Protection Act (WPA) permitting and this RDA is only for the landside replacement of the electrical transmission lines located in the roadway (and bridge approaches) near the bridge.

Portions of the Project Site and temporary impacts are located within the 100-foot Buffer Zone to Coastal Bank, Land Subject to Coastal Storm Flowage (LSCSF) and 25-foot Waterfront Area (regulated by the City of Boston Wetlands Ordinance) associated with Inner Harbor at the confluence of the Charles River (Figure 2). The MassDEP map for the mouth of river depicts the river terminating at the Charles River Dam (locks) located to the west of the Project Site (Figure 2). The project will temporarily impact approximately 2,380 square feet (SF) of LSCSF during installation of the new transmission lines, manholes, and temporary freeze pits. All work within the 100-foot Buffer Zone, 25-foot Waterfront Area and LSCSF will take place within the existing paved right-of-way within the roadway layout; appropriate erosion and sedimentation controls will be implemented during construction; all surfaces will be restored to their original condition and elevation; and the Project will not result in any permanent impacts to jurisdictional areas.

Under 310 CMR 10.02(2)(b)2.i, the proposed installation of underground utilities within existing paved roadways is considered a "minor activity" that is temporary and has negligible impacts. Per 310 CMR 10.02(2)(a) and (b), the proposed activity is not subject to regulation when it falls within the 100-foot Buffer Zone or Riverfront Area. However, the project is also located within LSCSF, for which there are no performance standards contained in 310 CMR 10.00.

The proposed project qualifies as a "Limited Project" under the WPA regulations for coastal resource areas including 310 CMR 10.24(7)(b) for the construction of an underground public utility (electric transmission line). Because the Project otherwise meets the criteria for a minor activity, is a Limited Project and will not permanently alter any exisitng resource areas, the proponent respectfully requests that the Boston Conservation Commission issue a Negative Determination of Applicability.

2. Existing Conditions

The project in its entirety extends from Harvard Street in Charlestown to the North Washington Street Bridge and then extends from the North Washington Street Bridge to Causeway Street in the City of Boston (note the portion of transmission lines within the North Washington Street Bridge is not part of this RDA). Only the portions of the project that are located within LSCSF and the Buffer Zone are the subject of the RDA. The boundaries of the resource area located in close proximity to the proposed work (depicted on Figure 2, Appendix A) were identified using GIS mapping with data supplied from the MassGIS website and the City of Boston.

According to MassDEP maps of the mouth of river for the Charles River, the portion of the Charles River located adjacent to the North Washington Street Bridge area is not mapped as a river since the river starts at the Charles River Dam; therefore, the Site does not contain associated Riverfront Area.

2.1 Regulated Areas under the WPA and City of Boston

The Project area contains Coastal Bank, 100-foot Buffer Zone to Coastal Bank, LSCSF and 25-foot Waterfront Area (regulated by the City of Boston Wetlands Ordinance) associated with the Inner Harbor. These wetland resource areas are described in greater detail below. Wetland resource areas located on the site are subject to the Massachusetts Wetlands Protection Act (MGL C. 131, s. 40) and Regulations (310 CMR 10.00) and the City of Boston Wetlands Ordinance.

According to MassDEP maps of the mouth of river for the Charles River, the Charles River located adjacent to the North Washington Street Bridge terminates at the Charles River Dam (locks); therefore, the Site does not contain associated Riverfront Area.

2.1.1 Land Subject to Coastal Storm Flowage (310 CMR 10.04)

Land Subject to Coastal Storm Flowage is defined as land subject to any inundation caused by coastal storms up to and including that caused by the 100-year storm, surge or record or storm of record, whichever is greater. The areas mapped by the Federal Emergency Management Agency (FEMA) on community Flood Insurance Rate Maps (FIRM) as the 100-year flood plain within the coastal zone are included within LSCSF. As per FIRM panel 25025C0081J, effective March 16, 2016, the Project Site is located within an AE zone with a base flood elevation of 10 feet North American Vertical Datum (NAVD 88).

2.1.2 Coastal Bank (310 CMR 10.30)

The boundary of Coastal Bank of the Charles River in the Project area is defined by the top of the granite block seawall/abutments that form the side boundaries of the river. The WPA regulations and Boston Wetlands Protection Ordinance establish a 100-foot Buffer Zone from the top of the Coastal Bank. In addition, the Boston Wetlands Ordinance establishes a 25-foot Waterfront Area from the Coastal Bank.

Coastal Bank provides important vertical buffers and are significant to storm damage prevention and flood control. Portions of the proposed work is within 100 feet of a Coastal Bank, however, per 310 CMR 10.02(2)(a) and (b), the proposed activity is not subject to regulation when it falls within the 100-foot Buffer Zone or Riverfront Area.

2.1.3 Rare Species

According to the 14th Edition of the Massachusetts Natural Heritage & Endangered Species Program (NHESP) Atlas (August 1, 2017), there are no Priority Habitats of Rare Species, Estimated Habitats of Rare Wildlife or Certified Vernal Pools on or near the site.

Additionally, there are no Outstanding Resource Waters (ORWs) in the area.

3. Project Description

Eversource is proposing to replace two underground 115 kV lines and also install manholes within existing paved roadway beginning at Harvard Street in Charlestown extending to the North Washington Street Bridge and then continuing from the North Washington Street Bridge to Causeway Street in the City of Boston. The portion of the transmission lines within the North Washington Street Bridge was previously authorized via a 401 Water Quality Certification during the permitting process for the new bridge replacement project currently underway as it is part of the State's footprint bridge program and therefore is exempt from WPA permitting. Temporary freeze pits will be constructed in order to prevent spillage while making the splicing connection. Please note that only one of the proposed freeze pits and pipe tie-in transition manholes (MH Transition Pit #S2 and MH Freeze Pit #S2) is located within the 100-foot Buffer Zone subject to this RDA (the other freeze pits and manholes are located beyond any resource areas). The Project will temporarily impact approximately 2,380 SF of LSCSF during installation of the new transmission lines.

Generally, there are six principal phases of construction for an underground cable project within streets:

- Installation of BMPs and erosion control measures;
- Test pits to locate existing utilities;
- Temporary manhole/freeze pit installation;
- Trenching and pipe installation;
- Cable pulling, splicing, and testing; and
- Final pavement/surface restoration

The proposed underground electric lines will consist of three cables, each within an eight-inch coated steel pipe encased in fluidized thermal backfill (FTB). The pipes will be placed within a trench using the open cut trench method as described below.

3.1 Open Cut Trench Method

The method for underground electric line installation in roadways is open cut trenching. The open cut trench method consists of cutting the existing pavement and digging an excavation. The width of the trench will be marked on the street and is anticipated to be approximately seven feet in width and nine feet in depth. Dig Safe will be contacted, and the location of any other utilities will be marked. Following the pavement saw cut, the existing pavement will be removed and loaded into a dump truck for proper disposal. Pavement will be handled separately from soil and will be recycled at an asphalt batching plant. Trenches will be constructed using backhoes or excavators. A "clean trench" or "live loading" method will be used for removal or excavated soils, where soil will be loaded directly into a dump truck for temporary off-site stockpiling or hauling to an off-site facility for recycling, re-use and disposal. The excavated soil will not be stockpiled along the roadway.

Once excavated, the trench will be shored as required by soil conditions, Occupational Safety and Health Administration (OSHA) safety rules, and local and state regulations. All excavation, backfilling and safety practices will be done in accordance with Eversource Standards, as well as Department of Transportation Title 49 Part 192, Massachusetts Department of Labor and Industries Bulletin 12, and the U.S. Department of Labor OSHA Title 29 Part 1910. Excavated materials that meet Massachusetts Department of Telecommunications and Energy (MDTE) Standard 98-22 Section 8.8 guidelines were reused as backfill.

The proposed work will be done in coordination with the City of Boston Public Improvements Commission (PIC), the City of Boston Public Works Department (BPWD), the City of Boston Transportation Department (BTD), and the Boston Water & Sewer Commission (BWSC) to obtain the required Grants of Location (GOL) necessary to construct the underground facilities.

3.2 Pipe Tie-In Manholes and Freeze Pits

Pipe-tie in (transition) pits and manholes (MH) and temporary freeze pits are proposed as part of the Project. MH Transition Pit #S2 and MH Freeze Pit #S2 (downtown side of project) are part of this RDA since they are located within the 100-foot Buffer Zone (the other proposed manholes and freeze pits are located outside any resource area, so they are not part of the RDA). The pipe-tie in (transition) pit and manhole is approximately nine feet in width, eight feet in depth and 20 feet in length. The temporary freeze pit will be approximately eight feet in width, nine feet in depth and 14 feet in length. The freeze pit will be temporarily topped with an aboveground access shed and after the work is complete the shed will be removed. Test pits will be installed at regular intervals along the proposed line and in close proximity to the proposed manholes/freeze pit locations.

3.3 Cable Installation and Testing

Prior to cable installation, each pipe will be tested and cleaned by pulling a mandrel (a close-fitting cylinder designed to confirm a pipe's shape and size) and swab through the pipe. When the swab and mandrel have been pulled successfully, the pipe is ready for cable installation.

Three cables will be installed in each pipe. To install each cable section, a cable reel will be set up at the "pull-in" manhole and a cable puller will be set up at the "pull-out" manhole. Following the initial pulling of the mandrel and pulling line through each pipe, a hydraulic cable pulling winch and tensioner will be used to individually pull cable from the pull-in to the pull-out manhole. Once the complete cable system is installed, it will be field-tested. At the completion of successful testing, the line will be energized.

3.4 **Pavement Restoration**

Following installation of the underground electric line, roadway surfaces will be restored to preconstruction condition in accordance with the Department of Public Utilities "Standards to be Employed by Public Utility Operators When Restoring and of the Streets, Lanes and Highways in Municipalities" (D.T.E. 98-22) ("Repaving Standards") and municipal standards.

3.5 Best Management Practices

Potential impacts to resource areas would be due to excavation spillage, runoff or trench washout during significant rain conditions. These concerns will be addressed using various work procedures and the placement of protective barriers as follows:

- No work shall be performed adjacent to resource areas during significant rain events to minimize runoff and washout situations;
- Catch basins will be protected as needed with filter fabric to ensure that sediments do not enter the drainage system;
- Erosion controls will be utilized and inspected on a regular basis and maintained in working condition until all disturbed areas are stabilized;
- If appropriate, the contractor will seek authorization for dewatering discharges through a Remediation General Permit, and will manage any contaminated soil that may be found within the urban fill in accordance with MassDEP regulations;
- All trenches will be closed by a secure steel plate at the end of each day.

4. Regulatory Compliance

The proposed project qualifies as a "Limited Project" under the WPA regulations for coastal resource areas including 310 CMR 10.24(7)(b) for the construction of an underground public utility (electric transmission line).

As afforded at 310 CMR 10.24(7), it is within the issuing authority's discretion to consider the magnitude of the alteration and the significance of the project site to the interests identified in M.G.L. c. 131 § 40, the availability of reasonable alternatives to the proposed activities, the extent to which disturbances are minimized, and the extent to which mitigation measures, including restoration, are provided to contribute to the protection of the interests identified in M.G.L. c. 131 § 40.

In addition, under 310 CMR 10.02(2)(b)2.i, the proposed installation of underground utilities within existing paved roadways in Buffer Zone is considered a "minor activity" that is temporary and has negligible impacts.

4.1 Resource Area General Performance Standards

The WPA Regulations provide specific Performance Standards for work within wetland resource areas. The WPA Regulations nor the Boston Wetlands Ordinance provide performance standards for work within LSCSF; however, as previously described, the final condition and elevation of the area of LSCSF will not change and will remain to withstand wave action and erosion from a 100-year storm event.

4.1.1 Land Subject to Coastal Storm Flowage

LSCSF extends to the edge of the 100-year floodplain. LSCSF does not have any Performance Standards under the WPA Regulations or Boston Wetlands Ordinance. Work within LSCSF is temporary as all elevations within the LSCSF will be restored to the original pre-construction conditions. The project will temporarily impact approximately 2,380 SF of LSCSF during installation of the new transmission line.

The proposed project will have no adverse effect on coastal flooding because there will be no significant permanent changes to the existing elevations and levels of disturbance in the area. The final condition and elevation of the area of LSCSF will not change and will remain to withstand potential wave action and erosion from a 100-year storm event.

4.1.2 Coastal Bank

The Project activities take place within the 100-foot Buffer Zone and 25-foot Waterfront Area of Coastal Bank. However, there will be no dredging, removing, filling, or altering of a Coastal Bank as part of the Project because activities will be conducted within existing paved roads. Per 310 CMR 10.02(2)(a) and (b), the proposed activity is not subject to regulation when it falls within the 100-foot Buffer Zone. The Boston Wetland ordinance also does not have any additional performance standards for Coastal Bank. Therefore, the Project complies with the regulations.

4.1.3 25-foot Waterfront Area

The City of Boston Wetlands Ordinance affords protection of a 25-foot Waterfront Area which includes the area that extends 25 feet horizontally from the edge of any coastal beach, dune, bank, tidal flat, rocky intertidal shore, salt marsh or land containing shellfish; or any inland bank, lake, pond, intermittent stream, brook, creek or riverfront area.

The project site contains a 25-foot Waterfront Area that extends 25 feet from Coastal Bank of the granite block seawall/abutments.

The City of Boston local wetlands protection ordinance protects the following resource area values, including, but not limited to: protection of the public or private water supply and quality; protection of the public and private groundwater supply and quality; short term and long term coastal and

stormwater flood control, erosion and sedimentation control; storm damage prevention, including coastal storm flowage; protection of surface water supply and quality, including water pollution control; flood conveyance and storage; protection of fisheries, land containing shellfish, wildlife habitat, rare and endangered plant and animal species and habitat, wetland plant habitat, and recreation, and to protect the health, safety, and welfare of the public and to mitigate impacts from climate change.

The land area within the 25-foot Waterfront Area is currently a highly urbanized and densely developed commercial area that has been previously disturbed from past land use activities that contains buildings, residential apartment buildings and existing paved roadway and bridge approaches associated with the North Washington Street Bridge.

The Project Area and the 25-foot Waterfront Area is associated with the roadway and bridge approaches. The work will not result in direct or indirect impacts to any resource area values, as the proposed work is located underground, beneath existing paved roads, and the 25-foot Waterfront Area will be restored to pre-construction conditions.

4.2 Compliance with Massachusetts Stormwater Policy

There are no new discharges or increase of impervious surfaces associated with the proposed project; therefore, this project is not subject to provisions of the Massachusetts Stormwater Standards or Policy. All underground transmission line work and manhole installations will be conducted within existing paved roadways.

4.3 Climate Change Resiliency

The Project Site consists of a paved right-of-way which protects the interest of storm damage prevention or flood control. However, the Project will not change the current characteristic of the Site, and work will be completed prior to any anticipated increase in the duration or intensity of flooding events due to climate change. Climate change resiliency to the Coastal Bank will be maintained during construction because no alterations will occur to Coastal Bank. No changes will be made to the current effectiveness of storm damage prevention and flood control that the Coastal Bank may have. Work will be completed prior to any anticipated increase in the duration or intensity of flooding events due to future climate change.

Eversource is committed to climate change resiliency by being a lead example in emissions reduction and setting goals to achieve carbon neutrality. They are quantifying, disclosing, and reducing their carbon footprint, and their goal is to become carbon neutral in operations by 2030. Eversource is focused on clean energy and finding innovative solutions to mitigate their operational emissions. Eversource carries these values into their day-to-day projects. The Eversource 2019 Sustainability Report provides details on their progress and future goals in terms of becoming a more climateresilient company.

5. Summary

The replacement of Eversource's 115 kV utility lines is necessary maintenance associated with the new bridge and is considered a "minor activity" and Limited Project. The Project will not result in direct permanent impacts to jurisdictional wetland resource areas including the LSCSF and Coastal Bank. All elevations will be restored within the LSCSF and work will be conducted within the paved roads of the right-of-way, therefore will not alter any part of the Coastal Bank. Appropriate erosion and sediment controls will be implemented during construction. Therefore, the applicant requests that the Boston Conservation Commission issue a Negative Determination of Applicability.

6. References

Eversource. *Eversource 2019 Sustainability Report*. 2019 https://www.eversource.com/content/docs/default-source/community/sustainability-report-full-2019.pdf

MassDEP. Massachusetts Erosion and Sediment Control Guidelines for Urban and Suburban Areas: A Guide for Planners, Designers, and Municipal Officials. 1997.

MassGIS. Areas of Critical Environmental Concern datalayer, April 2009. Available online:

http://www.mass.gov/anf/research-and-tech/it-serv-and-support/application-serv/office-ofgeographicinformation-massgis/datalayers/acecs.html. Accessed January 12, 2021.

- MassGIS. FEMA FIRM Flood Insurance Rate Map, Map Number25025C0018J, Effective Date March 16, 2016. <u>http://www.mass.gov/anf/research-and-tech/it-serv-and-support/application-serv/office-of-geographic-information-massgis/datalayers/nfhl.html</u>. Accessed January 6, 2021.
- MassGIS. OLIVER: MassGIS's Online Mapping Tool. http://maps.massgis.state.ma.us/map_ol/oliver.php Accessed January 12, 2021.

MassGIS. Outstanding Resource Waters datalayer, March 2010. Available online:

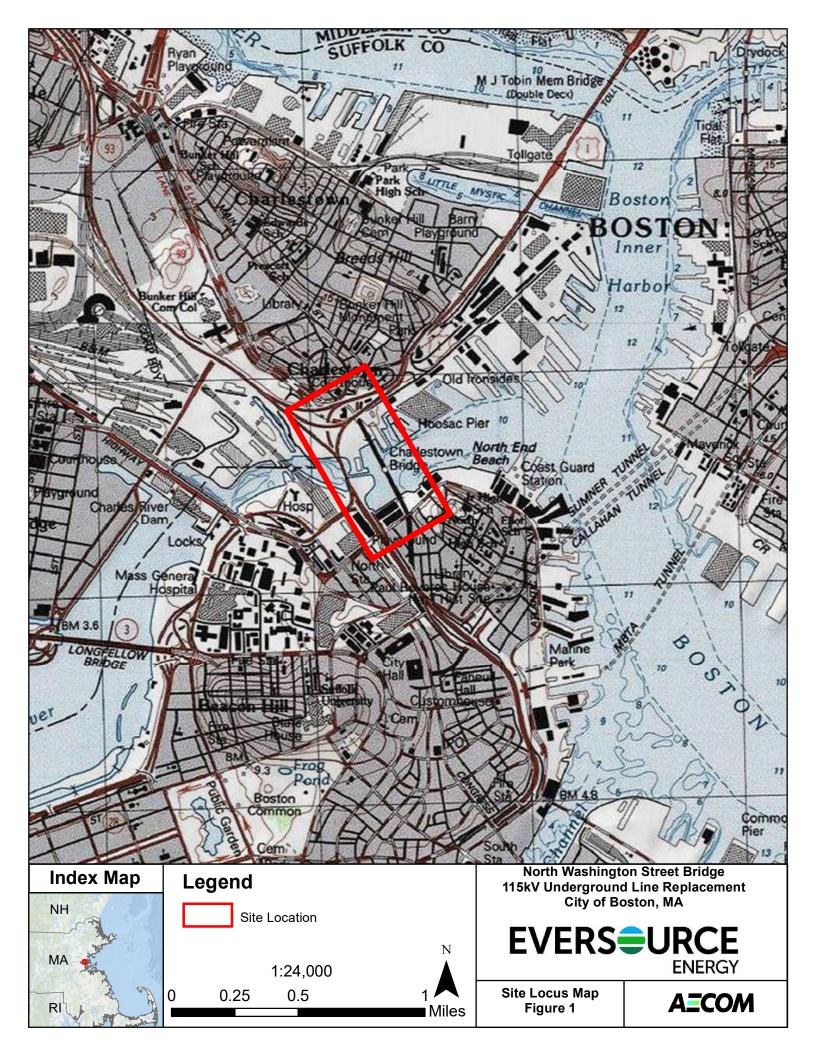
http://www.mass.gov/anf/research-and-tech/it-serv-and-support/application-serv/office-ofgeographicinformation-massgis/datalayers/orw.html Accessed January 12, 2021.

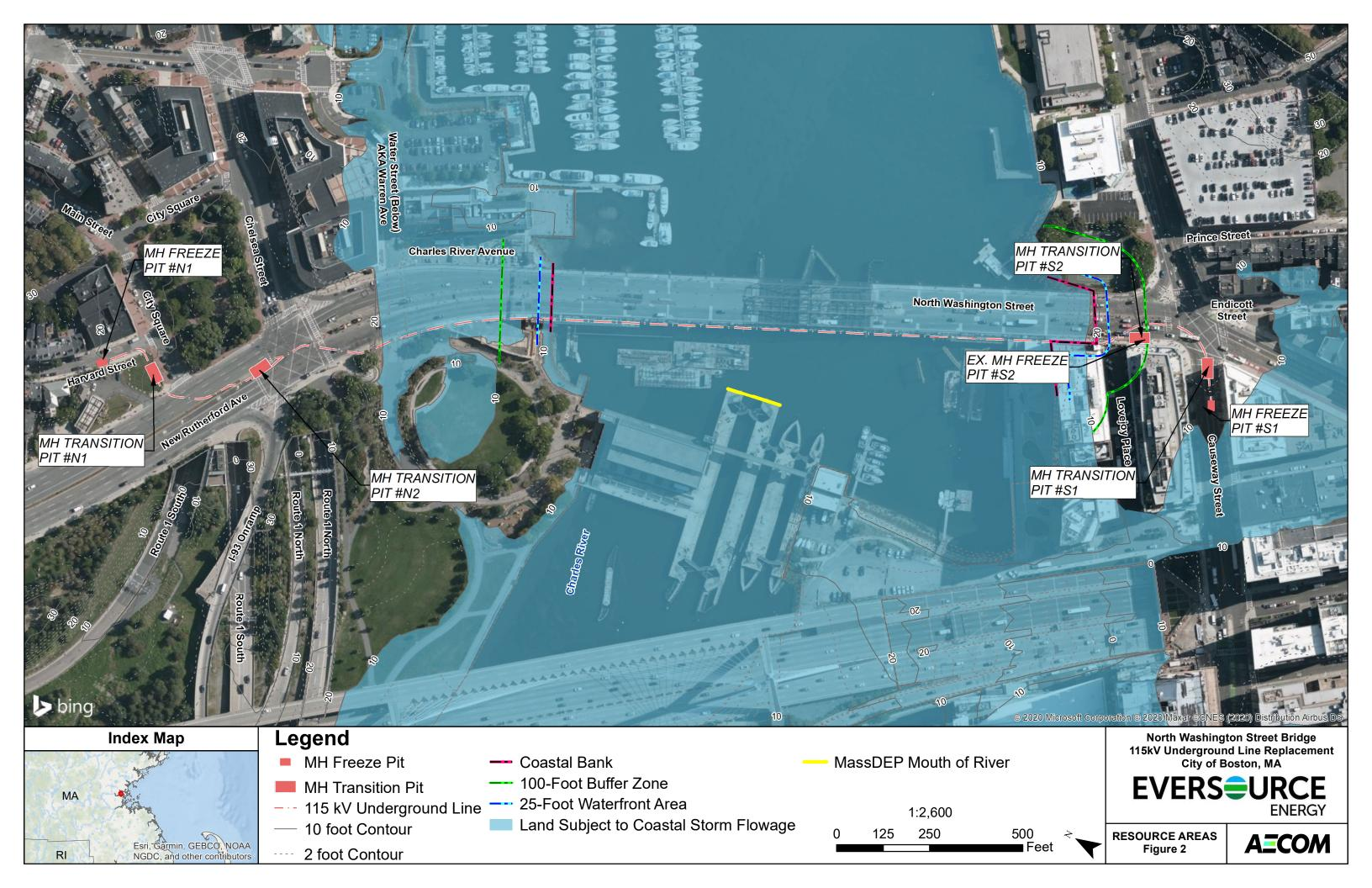
Natural Heritage and Endangered Species Program – Massachusetts Division of Fisheries & Wildlife. NHESP Atlas – 2017 Priority and Estimated Habitat. <u>http://maps.massgis.state.ma.us/PRI_EST_HAB/viewer.htm</u>. Accessed January 6, 2021.


U.S. Environmental Protection Agency. *Developing Your Stormwater Pollution Prevention Plan: A Guide for Construction Sites* (Office of Water Report EPA 833-B-09-002). February 2009.

Attachment A

Figures and Plan







, HLOON			
75'	150'		
SCALE IN FEET			
		_	

Attachment B

Abutters Notifications

PID	OWNER	ADDRESSEE	MAILING ADDRESS	MAILING CITY STATE	MAILING ZIP CODE	LOCATION ADDRESS	LOCATION CITY	ZIP CODE
203570015	MASS TURNPIKE AUTHORITY	MASS TURNPIKE AUTHORITY	CHELSEA ST	CHARLESTOWN MA	2129	CHELSEA ST	CHARLESTOWN	2129
203570020	GATEWAY DEVELOPERS LLC	GATEWAY DEVELOPERS LLC	1 UNIVERSITY AV STE 110	WESTWOOD MA	2090	CHELSEA ST	CHARLESTOWN	2129
203591000	TUDOR WHARF HOTEL RLTY LLC	TUDOR WHARF HOTEL RLTY LLC	ONE POST OFFICE SQUARE #3100	BOSTON MA	2109	44 CHARLES RIVER AV	CHARLESTOWN	2129
203591002	COMM OF MASS M D C	COMM OF MASS M D C	CHARLES RIVER AVE	CHARLESTOWN MA	2129	CHARLES RIVER AV	CHARLESTOWN	2129
203594000	CONSTITUTION PLAZA ASSOCS	CONSTITUTION PLAZA ASSOCS	9 WEST BROAD ST 2ND FL	STAMFORD CT	6902	75 CONSTITUTION RD	CHARLESTOWN	2129
203594100	MASS PORT AUTHORITY	MASS PORT AUTHORITY	1 HARBORSIDE DR #200S	EAST BOSTON MA	2128	CONSTITUTION RD	CHARLESTOWN	2129
203958010	COMMONWEALTH OF MASS	COMMONWEALTH OF MASS	CITY SQ	CHARLESTOWN MA	2129	CITY SQ	CHARLESTOWN	2129
203963000	COMMONWEALTH OF MASS	COMMONWEALTH OF MASS	AUSTIN	CHARLESTOWN MA	2129	AUSTIN ST	CHARLESTOWN	2129
203965000	COMM OF MASS	COMM OF MASS	FRONT	CHARLESTOWN MA	2129	FRONT ST	CHARLESTOWN	2129
203966000	COMMONWEALTH OF MASS	COMMONWEALTH OF MASS	WARREN AVE	CHARLESTOWN MA	2129	WARREN AV	CHARLESTOWN	2129
301423001	SAN ANTONIO DIPADOVA	SAN ANTONIO DIPADOVA	201 ENDICOTT ST	BOSTON MA	2113	201 203 ENDICOTT ST	BOSTON	2113
301424000	DAMORE MASSIMINO TS	DAMORE MASSIMINO TS	3 GRAPEVINE RD	DANVERS MA	1923	205 207 ENDICOTT ST	BOSTON	2113
301425000	BONETTI MICHAEL	BONETTI MICHAEL	59 HULL ST	BOSTON MA	2113	209 209A ENDICOTT ST	BOSTON	2113
301426000	MORETTI GERALD J ETAL	MORETTI GERALD J ETAL	211 ENDICOTT	BOSTON MA	2113	211 ENDICOTT ST	BOSTON	2113
301428000	FERRARA ANNA	FERRARA ANNA	19 CONSTITUTION RD	STONEHAM MA	2180	215 217 ENDICOTT ST	BOSTON	2113
301429000	FRATTAROLI FILIPPO	FRATTAROLI FILIPPO	283 CAUSEWAY ST	BOSTON MA	2114	219 ENDICOTT ST	BOSTON	2113
301434000	PDJM LLC	PDJM LLC	283 CAUSEWAY ST	BOSTON MA	2113	164 PRINCE ST	BOSTON	2113
301435000	KINGLSEY BRIGHTWOOD LLC	KINGLSEY BRIGHTWOOD LLC	92 HIGH ST SUITE 22	MEDFORD MA	2155	162 PRINCE ST	BOSTON	2113
301436000	MANCUSO JOSEPH P	MANCUSO JOSEPH P	160 PRINCE ST	BOSTON MA	2113	160 PRINCE ST	BOSTON	2113
301437000	PRINCE ST CONDOMINIUM TR	PRINCE ST CONDOMINIUM TR	152 PRINCE	BOSTON MA	2113	152 158 PRINCE ST	BOSTON	2113
301437002	ELLRODT GREGORY C	ELLRODT GREGORY C	156 PRINCE ST #10	BOSTON MA	2113	156 PRINCE ST #10	BOSTON	2113
301437004	PRINCE RENTALS LLC	PRINCE RENTALS LLC	156 PRINCE ST #9	BOSTON MA	2113	156 PRINCE ST #9	BOSTON	2113
301437006	BYERS JOSEPH R III	BYERS JOSEPH R III	156 PRINCE ST UNIT 12	BOSTON MA	2113	156 PRINCE ST #12	BOSTON	2113
301437008	COSGRIFF EILEEN M	COSGRIFF EILEEN M	156 PRINCE ST	BOSTON MA	2113	156 PRINCE ST #11	BOSTON	2113
301437010	PEREIRA ELIZABETH	PEREIRA ELIZABETH	156 PRINCE ST #14	BOSTON MA	2113	156 PRINCE ST #14	BOSTON	2113
301437012	CALVERT BRIAN W	CALVERT BRIAN W	156 PRINCE ST #13	BOSTON MA	2113	156 PRINCE ST #13	BOSTON	2113
301437014	SEAN SANGER REVOCABLE TRUST	SEAN SANGER REVOCABLE TRUST	156 PRINCE ST #16	BOSTON MA	2113	156 PRINCE ST #16	BOSTON	2113
301437016	WALOGA GERALDINE	WALOGA GERALDINE	156 PRINCE ST #15	BOSTON MA	2113	156 PRINCE ST #15	BOSTON	2113
301437018	WARREN KIMBERLY	WARREN KIMBERLY	152 PRINCE ST #2	BOSTON MA	2113	152 PRINCE ST #2	BOSTON	2113
301437020	LOUIS J LANZILLO JR	LOUIS J LANZILLO JR	152 PRINCE ST #1	BOSTON MA	2113	154 PRINCE ST #1	BOSTON	2113
301437022	PEARLSON MATTHEW	PEARLSON MATTHEW	152 PRINCE ST #4	BOSTON MA	2113	152 PRINCE ST #4	BOSTON	2113
301437024	JMR LIVING TRUST	JMR LIVING TRUST	152 PRINCE ST #3	BOSTON MA	2113	152 PRINCE ST #3	BOSTON	2113
301437026	CANDLISH SEAN P	CANDLISH SEAN P	152 PRINCE ST #6	BOSTON MA	2113	152 PRINCE ST #6	BOSTON	2113

301437028	IPPOLITO JEFFREY S	IPPOLITO JEFFREY S	152 PRINCE ST #5	BOSTON MA	2113	152 PRINCE ST #5	BOSTON	2113
301437030	BADER ANDREA E	BADER ANDREA E	213 ENDICOTT ST	BOSTON MA	2113	152 PRINCE ST #8	BOSTON	2113
301437032	ROSEN STEPHEN	ROSEN STEPHEN	12 PIEDMONT ST #5	BOSTON MA	2116	152 PRINCE ST #7	BOSTON	2113
301439000	ELISA GENNARI REVOCABLE	ELISA GENNARI REVOCABLE	148HF PRINCE ST	BOSTON MA	2113	150 148H PRINCE ST	BOSTON	2113
301440000	CAPPELLO LAUREEN M	CAPPELLO LAUREEN M	146 PRINCE ST	BOSTON MA	2113	146 PRINCE ST	BOSTON	2113
301473000	AM PROJECT 169 NWS LLC	AM PROJECT 169 NWS LLC	2 OLIVER ST 10TH FLR	BOSTON MA	2110	169 N WASHINGTON ST	BOSTON	2113
301474000	N WASHINGTON DEVELOP LLC	N WASHINGTON DEVELOP LLC	220 BOYLSTON ST #1003	BOSTON MA	2116	181 183 N WASHINGTON ST	BOSTON	2113
301475000	DELLO RUSSO MICHAEL ETAL	DELLO RUSSO MICHAEL ETAL	24 FLEET ST	BOSTON MA	2113	ENDICOTT ST	BOSTON	2113
301478002	SPUNGIN LINDSAY	SPUNGIN LINDSAY	206 ENDICOTT ST #1	BOSTON MA	2113	206 ENDICOTT ST #1	BOSTON	2113
301478004	TAJIOUTI ROBIN A	TAJIOUTI ROBIN A	206 ENDICOTT ST #2	BOSTON MA	2113	206 ENDICOTT ST #2	BOSTON	2113
301478006	LUCIANO DAVID G	LUCIANO DAVID G	206 ENDICOTT ST #3	BOSTON MA	2113	206 ENDICOTT ST #3	BOSTON	2113
301478008	LUCIANO DAVID G BE	LUCIANO DAVID G BE	206 ENDICOTT ST #4	BOSTON MA	2113	206 ENDICOTT ST #4	BOSTON	2113
301510000	GPT PROPERTIES TRUST	GPT PROPERTIES TRUST	27-33 MEDFORD ST	BOSTON MA	2114	27 33 MEDFORD ST	BOSTON	2114
301511000	N & P ASSOCIATES LLC	N & P ASSOCIATES LLC	181 DUDLEY RD	NEWTON MA	2459	126 132 N WASHINGTON ST	BOSTON	2114
301512000	I ZUSSSMAN 219 RREALTY TRUST	I ZUSSSMAN 219 RREALTY TRUST	93 UNION ST #315	NEWTON MA	2459	124 96 N WASHINGTON ST	BOSTON	2114
301517000	BEVERLY-BOSTON LP	BEVERLY-BOSTON LP	93 UNION ST	NEWTON MA	2459	239 245 CAUSEWAY ST	BOSTON	2114
301518000	NINETY 8 NORTH LLC	NINETY 8 NORTH LLC	93 UNION ST	NEWTON MA	2459	6 24 MEDFORD ST	BOSTON	2114
301523005	BEVERLY STREET ACQUISITION	BEVERLY STREET ACQUISITION	177 MILK ST	BOSTON MA	2109	101 BEVERLY ST	BOSTON	2114
301523011	PELAGIO LLC	PELAGIO LLC	93 UNION ST STE 315	NEWTON MA	2459	CAUSEWAY ST	BOSTON	2114
301911000	COMM OF MASS	COMM OF MASS	122 BEVERLY ST	BOSTON MA	2114	150 CAUSEWAY ST	BOSTON	2114
301911025	PODIUM OWNER LP	PODIUM OWNER LP	800 BOYLSTON ST	BOSTON MA	2199	80 CAUSEWAY ST	BOSTON	2114
301911035	BOSTON GARDEN DEVELOPMENT	BOSTON GARDEN DEVELOPMENT	100 LEGENDS WAY	BOSTON MA	2114	100 LEGENDS WY	BOSTON	2114
301937000	SMITH HALLAM J TS	SMITH HALLAM J TS	175 ANDOVER ST	DANVERS MA	1923	600 COMMERCIAL ST	BOSTON	2109
303058001	CITY OF BOSTON	CITY OF BOSTON	ONE BOSTON PL	BOSTON MA	2108	585 COMMERCIAL ST	BOSTON	2109
303059000	COMMONWEALTH OF MASS	COMMONWEALTH OF MASS	551 COMMERCIAL	BOSTON MA	2113	551 COMMERCIAL ST	BOSTON	2109
303060000	BOSTON REDEVELOPMENT	BOSTON REDEVELOPMENT	60 COLUMBUS CI	NEW YORK NY	10023	160 -170 N WASHINGTON ST	BOSTON	2114
303060001	1 LOVEJOY WHARF BOSTON	1 LOVEJOY WHARF BOSTON	RELATED BEAL 177 MILK ST	BOSTON MA	2109	160 -170 N WASHINGTON ST	BOSTON	2114
303061010	CAUSEWAY PRIMARY CONDO TRST	CAUSEWAY PRIMARY CONDO TRST	1380 SOLDIERS FIELD RD	BRIGHTON MA	2135	226 - 250 CAUSEWAY ST	BOSTON	2114
303061012	IRE-RE CAUSEWAY LLC	IRE-RE CAUSEWAY LLC	3953 MAPLE AV STE 300	DALLAS TX	75219	226 CAUSEWAY ST #CC-53	BOSTON	2114
303061020	STRADA 234 CONDOMINIUM	STRADA 234 CONDOMINIUM	226 CAUSEWAY ST	BOSTON MA	2114	226 - 250 CAUSEWAY ST	BOSTON	2114
303061022	ZHOU XU	ZHOU XU	234 CAUSEWAY ST #701	BOSTON MA	2114	234 CAUSEWAY ST #701	BOSTON	2114
303061024	PUTNAM 234 ASSOCIATES LLC	PUTNAM 234 ASSOCIATES LLC	411 W PUTNAM AV SUITE 225	GREENWICH CT	6830	234 CAUSEWAY ST #702	BOSTON	2114
303061028	BOBO AL LLC	BOBO AL LLC	504 WEST LE ROY AV	ARCADIA CA	91007	234 CAUSEWAY ST #704	BOSTON	2114
303061030	WALSH JOHN D	WALSH JOHN D	234 CAUSEWAY ST # 705	BOSTON MA	2114	234 CAUSEWAY ST #705	BOSTON	2114

303061032	YENSAMOL REALTY TRUST	YENSAMOL REALTY TRUST	234 CAUSEWAY ST #706	BOSTON MA	2114	234 CAUSEWAY ST #706	BOSTON	2114
303061034	ESTRADA ALIETTE LUCERO	ESTRADA ALIETTE LUCERO	234 CAUSEWAY ST #707	BOSTON MA	2114	234 CAUSEWAY ST #707	BOSTON	2114
303061036	MURPHY EDWARD J JR	MURPHY EDWARD J JR	234 CAUSEWAY ST #708	BOSTON MA	2114	234 CAUSEWAY ST #708	BOSTON	2114
303061038	HISLOP PATRICIA M	HISLOP PATRICIA M	234 CAUSEWAY ST #709	BOSTON MA	2114	234 CAUSEWAY ST #709	BOSTON	2114
303061040	VICTORIA J DODD TRUST	VICTORIA J DODD TRUST	234 CAUSEWAY ST #710	BOSTON MA	2114	234 CAUSEWAY ST #710	BOSTON	2114
303061042	NICOLAI JENNIFER L	NICOLAI JENNIFER L	7575 PELICAN BAY BLVD #304	NAPLES FL	34108	234 CAUSEWAY ST #711	BOSTON	2114
303061044	234 CAUSEWAY 712 LLC	234 CAUSEWAY 712 LLC	234 CAUSEWAY ST # 712	BOSTON MA	2114	234 CAUSEWAY ST #712	BOSTON	2114
303061048	ODEON REALTY TRUST	ODEON REALTY TRUST	234 CAUSEWAY ST # 714	BOSTON MA	2114	234 CAUSEWAY ST #714	BOSTON	2114
303061052	RETTMAN BRIAN J	RETTMAN BRIAN J	234 CAUSEWAY ST #716	BOSTON MA	2114	234 CAUSEWAY ST #716	BOSTON	2114
303061054	CUNNIFF HELEN G	CUNNIFF HELEN G	234 CAUSEWAY ST #717	BOSTON MA	2114	234 CAUSEWAY ST #717	BOSTON	2114
303061056	CUCINATTI STEVEN	CUCINATTI STEVEN	234 CAUSEWAY ST #718	BOSTON MA	2114	234 CAUSEWAY ST #718	BOSTON	2114
303061058	ROZMUS JEFFREY M	ROZMUS JEFFREY M	234 CAUSEWAY ST #719	BOSTON MA	2114	234 CAUSEWAY ST #719	BOSTON	2114
303061062	SAI MUTUAL HOLDINGS LLC	SAI MUTUAL HOLDINGS LLC	1974 APPIAN WAY	SPRINGFIELD OH	45503	234 CAUSEWAY ST #721	BOSTON	2114
303061066	KE CAO	KE CAO	234 CAUSEWAY ST # 723	BOSTON MA	2114	234 CAUSEWAY ST #723	BOSTON	2114
303061068	KANJI AYESHA	KANJI AYESHA	234 CAUSEWAY ST #801	BOSTON MA	2114	234 CAUSEWAY ST #801	BOSTON	2114
303061070	TONTI SAMANTHA	TONTI SAMANTHA	234 CAUSEWAY ST # 802	BOSTON MA	2114	234 CAUSEWAY ST #802	BOSTON	2114
303061072	HEIMLICH GIA	HEIMLICH GIA	234 CAUSEWAY ST #803	BOSTON MA	2114	234 CAUSEWAY ST #803	BOSTON	2114
303061074	SPENCER ROBERT E	SPENCER ROBERT E	27 RIVERSIDE TERRACE	NORTH EASTON MA	2356	234 CAUSEWAY ST #804	BOSTON	2114
303061080	WYNARD JULIA BE	WYNARD JULIA BE	234 CAUSEWAY ST #807	BOSTON MA	2114	234 CAUSEWAY ST #807	BOSTON	2114
303061082	MITTAL VIJAY K	MITTAL VIJAY K	234 CAUSEWAY ST # 808	BOSTON MA	2114	234 CAUSEWAY ST #808	BOSTON	2114
303061084	HAYDON PHILIP G	HAYDON PHILIP G	234 CAUSEWAY ST #809	BOSTON MA	2114	234 CAUSEWAY ST #809	BOSTON	2114
303061086	SHEEHY MICHAEL K	SHEEHY MICHAEL K	234 CAUSEWAY ST #810	BOSTON MA	2114	234 CAUSEWAY ST #810	BOSTON	2114
303061088	LAZZARI JOSEPH T JR	LAZZARI JOSEPH T JR	234 CAUSEWAY ST #811	BOSTON MA	2114	234 CAUSEWAY ST #811	BOSTON	2114
303061090	DINITTO CHRISTOPHER V	DINITTO CHRISTOPHER V	234 CAUSEWAY ST #812	BOSTON MA	2114	234 CAUSEWAY ST #812	BOSTON	2114
303061092	OMALLEY TERRENCE A	OMALLEY TERRENCE A	234 CAUSEWAY ST #813	BOSTON MA	2114	234 CAUSEWAY ST #813	BOSTON	2114
303061094	LEY ROBIN V	LEY ROBIN V	234 CAUSEWAY ST #814	BOSTON MA	2114	234 CAUSEWAY ST #814	BOSTON	2114
303061096	MITCHELL MICHAEL J	MITCHELL MICHAEL J	234 CAUSEWAY ST #815	BOSTON MA	2114	234 CAUSEWAY ST #815	BOSTON	2114
303061098	234 CAUSEWAY STREET UNIT 816	234 CAUSEWAY STREET UNIT 816	234 CAUSEWAY ST #816	BOSTON MA	2114	234 CAUSEWAY ST #816	BOSTON	2114
303061100	TULLBERG SVEN	TULLBERG SVEN	234 CAUSEWAY ST #817	BOSTON MA	2114	234 CAUSEWAY ST #817	BOSTON	2114
303061102	DENISE A DOYLE 2016 TRUST	DENISE A DOYLE 2016 TRUST	234 CAUSEWAY ST #818	BOSTON MA	2114	234 CAUSEWAY ST #818	BOSTON	2114
303061104	KING VICTOR ALEXANDER	KING VICTOR ALEXANDER	234 CAUSEWAY ST #819	BOSTON MA	2114	234 CAUSEWAY ST #819	BOSTON	2114
303061108	EGY BRIAN C	EGY BRIAN C	234 CAUSEWAY ST #821	BOSTON MA	2114	234 CAUSEWAY ST #821	BOSTON	2114
303061110	SCANLON GARY T	SCANLON GARY T	15 CLIFF ROAD	SWAMPSCOTT MA	1907	234 CAUSEWAY ST #822	BOSTON	2114
303061116	SOULIOTIS THOMAS P	SOULIOTIS THOMAS P	234 CAUSEWAY ST # 902	BOSTON MA	2114	234 CAUSEWAY ST #902	BOSTON	2114

303061118	CHABRIER LOUIS	CHABRIER LOUIS	234 CAUSEWAY ST #903	BOSTON MA	2114	234 CAUSEWAY ST #903	BOSTON	2114
303061120	KLEBANER LINA	KLEBANER LINA	234 CAUSEWAY ST #904	BOSTON MA	2114	234 CAUSEWAY ST #904	BOSTON	2114
303061126	BARRIEAU MORGAN T	BARRIEAU MORGAN T	234 CAUSEWAY ST #907	BOSTON MA	2114	234 CAUSEWAY ST #907	BOSTON	2114
303061128	WATTENDORF HEIDI	WATTENDORF HEIDI	234 CAUSEWAY ST #908	BOSTON MA	2114	234 CAUSEWAY ST #908	BOSTON	2114
303061130	COCHRANE NICHOLAS	COCHRANE NICHOLAS	234 CAUSEWAY ST #909	BOSTON MA	2114	234 CAUSEWAY ST #909	BOSTON	2114
303061132	KING VANESSA E	KING VANESSA E	234 CAUSEWAY ST #910	BOSTON MA	2114	234 CAUSEWAY ST #910	BOSTON	2114
303061134	HOLMAN ALLISON	HOLMAN ALLISON	234 CAUSEWAY ST #911	BOSTON MA	2114	234 CAUSEWAY ST #911	BOSTON	2114
303061140	WYMAN BRIAN J	WYMAN BRIAN J	234 CAUSEWAY ST #914	BOSTON MA	2114	234 CAUSEWAY ST #914	BOSTON	2114
303061144	MOULI KONDA B C	MOULI KONDA B C	234 CAUSEWAY ST #916	BOSTON MA	2114	234 CAUSEWAY ST #916	BOSTON	2114
303061146	FORSYTHE JOSEPH A	FORSYTHE JOSEPH A	234 CAUSEWAY ST #917	BOSTON MA	2114	234 CAUSEWAY ST #917	BOSTON	2114
303061148	NOGUEIRA SCOTT	NOGUEIRA SCOTT	234 CAUSEWAY ST #918	BOSTON MA	2114	234 CAUSEWAY ST #918	BOSTON	2114
303061150	BAKER MARIE	BAKER MARIE	11 ASPEN CIR	GILFORD NH	3249	234 CAUSEWAY ST #919	BOSTON	2114
303061152	BROOKS DEBORAH J	BROOKS DEBORAH J	234 CAUSEWAY ST #920	BOSTON MA	2114	234 CAUSEWAY ST #920	BOSTON	2114
303061154	FU RONG	FU RONG	234 CAUSEWAY ST #921	BOSTON MA	2114	234 CAUSEWAY ST #921	BOSTON	2114
303061160	MCMAHON JEFFREY K	MCMAHON JEFFREY K	234 CAUSEWAY ST #1001	BOSTON MA	2114	234 CAUSEWAY ST #1001	BOSTON	2114
303061164	BELANGER PAUL H	BELANGER PAUL H	234 CAUSEWAY ST #1003	BOSTON MA	2114	234 CAUSEWAY ST #1003	BOSTON	2114
303061166	ZAHKA JAMES G	ZAHKA JAMES G	234 CAUSEWAY ST #1004	BOSTON MA	2114	234 CAUSEWAY ST #1004	BOSTON	2114
303061168	KLEIN ALEXANDER	KLEIN ALEXANDER	234 CAUSWAY ST #1006	BOSTON MA	2114	234 CAUSEWAY ST #1005	BOSTON	2114
303061170	KLEIN ALEXANDER	KLEIN ALEXANDER	234 CAUSEWAY ST #1006	BOSTON MA	2114	234 CAUSEWAY ST #1006	BOSTON	2114
303061172	SWEENEY PATRICK	SWEENEY PATRICK	234 CAUSEWAY ST #1007	BOSTON MA	2114	234 CAUSEWAY ST #1007	BOSTON	2114
303061174	DIPPLE ELIZABETH A	DIPPLE ELIZABETH A	234 CAUSEWAY ST UNIT 1008	BOSTON MA	2114	234 CAUSEWAY ST #1008	BOSTON	2114
303061177	DECAPO YAEL	DECAPO YAEL	234 CAUSEWAY ST #1010	BOSTON MA	2114	234 CAUSEWAY ST #1010	BOSTON	2114
303061182	YU CHI-TEH	YU CHI-TEH	234 CAUSEWAY ST #1012	BOSTON MA	2114	234 CAUSEWAY ST #1012	BOSTON	2114
303061184	AKISKALOS THEODORE	AKISKALOS THEODORE	234 CAUSEWAY ST #1013	BOSTON MA	2114	234 CAUSEWAY ST #1013	BOSTON	2114
303061188	SAVAGE ERIC	SAVAGE ERIC	234 CAUSEWAY ST #1015	BOSTON MA	2114	234 CAUSEWAY ST #1015	BOSTON	2114
303061192	MARTOMA MATHEW C	MARTOMA MATHEW C	21218 ST ANDREWS BLVD #720	BOCA RATON FL	33433	234 CAUSEWAY ST #1102	BOSTON	2114
303061196	CUTLER ELIZABETH L	CUTLER ELIZABETH L	234 CAUSEWAY ST #1107	BOSTON MA	2114	234 CAUSEWAY ST #1104	BOSTON	2114
303061198	YU PAUL B	YU PAUL B	234 CAUSEWAY ST #1105	BOSTON MA	2114	234 CAUSEWAY ST #1105	BOSTON	2114
303061200	TREFF GARY	TREFF GARY	234 CAUSEWAY ST #1106	BOSTON MA	2114	234 CAUSEWAY ST #1106	BOSTON	2114
303061202	SALTIN COREY	SALTIN COREY	234 CAUSEWAY ST #1107	BOSTON MA	2114	234 CAUSEWAY ST #1107	BOSTON	2114
303061204	PEACOCK THOMAS E	PEACOCK THOMAS E	234 CAUSEWAY ST #1108	BOSTON MA	2114	234 CAUSEWAY ST #1108	BOSTON	2114
303061206	JACOBS JOEL	JACOBS JOEL	234 CAUSEWAY ST #1109	BOSTON MA	2114	234 CAUSEWAY ST #1109	BOSTON	2114
303061208	WEINBERGER AARON	WEINBERGER AARON	234 CAUSEWAY ST #1110	BOSTON MA	2114	234 CAUSEWAY ST #1110	BOSTON	2114
303061212	COMSTOCK MARC W	COMSTOCK MARC W	234 CAUSEWAY ST #1201	BOSTON MA	2114	234 CAUSEWAY ST #1201	BOSTON	2114

303061214	HOLLORAN MARTIN	HOLLORAN MARTIN	234 CAUSEWAY ST #1202	BOSTON MA	2114	234 CAUSEWAY ST #1202	BOSTON	2114
303061216	BABAJANE HASSAN	BABAJANE HASSAN	234 CAUSEWAY ST #1203	BOSTON MA	2114	234 CAUSEWAY ST #1203	BOSTON	2114
303061218	KANKKUNEN ANTTI M	KANKKUNEN ANTTI M	234 CAUSEWAY ST # 1204	BOSTON MA	2114	234 CAUSEWAY ST #1204	BOSTON	2114
303061220	METLAB INVESTMENTS CORP	METLAB INVESTMENTS CORP	240 E 47TH ST #39D	NEW YORK NY	10017	234 CAUSEWAY ST #1205	BOSTON	2114
303061222	RYAN BARBARA RAE	RYAN BARBARA RAE	234 CAUSEWAY ST #1206	BOSTON MA	2114	234 CAUSEWAY ST #1206	BOSTON	2114
303061224	VOGG MARC ANDREAS	VOGG MARC ANDREAS	234 CAUSEWAY ST UNIT 1207	BOSTON MA	2114	234 CAUSEWAY ST #1207	BOSTON	2114
303061226	WENDELL JOHN H	WENDELL JOHN H	234 CAUSEWAY ST #1208	BOSTON MA	2114	234 CAUSEWAY ST #1208	BOSTON	2114
303061228	MILLER REBECCA	MILLER REBECCA	2 - 5 BATTERY WHARF #4309	BOSTON MA	2109	234 CAUSEWAY ST #1209	BOSTON	2114
303061230	MCQUAID ADAM	MCQUAID ADAM	234 CAUSEWAY ST #1210	BOSTON MA	2114	234 CAUSEWAY ST #1210	BOSTON	2114
303061232	NAJNIGIER FAMILY TRUST	NAJNIGIER FAMILY TRUST	234 CAUSEWAY ST #1211	BOSTON MA	2114	234 CAUSEWAY ST #1211	BOSTON	2114
303061234	MSCISZ CHRISTOPHER	MSCISZ CHRISTOPHER	234 CAUSEWAY ST #1212	BOSTON MA	2114	234 CAUSEWAY ST #1212	BOSTON	2114
303061236	CLOUGH JEANETTE	CLOUGH JEANETTE	234 CAUSEWAY ST # 1213	BOSTON MA	2114	234 CAUSEWAY ST #1213	BOSTON	2114
303063000	LOVEJOY WHARF CONDOMINIUM	LOVEJOY WHARF CONDOMINIUM	60 COLUMBUS CI	NEW YORK NY	10023	100 LOVEJOY WH	BOSTON	2114
303063001	COMMONWEALTH OF MASS	COMMONWEALTH OF MASS	10 PARK PLZ	BOSTON MA	2116	CAUSEWAY ST	BOSTON	2114
303063012	RELATED LOVEJOY RESIDENTIAL	RELATED LOVEJOY RESIDENTIAL	177 MILK STREET	BOSTON MA	2109	100 LOVEJOY WH #3A	BOSTON	2114
303063034	RELATED LOVEJOY RESIDENTIAL	RELATED LOVEJOY RESIDENTIAL	100 LOVEJOY WHARF UNIT 4H	BOSTON MA	2114	100 LOVEJOY WH #4H	BOSTON	2114
303063036	RELATED LOVEJOY RESIDENTIAL	RELATED LOVEJOY RESIDENTIAL	1006 3RD PL SE	WASHINGTON DC	20003	100 LOVEJOY WH #4J	BOSTON	2114
303063038	RELATED LOVEJOY RESIDENTIAL	RELATED LOVEJOY RESIDENTIAL	67 1ST ST	GARDEN CITY NY	11530	100 LOVEJOY WH #4K	BOSTON	2114
303063040	RELATED LOVEJOY RESIDENTIAL	RELATED LOVEJOY RESIDENTIAL	100 LOVEJOY WH #4L	BOSTON MA	2114	100 LOVEJOY WH #4L	BOSTON	2114
303063042	GATCHALIAN RENETITO	GATCHALIAN RENETITO	100 LOVEJOY WHARF UNIT 4M	BOSTON MA	2114	100 LOVEJOY WH #4M	BOSTON	2114
303063044	RELATED LOVEJOY RESIDENTIAL	RELATED LOVEJOY RESIDENTIAL	100 LOVEJOY WH #4N	BOSTON MA	2114	100 LOVEJOY WH #4N	BOSTON	2114
303063048	RELATED LOVEJOY RESIDENTIAL	RELATED LOVEJOY RESIDENTIAL	1 HART LANE	BARRINGTON RI	2806	100 LOVEJOY WH #4Q	BOSTON	2114
303063050	RELATED LOVEJOY RESIDENTIAL	RELATED LOVEJOY RESIDENTIAL	416 MARLBOROUGH ST STE #307	BOSTON MA	2115	100 LOVEJOY WH #5A	BOSTON	2114
303063058	RELATED LOVEJOY RESIDENTIAL	RELATED LOVEJOY RESIDENTIAL	100 LOVEJOY WHF UNIT #5E	BOSTON MA	2114	100 LOVEJOY WH #5E	BOSTON	2114
303063064	CHEN SHIXIONG	CHEN SHIXIONG	15 LAUREL BLUFF COURT	COLUMBIA SC	29229	100 LOVEJOY WH #5H	BOSTON	2114
303063066	RELATED LOVEJOY RESIDENTIAL	RELATED LOVEJOY RESIDENTIAL	100 LOVEJOY WH #5J	BOSTON MA	2114	100 LOVEJOY WH #5J	BOSTON	2114
303063070	GONG YI	GONG YI	100 LOVEJOY WHARF #5-L	BOSTON MA	2114	100 LOVEJOY WH #5L	BOSTON	2114
303063072	DU SARAH	DU SARAH	30 RUSSELL ST #4	WALTHAM MA	2453	100 LOVEJOY WH #5M	BOSTON	2114
303063074	RELATED LOVEJOY RESIDENTIAL	RELATED LOVEJOY RESIDENTIAL	80 FAWCETT ST #563	CAMBRIDGE MA	2138	100 LOVEJOY WH #5N	BOSTON	2114
303063078	RELATED LOVEJOY RESIDENTIAL	RELATED LOVEJOY RESIDENTIAL	100 LOVEJOY WHARF #5-Q	BOSTON MA	2114	100 LOVEJOY WH #5Q	BOSTON	2114
303063080	SEIFRIED LESLIE M	SEIFRIED LESLIE M	100 LOVEJOY WHARF #6-A	BOSTON MA	2114	100 LOVEJOY WH #6A	BOSTON	2114
303063088	SIMMONDS LISHA	SIMMONDS LISHA	100 LOVEJOY WHARF #6-E	BOSTON MA	2114	100 LOVEJOY WH #6E	BOSTON	2114
303063090	RELATED LOVEJOY RESIDENTIAL	RELATED LOVEJOY RESIDENTIAL	240 DIVISION ST	HARRISBURG PA	17110	100 LOVEJOY WH #6F	BOSTON	2114
303063092	RELATED LOVEJOY RESIDENTIAL	RELATED LOVEJOY RESIDENTIAL	100 LOVEJOY WHARF #6G	BOSTON MA	2114	100 LOVEJOY WH #6G	BOSTON	2114

303063096	RELATED LOVEJOY RESIDENTIAL	RELATED LOVEJOY RESIDENTIAL	100 LOVEJOY WH #6J	BOSTON MA	2114	100 LOVEJOY WH #6J	BOSTON	2114
303063100	RELATED LOVEJOY RESIDENTIAL	RELATED LOVEJOY RESIDENTIAL	100 LOVEJOY WHARF #6-L	BOSTON MA	2114	100 LOVEJOY WH #6L	BOSTON	2114
303063102	YING WEIZHEN	YING WEIZHEN	100 LOVEJOY WHARF UNIT 6M	BOSTON MA	2114	100 LOVEJOY WH #6M	BOSTON	2114
303063104	DISSTON JACOB STEELMAN IV	DISSTON JACOB STEELMAN IV	100 LOVEJOY WHARF #6-N	BOSTON MA	2114	100 LOVEJOY WH #6N	BOSTON	2114
303063108	RELATED LOVEJOY RESIDENTIAL	RELATED LOVEJOY RESIDENTIAL	14 HATHAWAY RD	LEXINGTON MA	2420	100 LOVEJOY WH #7A	BOSTON	2114
303063120	RELATED LOVEJOY RESIDENTIAL	RELATED LOVEJOY RESIDENTIAL	100 LOVEJOY WH #7G	BOSTON MA	2114	100 LOVEJOY WH #7G	BOSTON	2114
303063122	ZHENG YI	ZHENG YI	100 LOVEJOY WHARF #7-H	BOSTON MA	2114	100 LOVEJOY WH #7H	BOSTON	2114
303063124	RELATED LOVEJOY RESIDENTIAL	RELATED LOVEJOY RESIDENTIAL	100 LOVEJOY WH #7J	BOSTON MA	2114	100 LOVEJOY WH #7J	BOSTON	2114
303063128	RELATED LOVEJOY RESIDENTIAL	RELATED LOVEJOY RESIDENTIAL	100 LOVEJOY WH UNIT 7L	BOSTON MA	2114	100 LOVEJOY WH #7L	BOSTON	2114
303063130	FANG FRED	FANG FRED	11 RUGGIERO WAY	MOUN OLIVE NJ	7828	100 LOVEJOY WH #7M	BOSTON	2114
303063132	MADRAS HASSAN	MADRAS HASSAN	64 WATERFORD POINTE	SUGAR LAND TX	77479	100 LOVEJOY WH #7N	BOSTON	2114
303063140	LOVEJOY 8C LLC	LOVEJOY 8C LLC	30 MONUMENT SQUARE STE #220	CONCORD MA	1742	100 LOVEJOY WH #8C	BOSTON	2114
303063156	RELATED LOVEJOY RESIDENTIAL	RELATED LOVEJOY RESIDENTIAL	100 LOVEJOY WHARF #8-L	BOSTON MA	2114	100 LOVEJOY WH #8L	BOSTON	2114
303063158	SECRIST RACHEL	SECRIST RACHEL	100 LOVEJOY WHARF #8-M	BOSTON MA	2114	100 LOVEJOY WH #8M	BOSTON	2114
303063164	LIM JENSEN	LIM JENSEN	100 LOVEJOY WHARF #8-Q	BOSTON MA	2114	100 LOVEJOY WH #8Q	BOSTON	2114
303063182	LOVEJOY 9J LLC	LOVEJOY 9J LLC	30 MONUMENT SQUARE	CONCORD MA	1742	100 LOVEJOY WH #9J	BOSTON	2114
303063186	ZHENG YI	ZHENG YI	100 LOVEJOY WHARF #9-L	BOSTON MA	2114	100 LOVEJOY WH #9L	BOSTON	2114
303063188	PERL DANIEL R	PERL DANIEL R	100 LOVEJOY WHARF #9-M	BOSTON MA	2114	100 LOVEJOY WH #9M	BOSTON	2114
303063190	SHAN MINGZHOU	SHAN MINGZHOU	85 SEAPORT BLVD APT #1306	BOSTON MA	2210	100 LOVEJOY WH #9N	BOSTON	2114
303063194	JIANG XIAOHUI	JIANG XIAOHUI	100 LOVEJOY WHARF #9-Q	BOSTON MA	2114	100 LOVEJOY WH #9Q	BOSTON	2114
303063212	NANTUCKET HOLDINGS I LLC	NANTUCKET HOLDINGS I LLC	60 COLUMBUS CI 18TH FL	NEW YORK NY	10023	100 LOVEJOY WH #10J	BOSTON	2114
303063216	YUKON HOLDINGS LLC	YUKON HOLDINGS LLC	60 COLUMBUS CI 19TH FLOOR	NEW YORK NY	10023	100 LOVEJOY WH #10L	BOSTON	2114
303063218	GAMPA GOVERDHAN	GAMPA GOVERDHAN	36 SEAVER FARM LANE	SOUTH GRAFTON MA	1560	100 LOVEJOY WH #10M	BOSTON	2114
303063222	RELATED LOVEJOY RESIDENTIAL	RELATED LOVEJOY RESIDENTIAL	100 LOVEJOY WH #10P	BOSTON MA	2114	100 LOVEJOY WH #10P	BOSTON	2114
303063224	RELATED LOVEJOY RESIDENTIAL	RELATED LOVEJOY RESIDENTIAL	100 LOVEJOY WHARF #10-Q	BOSTON MA	2114	100 LOVEJOY WH #10Q	BOSTON	2114
303063234	RELATED LOVEJOY RESIDENTIAL	RELATED LOVEJOY RESIDENTIAL	100 LOVEJOY WHARF #11-J	BOSTON MA	2114	100 LOVEJOY WH #11E	BOSTON	2114
303063236	RELATED LOVEJOY RESIDENTIAL	RELATED LOVEJOY RESIDENTIAL	100 LOVEJOY WH #11F	BOSTON MA	2114	100 LOVEJOY WH #11F	BOSTON	2114
303063242	SHANGHI TRUST	SHANGHI TRUST	100 LOVEJOY WHARF UNIT 11J	BOSTON MA	2114	100 LOVEJOY WH #11J	BOSTON	2114
303063248	RELATED LOVEJOY RESIDENTIAL	RELATED LOVEJOY RESIDENTIAL	31 HEARTHSTONE ROAD	EASTON MA	2375	100 LOVEJOY WH #11M	BOSTON	2114
303063254	RELATED LOVEJOY RESIDENTIAL	RELATED LOVEJOY RESIDENTIAL	109 JOHN STREET	NEWPORT RI	2840	100 LOVEJOY WH #11Q	BOSTON	2114
303063268	RELATED LOVEJOY RESIDENTIAL	RELATED LOVEJOY RESIDENTIAL	100 LOVEJOY WH #12G	BOSTON MA	2114	100 LOVEJOY WH #12G	BOSTON	2114
303063270	RELATED LOVEJOY RESIDENTIAL	RELATED LOVEJOY RESIDENTIAL	94 BIGELOW DR	SUDBURY MA	1776	100 LOVEJOY WH #12H	BOSTON	2114
303063272	RELATED LOVEJOY RESIDENTIAL	RELATED LOVEJOY RESIDENTIAL	100 LOVEJOY WHARF UNIT 12J	BOSTON MA	2114	100 LOVEJOY WH #12J	BOSTON	2114
303063276	BEACHBOX HOLDINGS II LLC	BEACHBOX HOLDINGS II LLC	60 COLUMBUS CI 18TH FLOOR	NEW YORK NY	10023	100 LOVEJOY WH #12L	BOSTON	2114

303063278	RELATED LOVEJOY RESIDENTIAL	RELATED LOVEJOY RESIDENTIAL	67 ALBERT AVE	BELMONT MA	2478	100 LOVEJOY WH #12M	BOSTON	2114
303063282	RELATED LOVEJOY RESIDENTIAL	RELATED LOVEJOY RESIDENTIAL	453 WASHINGTON ST	BOSTON MA	2111	100 LOVEJOY WH #12P	BOSTON	2114
303063284	RELATED LOVEJOY RESIDENTIAL	RELATED LOVEJOY RESIDENTIAL	1705 EDGAR LANE	CAMP HILL PA	17011	100 LOVEJOY WH #12Q	BOSTON	2114
303063286	RELATED LOVEJOY RESIDENTIAL	RELATED LOVEJOY RESIDENTIAL	100 LOVEJOY WHARF #14-A	BOSTON MA	2114	100 LOVEJOY WH #14A	BOSTON	2114
303063288	RELATED LOVEJOY RESIDENTIAL	RELATED LOVEJOY RESIDENTIAL	181 E 90TH ST #18A	NEW YORK NY	10128	100 LOVEJOY WH #14B	BOSTON	2114
303063298	RELATED LOVEJOY RESIDENTIAL	RELATED LOVEJOY RESIDENTIAL	1 BETTY ANN DR	EDISON NJ	8820	100 LOVEJOY WH #PH1B	BOSTON	2114
303063318	RELATED LOVEJOY RESIDENTIAL	RELATED LOVEJOY RESIDENTIAL	7575 PELICAN BAY BLVD #304	NAPLES FL	34108	100 LOVEJOY WH #PH3B	BOSTON	2114
303063320	GORMAN MICHAEL T	GORMAN MICHAEL T	5 TRUESDALE LAKE DRIVE	SOUTH SALEM NY	10590	100 LOVEJOY WH #PH3C	BOSTON	2114
303430000	MASSACHUSETTS DEPARTMENT OF	MASSACHUSETTS DEPARTMENT OF	KEELAND ST	BOSTON MA	2111	KNEELAND ST	BOSTON	2111

AFFIDAVIT OF SERVICE

Under the Massachusetts Wetlands Protection Act and the

City of Boston Wetlands Protection Ordinance and Regulations

I, Matt Devlin, hereby certify under the pains and penalties of perjury that on January 29, 2020 I gave notification to abutters in compliance with the second paragraph of Massachusetts General Laws Chapter 131, Section 40 and 310 CMR 10.05 (4) (a) and the City of Boston Wetlands Protection Ordinance in connection with the following matter:

A Request for Determination of Applicability filed under the Massachusetts Wetlands Protection Act and the City of Boston Wetlands Protection Ordinance and Regulations by AECOM, on behalf of the Applicant, Eversource Energy on January 29, 2020 for the replacement of two 115 kilovolt (kV) underground electrical transmission lines as well as the installation of pipe tie-in (transition) pits and manholes and temporary freeze pits within existing paved roadways in an Eversource right-of-way along North Washington Street beginning in Charlestown extending over the North Washington Street Bridge to Causeway Street in the City of Boston.

The form of notification, and a list of the abutters to whom it was given and their addresses, are attached to this Affidavit of Service.

Matthew Derti

Matt Devlin Senior Wetland Scientist January 29, 2020 Date





City of Boston Mayor Martin J. Walsh

NOTIFICATION TO ABUTTERS BOSTON CONSERVATION COMMISSION

In accordance with the Massachusetts Wetlands Protection Act, Massachusetts General Laws Chapter 131, Section 40, and the Boston Wetlands Ordinance, you are hereby notified as an abutter to a project filed with the Boston Conservation Commission.

A. Eversource Energy has filed a Request for Determination of Applicability with the Boston Conservation Commission seeking permission to alter an Area Subject to Protection under the Wetlands Protection Act (General Laws Chapter 131, section 40) and Boston Wetlands Ordinance.

B. The address of the lot where the activity is proposed is North Washington Street.



INTE

C. The project involves the replacement of two 115 kilovolt (kV) underground electrical transmission lines as well as the installation of pipe tie-in (transition) pits and manholes and temporary freeze pits within existing paved roadways in an Eversource right-of-way along North Washington Street beginning in Charlestown extending over the North Washington Street Bridge to Causeway Street in the City of Boston.

D. Copies of the Notice of Intent may be obtained by contacting the Boston Conservation Commission at CC@boston.gov.

E. Copies of the Notice of Intent may be obtained from Matthew Devlin of AECOM at (978) 905-2355 or matt.devlin@aecom.com 9am to 4pm, Monday-Friday.

F. Inaccordance with the Commonwealth of Massachusetts Executive Order Suspending Certain Provisions of the Open Meeting Law, the public hearing will take place virtually at_ https://zoom.us/j/6864582044. If you are unable to access the internet, you can call 1-929-205-6099, enter Meeting ID 686 458 2044 # and use # as your participant ID.

G. Information regarding the date and time of the public hearing may be obtained from the Boston Conservation Commission by emailing <u>CC@boston.gov</u> or calling (617) 635-3850 between the hours of 9 AM to 5 PM, Monday through Friday.

NOTE: Notice of the public hearing, including its date, time, and place, will be published at least five (5) days in advance in the Boston Herald.

NOTE: Notice of the public hearing, including its date, tine, and place, will be posted on www.boston.gov/public-notices and in Boston City Hall not less than forty-eight (48) hours in advance.

NOTE: If you would like to provide comments, you may attend the public hearing or send written comments to CC@boston.gov or Boston City Hall, Environment Department, Room 709, 1 City Hall. Square, Boston, MA 02201 ON

NOTE: You also may contact the Boston Conservation Commission or the Department of TRANSLATION Environmental Protection Northeast Regional Office for more information about this application or the Wetlands Protection Act. To contact DEP, call: the Northeast Region: (978) 694-3200, www.001-translatio CERTIFICAT

1 CITY HALL SQUARE BOSTON, MA 02201-2021 | ROOM 709 | 617-635-3850 | ENVIRONMENT@BOSTON.GOV

CITY of BOSTON





City of Boston Mayor Martin J. Walsh

IEMBERSHII

NOTIFICACIÓN PARA PROPIETARIOS Y/O VECINOS COLINDANTES COMISIÓN DE CONSERVACIÓN DE BOSTON

De conformidad con la Ley de protección de los humedales de Massachusetts, el Capítulo 131, Sección 40 de las Leyes Generales de Massachusetts y la Ordenanza sobre los humedales de Boston, por la presente queda usted notificado como propietario o vecino colindante de un proyecto presentado ante la Comisión de Conservación de Boston.

A. Eversource ha presentado una solicitud a la Comisión de Conservación de Boston pidiendo permiso para modificar una zona sujeta a protección en virtud de la Ley de protección de los humedales (Leyes generales, capítulo 131, sección 40) y la Ordenanza sobre los humedales de Boston.

B. La dirección del lote donde se propone la actividad es North Washington Street.

C. El proyecto consiste en la sustitución de dos líneas de transmisión eléctrica subterránea de 115 kilovoltales(kV), así como la instalación de pozos y alcantarillas de tuberías (transición) y pozos de congelación temporales dentro de las carreteras pavimentadas existentes en un camino de Eversource a lo largo de North Washington Street comenzando en Charlestown extendiéndose sobre el puente de North Washington Street hasta Causeway Street en la ciudad de Boston.

D. Se pueden obtener copias del Aviso de Intención comunicándose con la Comisión de Conservación de Boston en <u>CC@boston.gov</u>.

E. Las copias de la notificación de intención pueden obtenerse en Matthew Devlin de AECOM al (978) 905-2355 o matt.devlin@aecom.com entre el horario de 9am a 4pm, de lunes a viernes.

F. De acuerdo con el Decreto Ejecutivo de le Mancomunidad de Massachusetts que suspende ciertas disposiciones de la Ley de reuniones abiertas, la audiencia pública se llevará a cabo virtualmente en <u>https://zoom.us/j/6864582044</u>. Si no puede acceder a Internet, puede llamar al 1-929-205-6099, ingresar ID de reunión 686 458 2044 # y usar # como su ID de participante.

G. La información relativa a la fecha y hora de la audiencia pública puede solicitarse a la **Comisión de Conservación de Boston** por correo electrónico a <u>CC@boston.gov</u> o llamando al (617) 635-4416 entre las 9 AM y las 5 PM, de lunes a viernes.

NOTA: La notificación de la audiencia pública, incluida su fecha, hora y lugar, se publicará en el **Boston Herald** con al menos cinco (5) días de antelación.

NOTA: La notificación de la audiencia pública, incluida su fecha, hora y lugar, se publicará en <u>www.boston.gov/public-notices</u> y en el Ayuntamiento de Boston con no menos de cuarenta y ocho (48) horas de antelación. Si desea formular comentarios, puede asistir a la audiencia pública o enviarlos por escrito a <u>CC@boston.gov</u> o al Ayuntamiento de Boston, Departamento de Medio Ambiente, Sala 709, 1 City Hall Square, Boston, MA 02201.

NOTA: También puede comunicarse con la Comisión de Conservación de Boston o con la Oficina Regional del Noreste del Departamento de Protección Ambiental para obtener más información sobre esta solicitud o la Ley de Protección de Humedales. Para comunicarse con el DEP, llame a la Región Noreste: (978) 694-3200.

NOTA: si tiene previsto asistir a la audiencia pública y necesita servicios de interpretación, sírvase informar al personal en <u>CC@boston.gov</u> antes de las 12 PM del día anterior a la audiencia.

CITY of BOSTON

1 CITY HALL SQUARE BOSTON, MA 02201-2021 | ROOM 709 | 617-635-3850 | ENVIRONMENT@BOSTON.GOV

Gregor Millar, professional translator, hereby certify that I have translated his document into Spanish from the original source document in English, and hat this translation is true to the best of my knowledge. For and in Aboration with 001 Translation Inc., February 5, 2021. Tel. (646) 503-1172 zanslation Reference # 21-0205-01







City of Boston Mayor Martin J. Walsh

AVVISO AI CONFINANTI COMMISSIONE CONSERVAZIONE BENI AMBIENTALI, COMUNE DI BOSTON



Ai sensi del "Massachusetts Wetlands Protection Act" (Legge sulla Protezione delle Zone Palustri), "Massachusetts General Laws" (Leggi Generali del Massachusetts) Capitolo 131, Sezione 40, e del "Boston Wetlands Ordinance" (Ordinanza Comunale sulle Paludi), l'utente viene informato in qualita' di confinante di un progetto depositato presso la "Boston Conservation Commission" (Commissione Conservazione Beni Ambientali del Comune di Boston).

A. **Eversource Energy** ha presentato una domanda alla Commissione Conservazione Beni Ambientali di Boston al fine di ottenere l'autorizzazione a modificare un'area soggetta a protezione ai sensi della legge sulla protezione delle zone palustri (leggi generali capitolo 131, sezione 40) e dell'Ordinanza Comunale sulle Paludi.

B. L'indirizzo del lotto in cui viene proposta l'attività è North Washington Street.

C. Il progetto prevede la sostituzione di due linee sotterranee di trasmissione elettrica da 115 kilovolt(kV), nonché l'installazione di pozzi e tombini di collegamento di tubi (transizione) e pozzi di congelamento temporaneo all'interno delle strade asfaltate esistenti in un diritto di passaggio Eversource lungo North Washington Street che inizia a Charlestown, estendendosi sul North Washington Street Bridge fino a Causeway Street nella città di Boston.

D. È possibile ottenere copie dell'Avviso d'intento contattando la Commissione Conservazione Beni Ambientali del Comune di Boston all'indirizzo <u>CC@boston.gov</u>.

E. Copie dell'avviso d' intento possono essere ottenute rivolgendosi a Matthew **Devlin di AECOM chiamando il** numero (978) 905-2355 <u>o inviando una mail a matt.devlin@aecom.com tra le</u> 9:00 e le 16:00, dal lunedì al venerdì

F. In conformitá con l'Ordine esecutivo del Commonwealth del Masschusetts che sospende alcune disposizioni della legge sulle riunioni aperte al pubblico, l'udienza pubblica si svolgerà virtualmente su <u>https://zoom.us/j/6864582044</u>. Qualora non si riuscisse ad accedere a Internet, si può chiamare il numero 1-929-205-6099, inserire come MeetingID 686 458 2044 # e utilizzare # come ID partecipante.

G. Le informazioni relative alla data e all'ora dell'udienza pubblica possono essere ottenute dalla "**Boston** Conservation Commission" (Commissione Conservazione Beni Ambientali di Boston) inviando un' e-mail a <u>CC@boston.gov</u> o chiamando il numero (617) 635-4416 dalle 9:00 alle 17: 00, dal lunedì al venerdì.

NOTA: l'avviso di udienza pubblica, comprensivo di data, ora e luogo, sarà pubblicato con almeno cinque (5) giorni di anticipo sul giornale "Boston Herald".

NOTA: l'avviso di udienza pubblica, comprensivo di data, ora e luogo, sarà pubblicato sul sito www.boston.gov/public-notices e presso il Municipio di Boston con almeno quarantotto (48) ore di anticipo. Se si desidera esprimere dei commenti, e' possibile partecipare all'udienza pubblica o inviare commenti scritti a CC@boston.gov o al Municipio di Boston, Dipartimento Ambiente: Boston City Hall, Environment Department Room 709, 1 City Hall Square, Boston, MA 02201

NOTA: è inoltre possibile contattare la Commissione Conservazione Beni Ambientali di Boston o l'ufficio regionale del Nordest del Dipartimento Protezione Ambiente (DEP) per ulteriori informazioni su questa applicazione o sulla legge sulla protezione delle Zone palustri. Per contattare il DEP, chiamare: the Northeast Region al numero (978) 694-3200.

NOTA: per chi intende partecipare all'udienza pubblica e ha bisogno di un interprete, si prega di informare il personale competente all'indirizzo <u>CC@boston.gov</u> entro le 12:00 del giorno precedente all'udienza.

ERTIFICA

CITY of BOSTON

1 CITY HALL SQUARE BOSTON, MA 02201-2021 | ROOM 709 | 617-635-3850 | ENVIRONMENT@BOSTON.GOV

and Rovinetti Brazzi, professional translator, hereby certify that I have dued this document into Italian from the original source document in friend that this translation is true to the best of my knowledge. ad yn collaboration with 001 Translation Inc., February 5, 2021. Tel. 905-1172 Translation Reference # 21-0205-01



BABEL NOTICE

English:

IMPORTANT! This document or application contains <u>important information</u> about your rights, responsibilities and/or benefits. It is crucial that you understand the information in this document and/or application, and we will provide the information in your preferred language at no cost to you. If you need them, please contact us at <u>cc@boston.gov</u> or 617-635-3850. Spanish:

¡IMPORTANTE! Este documento o solicitud contiene <u>información importante</u> sobre sus derechos, responsabilidades y/o beneficios. Es fundamental que usted entienda la información contenida en este documento y/o solicitud, y le proporcionaremos la información en su idioma preferido sin costo alguno para usted. Si los necesita, póngase en contacto con nosotros en el correo electrónico <u>cc@boston.gov</u> o llamando al 617-635-3850.

Haitian Creole:

AVI ENPÒTAN! Dokiman oubyen aplikasyon sa genyen <u>enfòmasyon ki enpòtan</u> konsènan dwa, responsablite, ak/oswa benefis ou yo. Li enpòtan ke ou konprann enfòmasyon ki nan dokiman ak/oubyen aplikasyon sa, e n ap bay enfòmasyon an nan lang ou prefere a, san ou pa peye anyen. Si w bezwen yo, tanpri kontakte nou nan <u>cc@boston.gov</u> oswa 617-635-3850.

Traditional Chinese:

非常重要!這份文件或是申請表格包含關於您的權利,責任,和/或福利的重要信息。請您務必完全理解 這份文件或申請表格的全部信息,這對我們來說十分重要。我們會免費給您提供翻譯服務。如果您有需要 請聯糸我們的郵箱 <u>cc@boston.gov</u> 電話# 617-635-3850..

Vietnamese:

QUAN TRỌNG! Tài liệu hoặc đơn yêu cầu này chứa **thông tin quan trọng** về các quyền, trách nhiệm và/hoặc lợi ích của bạn. Việc bạn hiểu rõ thông tin trong tài liệu và/hoặc đơn yêu cầu này rất quan trọng, và chúng tôi sẽ cung cấp thông tin bằng ngôn ngữ bạn muốn mà không tính phí. Nếu quý vị cần những dịch vụ này, vui lòng liên lạc với chúng tôi theo địa chỉ <u>cc@boston.gov</u> hoặc số điện thoại 617-635-3850.

Simplified Chinese:

非常重要!这份文件或是申请表格包含关于您的权利,责任,和/或福利的重要信息。请您务必完全理解 这份文件或申请表格的全部信息,这对我们来说十分重要。我们会免费给您提供翻译服务。如果您有需要 请联糸我们的邮箱 <u>cc@boston.gov</u> 电话# 617-635-3850.

CITY of **BOSTON**

Cape Verdean Creole:

INPURTANTI! Es dukumentu ó aplikason ten <u>informason inpurtanti</u> sobri bu direitus, rasponsabilidadis i/ó benefísius. Ê krusial ki bu intendi informason na es dukumentu i/ó aplikason ó nu ta da informason na língua di bu preferênsia sen ninhun kustu pa bó. Si bu prisiza del, kontata-nu na <u>cc@boston.gov</u> ó 617-635-3850.

Arabic:

مهم! يحتوي هذا المستند أو التطبيق على معلومات مهمة حول حقوقك ومسؤولياتك أو فوائدك. من الأهمية أن تفهم المعلومات الواردة في هذا المستند أو التطبيق. سوف نقدم المعلومات بلغتك المفضلة دون أي تكلفة عليك. إذا كنت في حاجة إليها، يرجى الاتصال بنا على <u>cc@boston.gov</u> أو .<u>cc@boston.gov</u>

Russian:

ВАЖНО! В этом документе или заявлении содержится **важная информация** о ваших правах, обязанностях и/или льготах. Для нас очень важно, чтобы вы понимали приведенную в этом документе и/или заявлении информацию, и мы готовы бесплатно предоставить вам информацию на предпочитаемом вами языке. Если Вам они нужны, просьба связаться с нами по адресу электронной почты <u>cc@boston.gov</u>, либо по телефону 617-635-3850. Portuguese:

IMPORTANTE! Este documento ou aplicativo contém <u>Informações importantes</u> sobre os seus direitos, responsabilidades e/ou benefícios. É importante que você compreenda as informações contidas neste documento e/ou aplicativo, e nós iremos fornecer as informações em seu idioma de preferência sem nenhum custo para você. Se precisar deles, fale conosco: <u>cc@boston.gov</u> ou 617-635-3850.

French:

IMPORTANT ! Ce document ou cette demande contient des <u>informations importantes</u> concernant vos droits, responsabilités et/ou avantages. Il est essentiel que vous compreniez les informations contenues dans ce document et/ou cette demande, que nous pouvons vous communiquer gratuitement dans la langue de votre choix. Si vous en avez besoin, veuillez nous contacter à <u>cc@boston.gov</u> ou au 617-635-3850.



CITY of **BOSTON**